

New York State Energy Plan – 2030 Clean Energy Goals

40% Reduction in greenhouse gas emissions from 1990 levels

Reducing greenhouse gas (GHG) emissions from the energy sector—power generation, industry, buildings, and transportation—is critical to protecting the health and welfare of New Yorkers and reaching the longer term goal of decreasing total carbon emissions 80% by 2050.

50%
Electricity
will come from renewable
energy sources

Renewable resources, including solar, wind, hydropower, and biomass, will play a vital role in reducing electricity price volatility and curbing carbon emissions.

23% Decrease in energy consumption in buildings from 2012 levels

Energy efficiency results in lower energy bills and is the single most cost-effective tool in achieving clean energy objectives. 600 trillion British thermal units (TBtu) in energy efficiency gains equates to a 23% reduction from 2012 in energy consumption in buildings.



New York State will commit to building:

up to 2,400 megawatts of offshore wind power by 2030, which will generate enough power for up to 1.2 million homes.




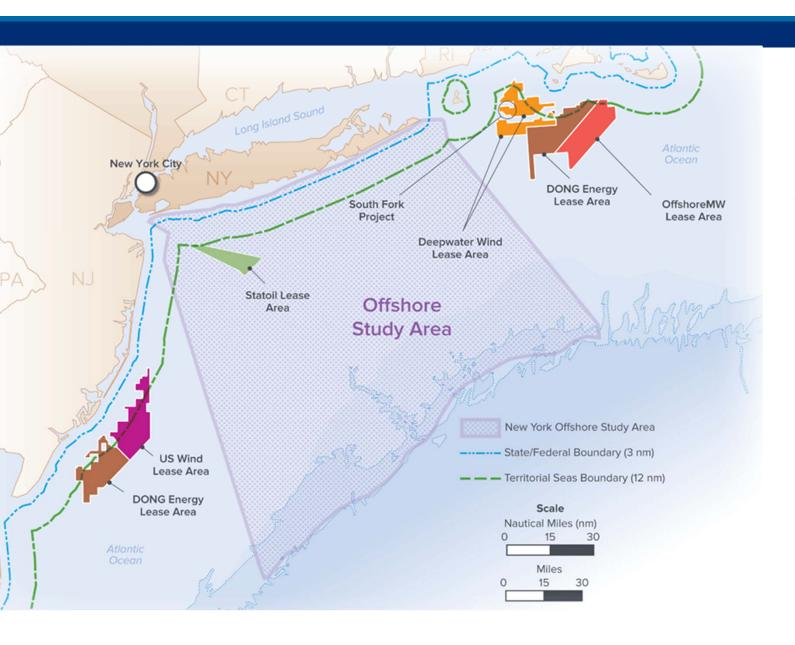
Offshore Wind Master Plan

A comprehensive State roadmap for advancing development of offshore wind in a cost effective and responsible manner

Key Elements

- Public engagement
- Environmental, social, regulatory, economic, and infrastructure related studies
- Site identification and guidelines for developers
- Analysis and support for cost effective electricity purchase

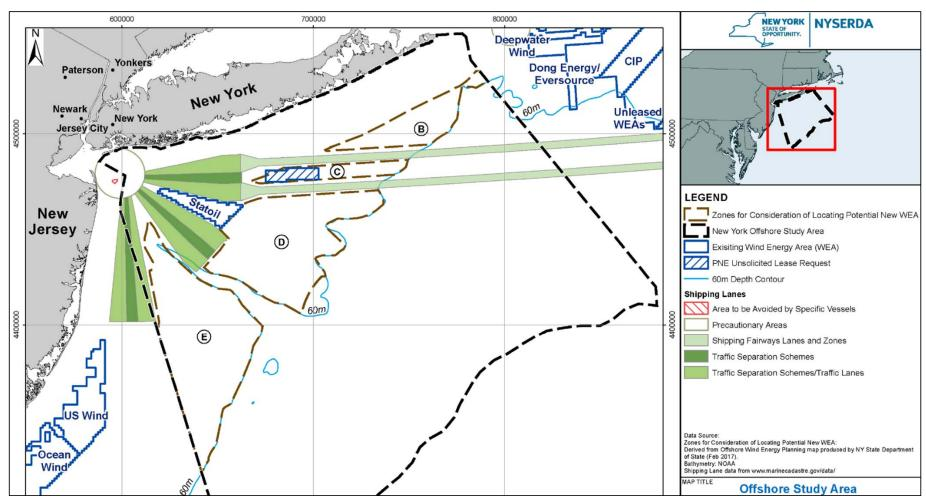




Master Plan Offshore Study Area



Initial Offshore Wind Zones for Consideration

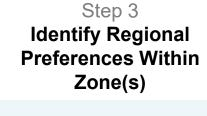


Area for Consideration Identification Process

Step 1 **Identify Zones**

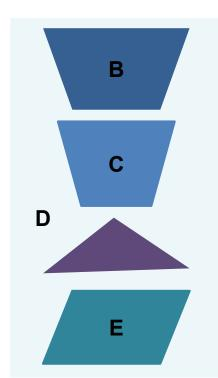
Step 2 **Order Zones by**

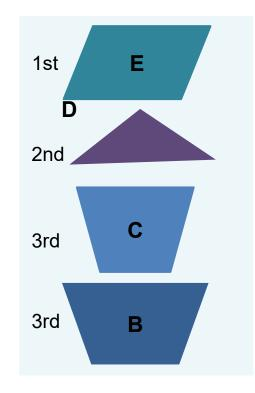
Preference

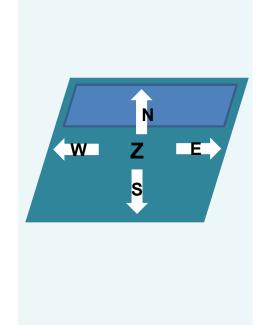


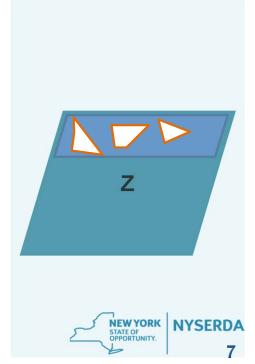
Step 4 **Locate Nominal Sites** within Regional

Preference









Public Engagement

- Commercial and Recreational Fishing
- Consumer Advocates
- Elected Officials
- Indigenous Nations
- Labor and Business
- Long Island and New York City Communities
- Non-Governmental Organizations
- Offshore Wind Energy Industry
- State and Federal Agencies
- Submarine Cables and Offshore Infrastructure Owners



Technical Studies and Siting Summaries

- Offshore Wind Master Plan will be supported by 20+ studies, informed by:
 - State, federal and academic data sets and models; published literature; stakeholder feedback; published GIS, etc.
- Draft studies provided to external reviewers, including:
 - Indigenous Nations
 - <u>Federal Agencies</u>: BOEM, USFWS, NOAA, USACE, USCG, USDOD, ACHP
 - <u>State Agencies</u>: NYSDOS, NYSDPS, NYSDEC, NYS Parks, NYSEDC, NYSDOL, NY/NJ Port Authority
 - NGOs: NWF, NRDC, TNC, WCS, CCE, Audubon, Uprose, Surf Rider
 - Other: Legal, 3rd party technical review, fishing groups/Captains, etc.
- Some study reviews were supported by webinars
- Reports are being edited based on comments now
- Studies that influence spatial representation distilled into Area for Consideration identification work
- Each study area is based on different types and granularity of data, and requires independent NEW YORK CONSIDERATION TO PROPERTY OF THE PROP

Master Plan Studies and Surveys

Environmental

- Marine Wildlife Survey
- Sea Floor and Benthic Survey (Mapping and Environmental Assessment)
- · Birds and Bats
- Environmental Sensitivity and Permitting Risk Analysis
- · Fish and Fisheries
- Marine Mammals and Sea Turtles
- Metocean (Wind, Waves, and Current)
 Characterization
- Sand and Gravel Resources

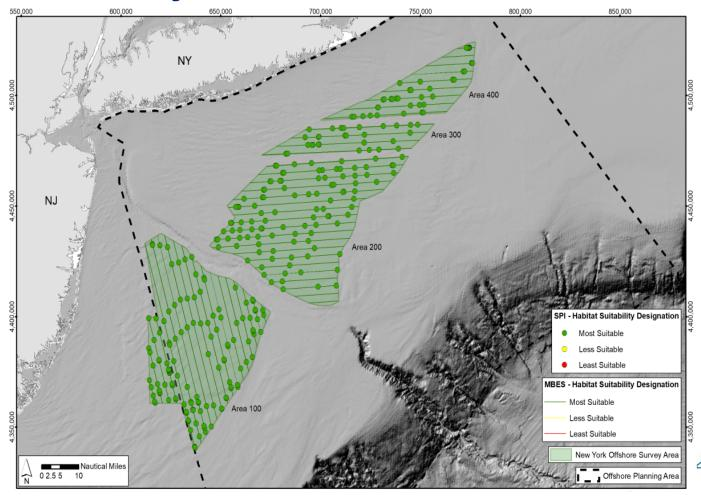
Social and Regulatory

- Aviation and Radar
- Grid Interconnection
- Health and Safety
- Shipping and Navigation
- Marine Archeology and Cultural Resources
- Onshore Permitting Constraints
- Recreational Uses
- · Visual Simulation

Economic and Infrastructure

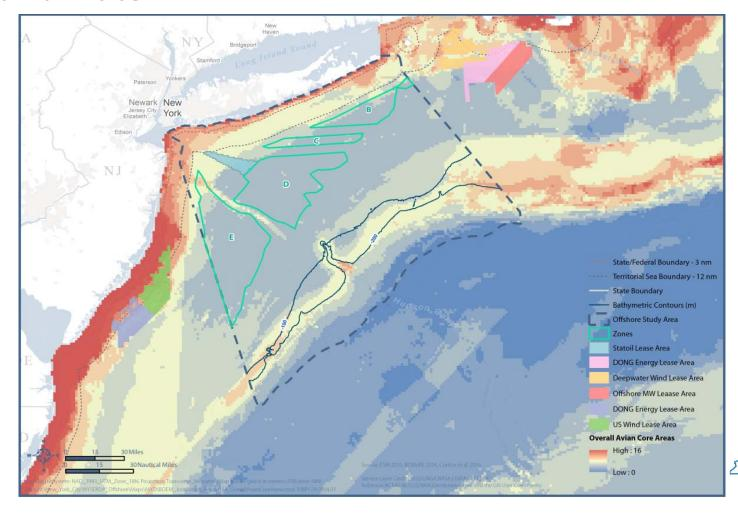
- Economic Development, related to:
 - Jobs and Workforce Skills
 - Manufacturing Assets
 - · Port Infrastructure
- Pipelines, Cable, and Third Party Infrastructure
- Ports and Supply Chain
- Vessels
- Project Cost Projections

Geological and Physical Environment



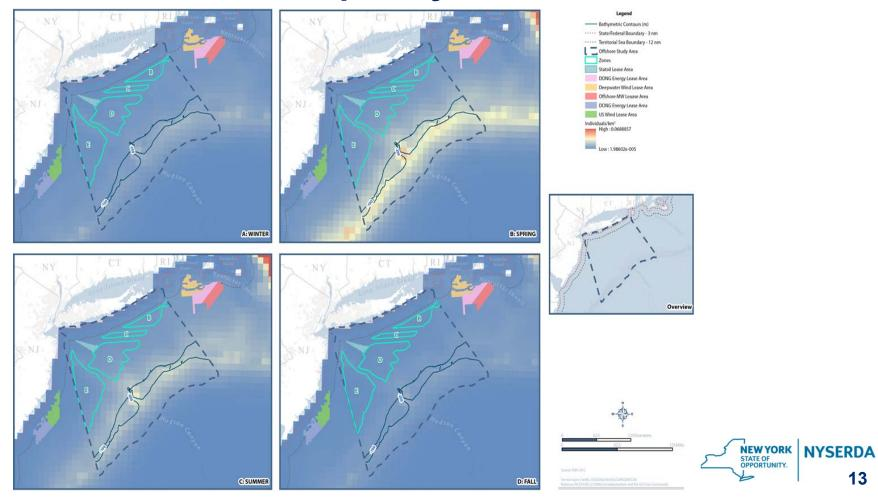
NEW YORK STATE OF OPPORTUNITY. NYSERDA 11

Birds and Bats

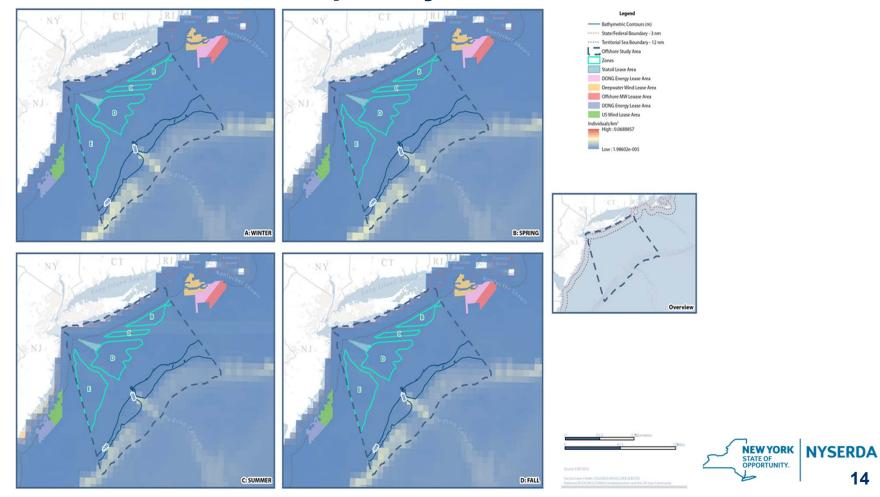




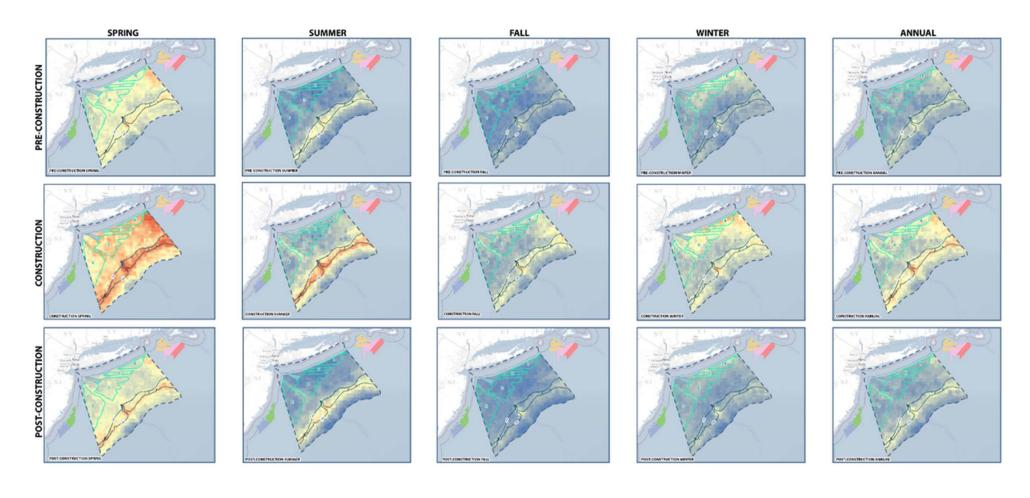
Marine Mammals – Low-Frequency Cetaceans



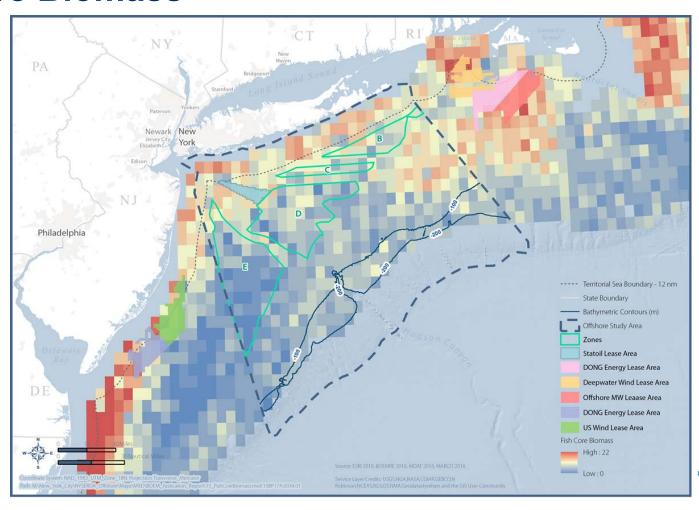
Marine Mammals – Mid-Frequency Cetaceans



Environmental Sensitivity

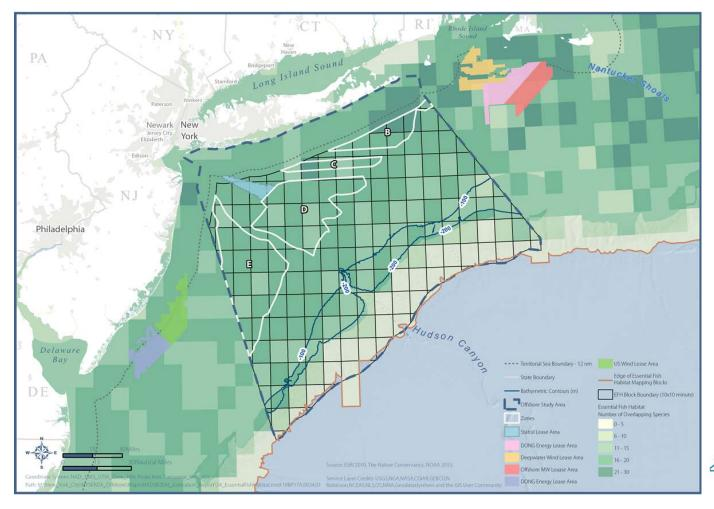


Fish Core Biomass



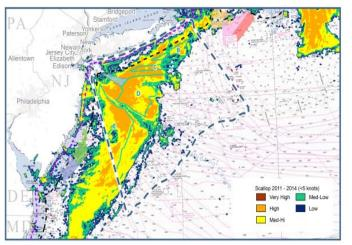


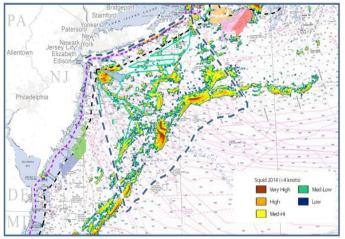
Essential Fish Habitat

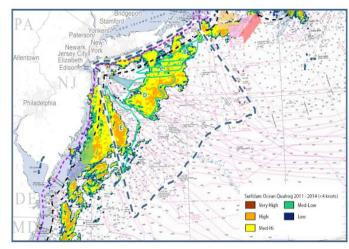




Commercial Fishing – VMS Data



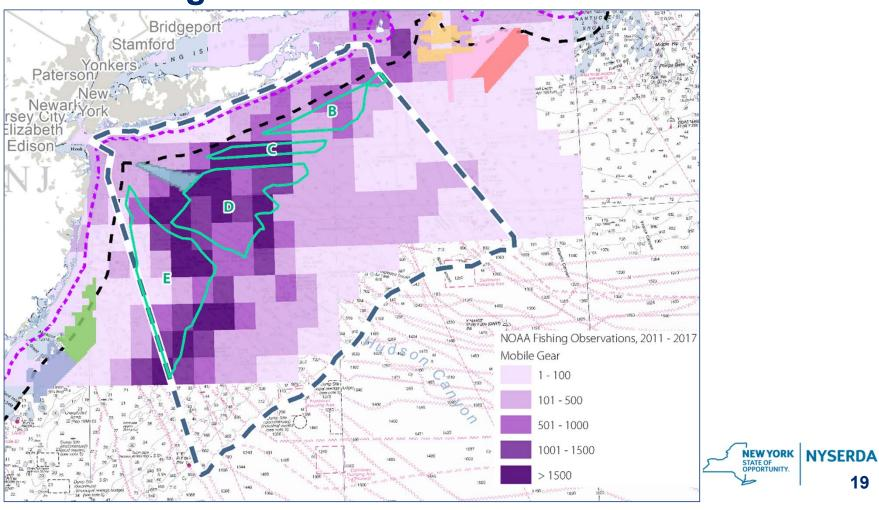






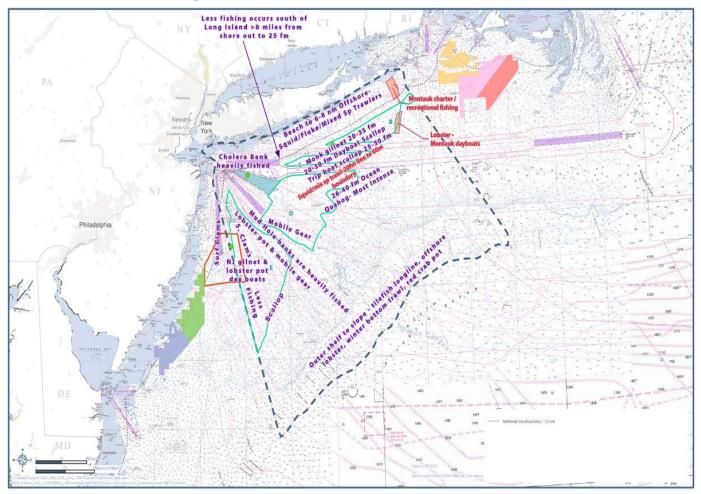


Commercial Fishing – Observer Data



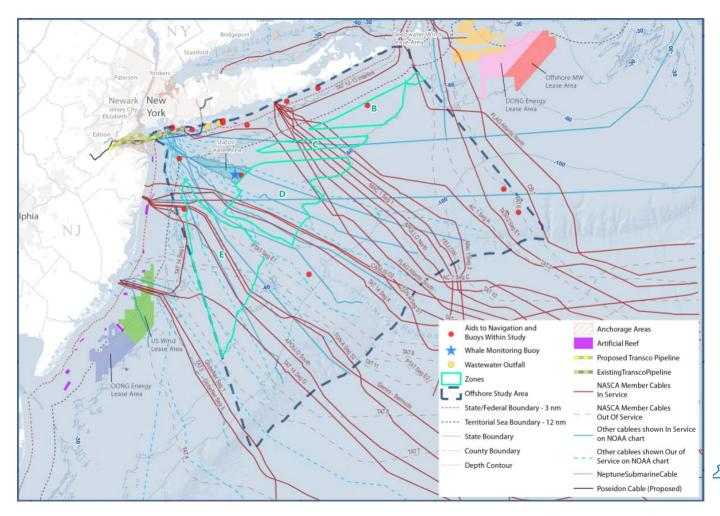
19

Commercial Fishing – Interview Data





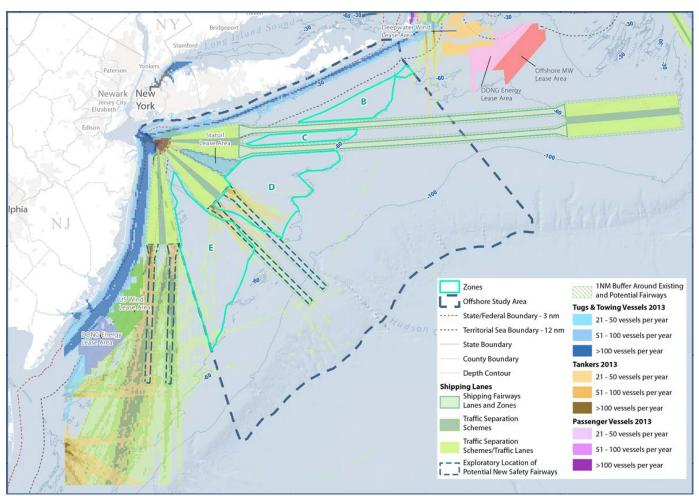
Cables, Pipelines & Infrastructure





NEW YORK STATE OF OPPORTUNITY. NYSERDA 21

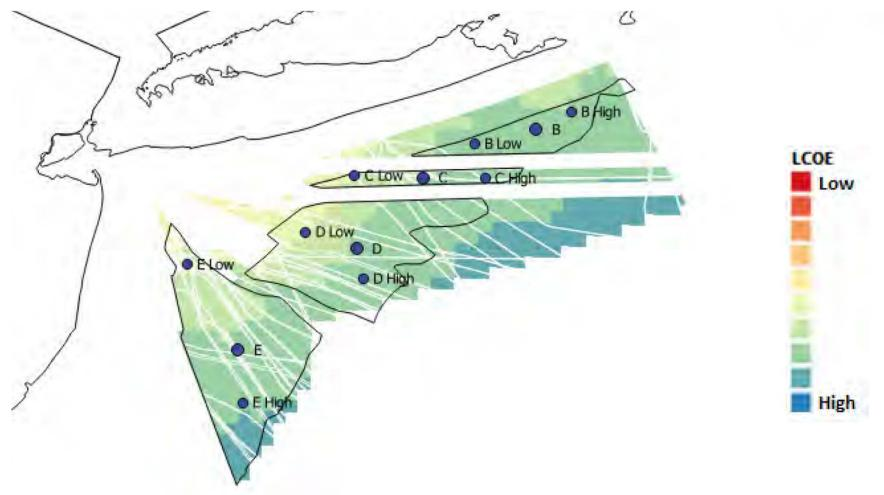
Shipping and Navigation



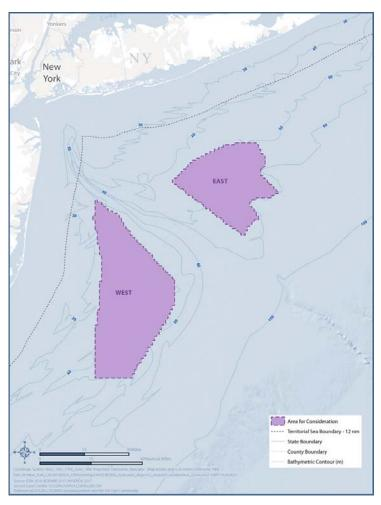


22

Relative Cost



Area for Consideration



New York State identified an Area for Consideration and requests that BOEM identify and lease at least four new Wind Energy Areas (WEAs) within the area, each capable of supporting at least 800 MW of offshore wind.

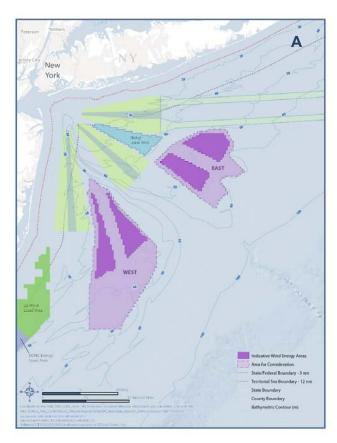
Balance of factors, including, but not limited to:

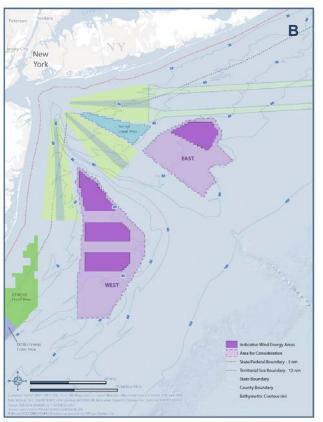
- Commercial Fishing
- Cost
- Cables and Pipelines
- · Environment and Wildlife
- Grid Interconnection
- Visibility



Indicative Areas

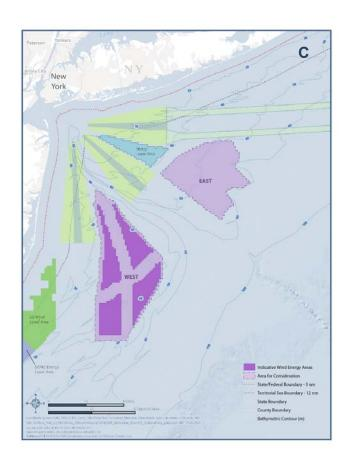
Space is illustrated with the requested new WEAs and how they could be located within the Area for Consideration. The WEAs depicted may be shifted, reshaped or both.

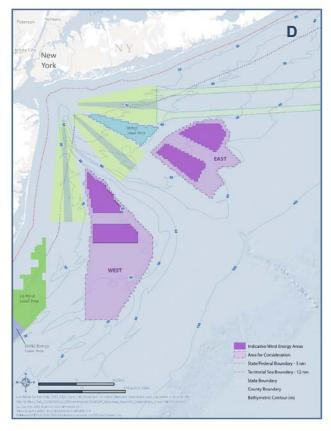






Indicative Areas







Next Steps and Public Input Opportunities

