# The Environmental Public Health Tracking (EPHT) in New York State

Edward Fitzgerald, Nancy Kim, Syni-an Hwang, Thomas Talbot, Shao Lin, Erin Bell, Faith Schottenfeld, Wayne Richter, Randi Walker, and Neil Muscatiello

### What is EPHT?

- Integration of Surveillance of Health Outcomes with Surveillance of Environmental Hazards and Exposures
- Opportunity to Link Environmental and Health
   Data at Local, State, and National Level
- Facilitate Identification of Problems and Effective Solutions to Reduce the Burden of Environmentally-Related Diseases

### What is Environmental Public Health Tracking?

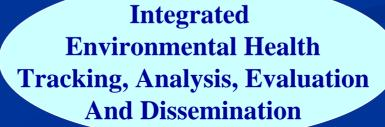


# State and National Data Collection Systems

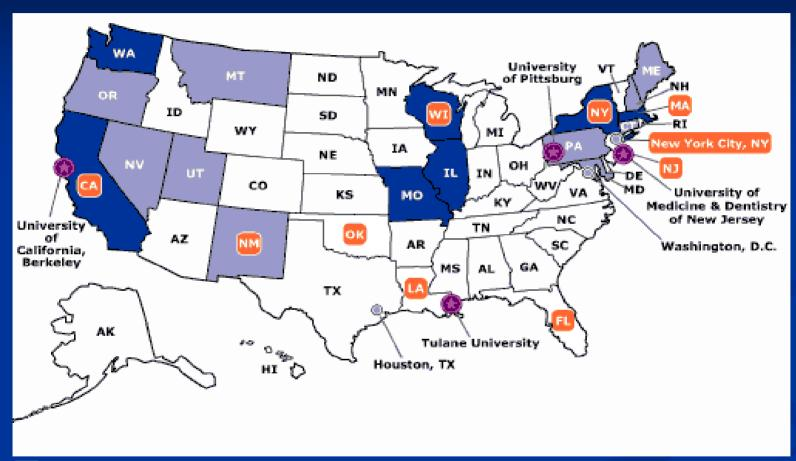
- •Environmental Hazards Tracking
- •Environmental Exposure Tracking
- •Health Effects Tracking

#### **Public Health Actions**

- Track health effects, exposures, hazards and target interventions
- Monitor change in health outcomes before and after interventions
- Raise awareness of environmental health issues
- •Guide research initiatives

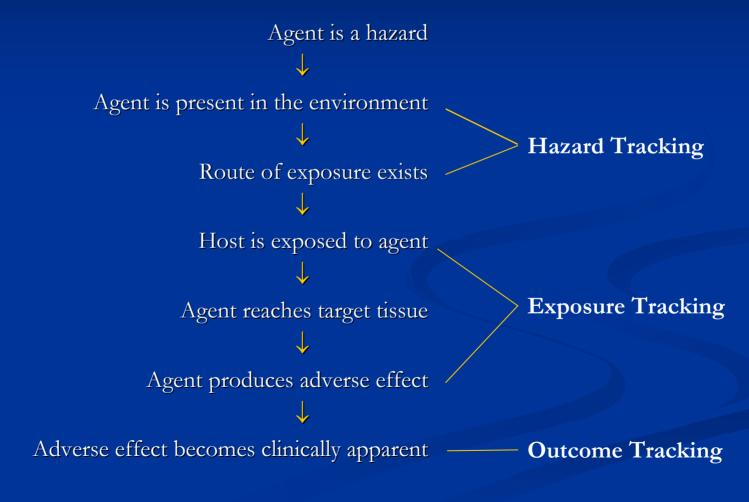


### **CDC-Funded EPHT Projects**



- Planning & Capacity Building Activities
- Infrastructure Enhancement & Data Linkage Demonstration Projects (with a planning & capacity building component)
- 💆 Academic Partners for Excellence
  - Data Linkage Demonstration Projects

### Three Types of Public Health Tracking for Environmental Health Threats



# NYS EPHT Program

- Evaluated Existing Environmental Hazard, Exposure, and Health Data Sets
- Developed Pilot Surveillance System, Incorporating Several Data Sets
- Currently Conducting Demonstration Projects, Linking Data Sets
  - Air Quality, Respiratory and Cardiovascular Disease

## EPHT Surveillance System — Health Data

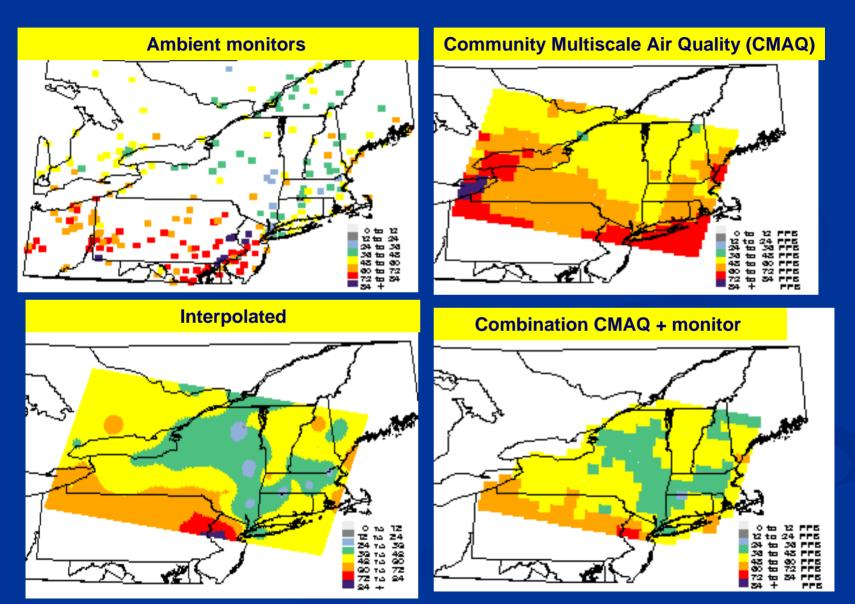
- Hospitalization Discharges (SPARCS)
  - Asthma
  - Cardiovascular Disease (Myocardial Infarction, Stroke, etc)
- Mortality (Death Certificates)
  - Cardiovascular Disease
- Birth Outcomes
  - Birth Weight & Pre-term Birth (Birth Certificates)
  - Birth Defects (Congenital Malformations Registry)
- Geographic Scale
  - ZIP Code
  - Residential Address

### EPHT Surveillance System – Environmental Hazard Data

- Air Quality
  - Primarily PM<sub>2.5</sub> and Ozone
  - Sources
    - NYSDEC Ambient Air Quality Monitoring Network
    - Interpolated Data from EPA
    - Modeled Data from EPA
      - Community Multi-scale Air Quality (CMAQ)
      - CMAQ Combined with Monitoring
  - Geographic Scale
    - Distance to Nearest Monitor
    - Grid Cells (4 km to 36 km)
    - Zip Code

### Four Air Characterization Methods

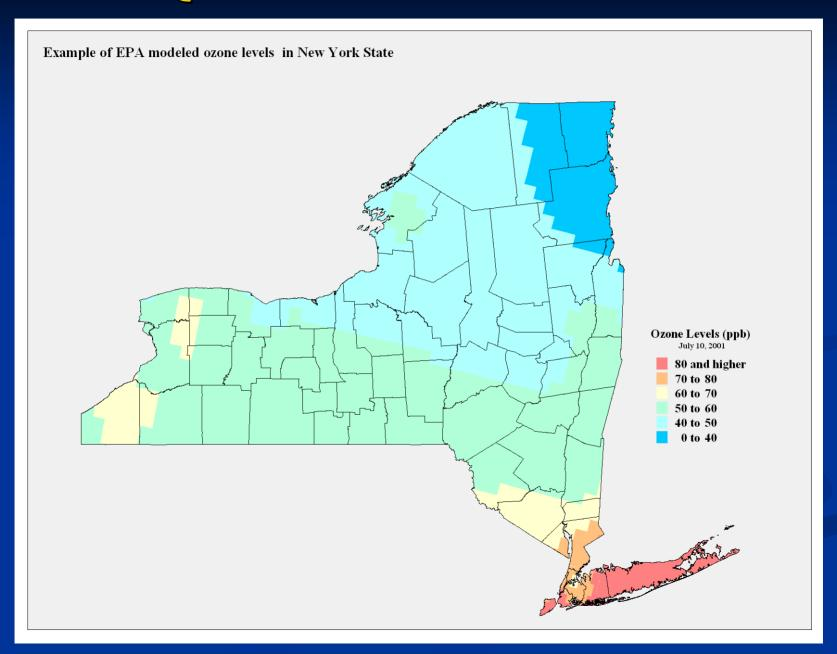
Ozone, June 11, 2001



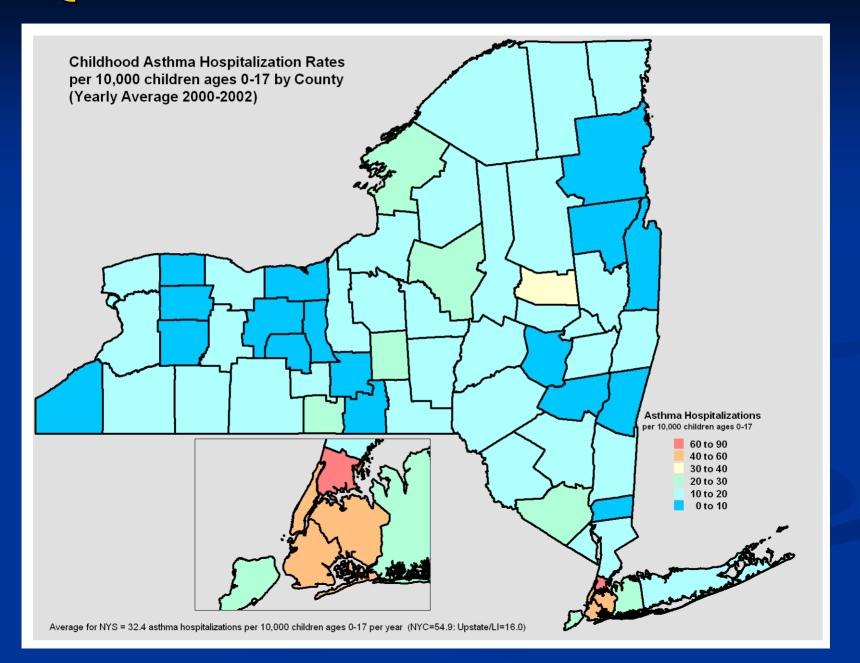
# Potential Uses of the EPHT Surveillance System

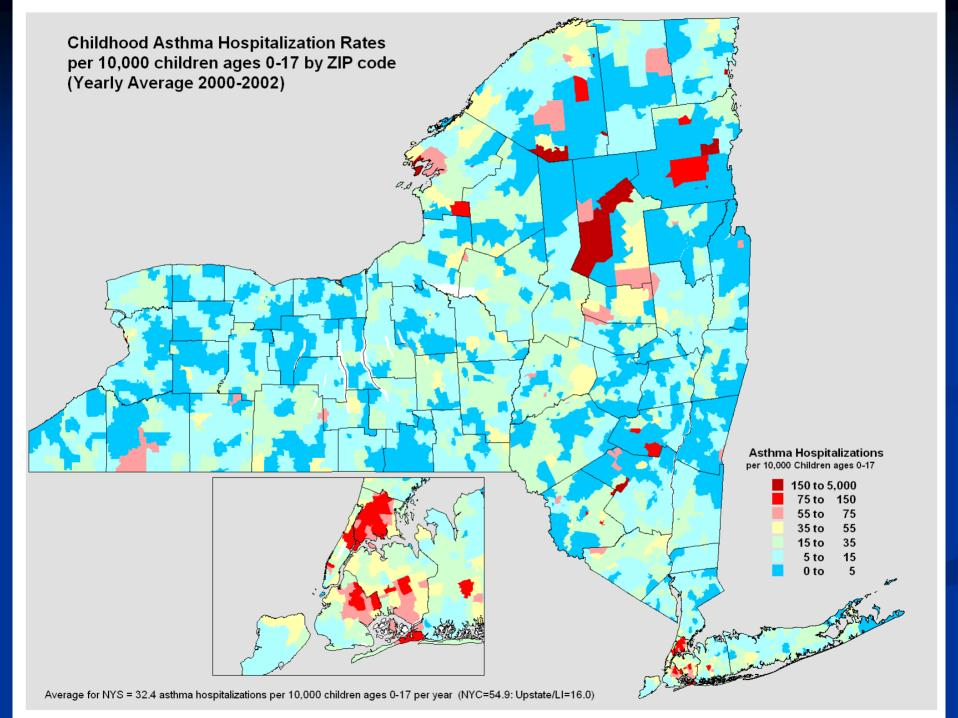
- Respond to Queries about Environmental Hazards & Health Outcomes
- 2. Identify Patterns and Trends
- 3. Track Health Outcomes Before and After Interventions
- 4. Identify Data Quality Problems
- 5. Provide Measures of Association
- 6. Generate Hypotheses
- 7. Facilitate Research

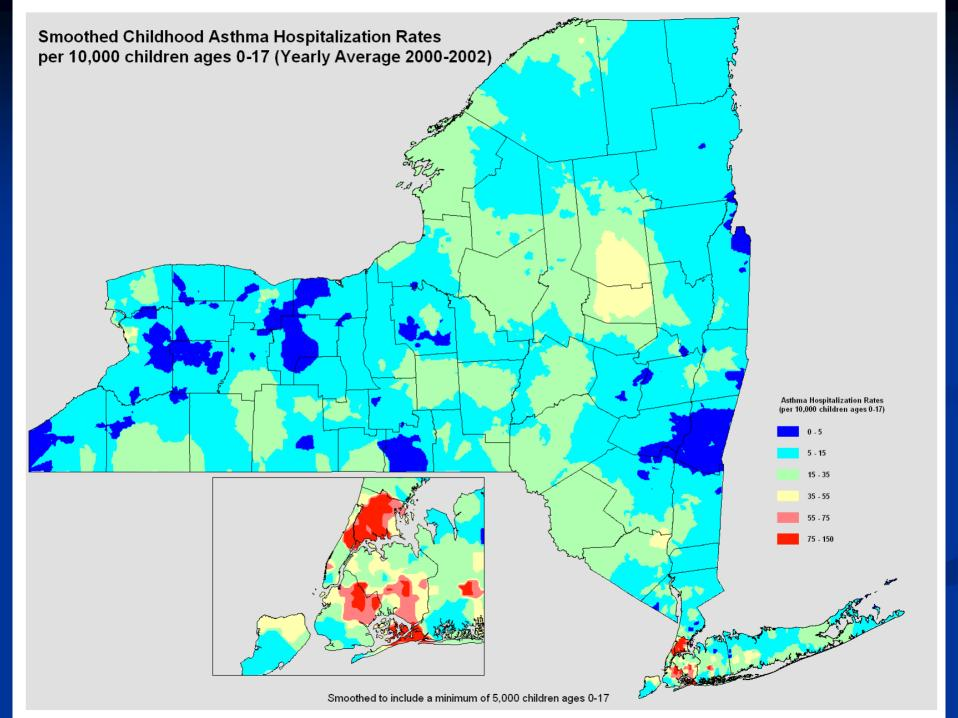
## Questions about Hazards



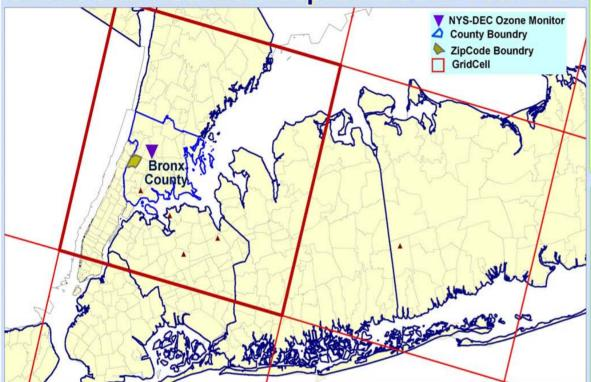
### Questions about Health Outcomes

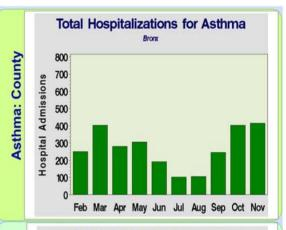


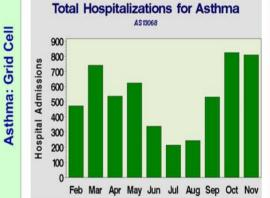


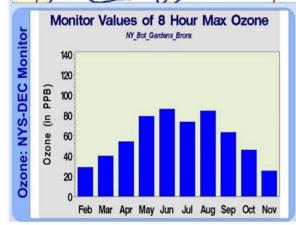


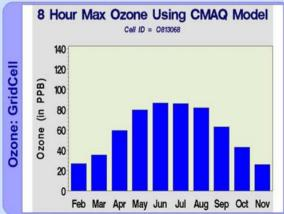
#### Ozone and Asthma Hospitalization: Year 2001

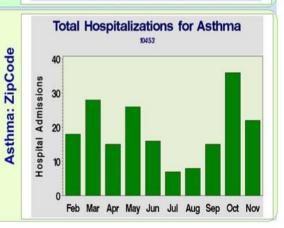




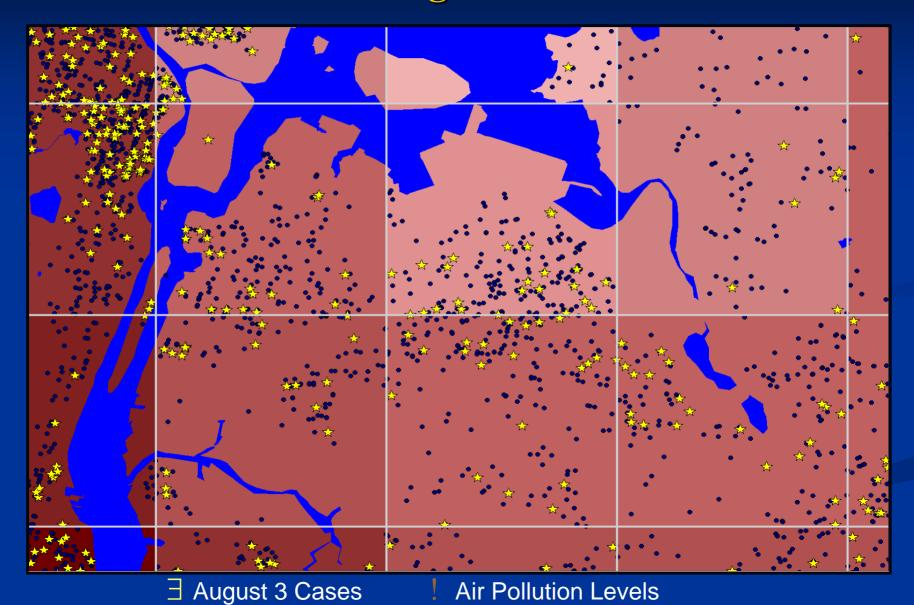




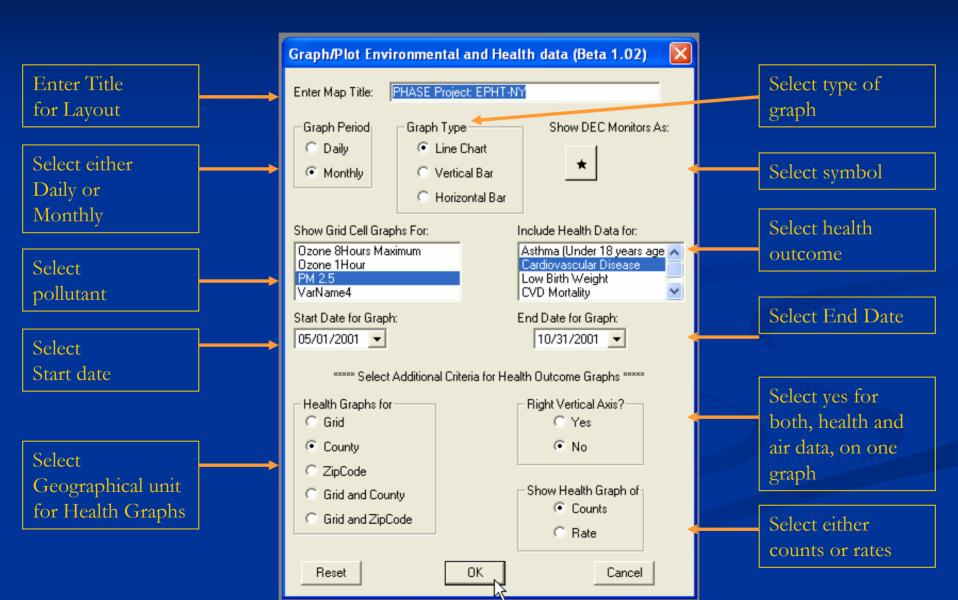




# Linking Health Data to Environmental Hazard Data August 3



### Functions of the EPHT Surveillance System



# EPHT Demonstration Project: Air Quality Data with Respiratory and Cardiovascular Data

- Hospitalization Data (Asthma and Myocardial Infarction) and Mortality Data (Myocardial Infarction)
  - Geocode Residential Addresses
- Link with Air Quality Data
  - PM<sub>2.5</sub> and Ozone
  - Monitored, Interpolated, Modeled
  - Several Levels of Geographic Resolution
- Data Visualization and Analysis
  - Track and Describe Asthma and Myocardial Infarction Rates and Air Pollutant Levels Separately and Jointly in Time and Space
  - Test for Association Using Case-Crossover Methods

# Advantages of Pilot Surveillance System

- "One Stop Shopping"
  - Easier Access to Existing Data
- Compatible with National Surveillance System
  - Ultimate CDC Goal
- Facilitate Understanding of Association Between Environmental Hazards and Exposure and Disease

### Surveillance Alone Cannot Prove Causality

- Limited to Routinely Available Data
- Data Quality Issues
  - Accuracy and Completeness
- Lack of Data on Confounding Variables
  - Smoking and Occupation
- Lack of Individual Level Exposures
  - Ecologic (Community Level) Only
- Lack of Information Regarding Residential Mobility
  - Only Current Residence

### Future of EPHT

- Development of National Network
- Improved Environmental Health Infrastructure
  - Increased Staffing, Networking, Contacts
  - Sharing of Ideas, Methods, Data
  - Focused State and Local Tracking Projects