

## **Learning from the Experts** Webinar Series

# **Environmental Data Management and Offshore Wind**



Mary Ford
Deputy Director
MARACOOS



Karl Vilacoba
Project Manager
Mid-Atlantic Ocean Data Portal

# **Meeting Procedures**

Webinar recordings and presentations will be available at: www.nyserda.ny.gov/osw-webinar-series

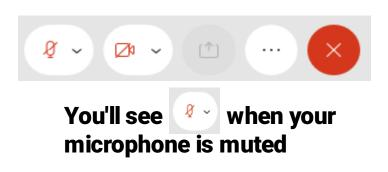
### Participation for Members of the Public:

> Members of the public will be muted upon entry.

> Questions and comments may be submitted in writing through the Q&A feature at any time during the event.



> If technical problems arise, please contact Sal.Graven@nyserda.ny.gov





# Learning from the Experts

This webinar series is hosted by NYSERDA's offshore wind team and features experts in offshore wind technologies, development practices, and related research.

#### DISCLAIMER:

The views and opinions expressed in this presentation are those of the presenter and do not represent the views or opinions of NYSERDA or New York State.









# OceansMap: A Data Ecosystem for Supporting Collaboration and Decision Making

Mary Ford, MARACOOS Sheri Shwartz, RPS

# **US Integrated Ocean Observing System**

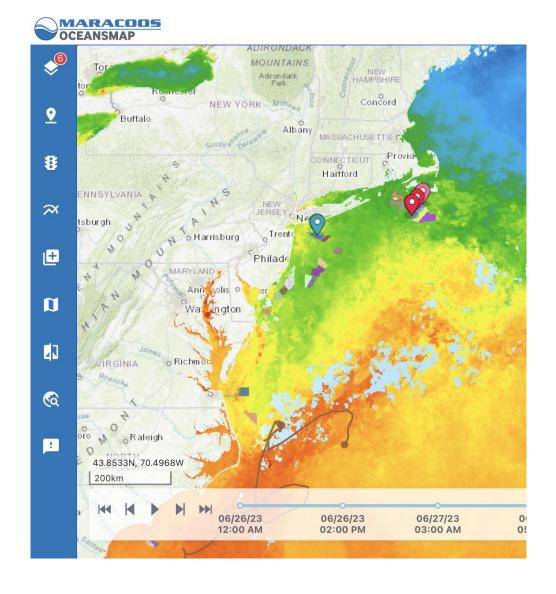


- 11 Regional Associations
- 17 Federal Partners
- Regional & National Platforms
- New Blue Economy



# Powering regional understanding and prediction of ocean & coastal dynamics







# Data with Purpose



Maritime Safety



**Coastal Hazards** 



Energy



Water Quality



Fisheries & Natural Resources

# Certified National Network






All 11 regional associations are certified by the federal government for meeting rigorous governance and data management standards.

#### Why it matters?

- IOOS provides <u>national consistency</u> while unique and diverse regional needs
- IOOS provides <u>ready access</u> and preserves data with <u>transparency and</u> documentation
- Certification enhances efficient <u>interagency coordination</u> at the regional and national level





#### OCEANSMAP

- A Data Ecosystem for Supporting Collaboration and Decision Making
- Collaboration
- Common Operational Picture
- Oil Spill Planning & Response
- Search and Rescue
- Offshore Operations
- Mission Planning
- Protected Species Observation
- Navigation
- PFAS
- Flood Hazard Mitigation & Response
- Observation system management
- Public/Private/Hybrid

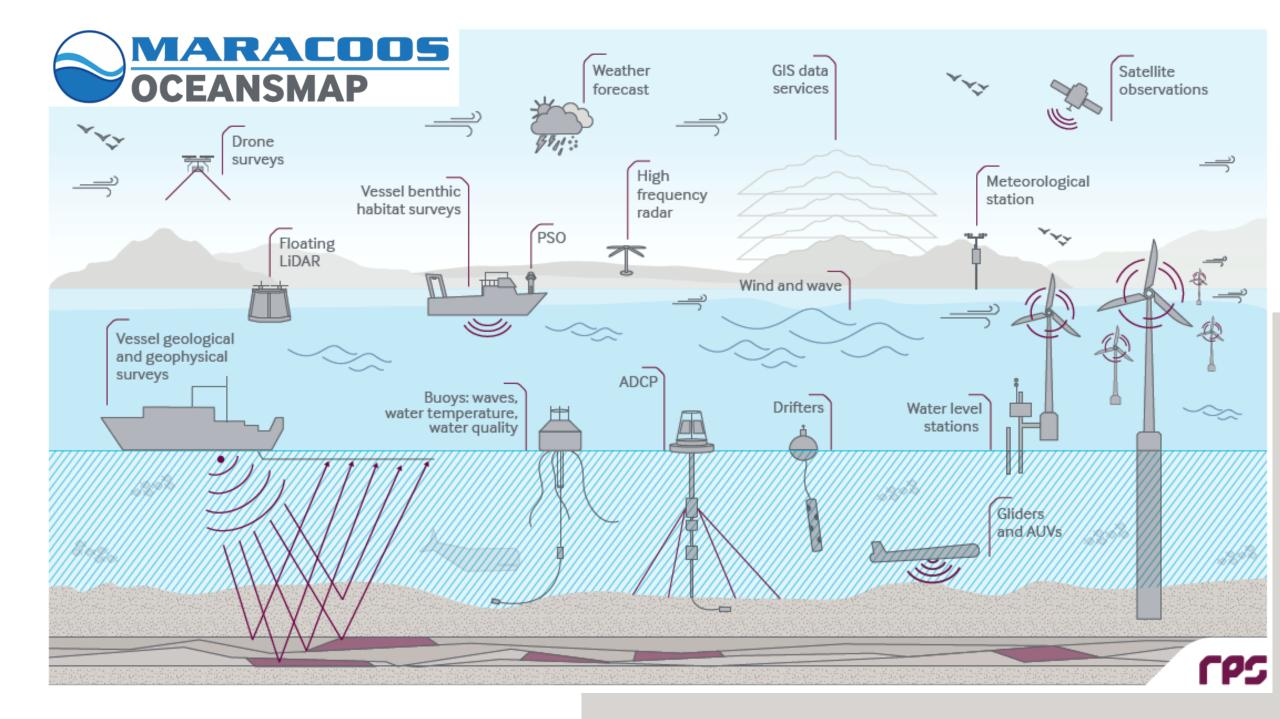
### WHAT IS OCEANSMAP?

OceansMap unlocks the power of data by translating data into insight and enabling users to make informed decisions.

It is a data ecosystem; behind the UI a collection of harvesters, processors, and services brings together environmental data and forecasts from disparate sources, applies community standards, and ensures availability for visualization, analysis and decision support

Data management, maritime planning, water quality, operational response - regardless of your application, OceansMap makes met-ocean data easy.





IOOS & MARACOOS: Data Management and CyberInfrastructure

**Underlying Principles** 

- storage
- discoverability
- accessibility
- compliance
- visualization







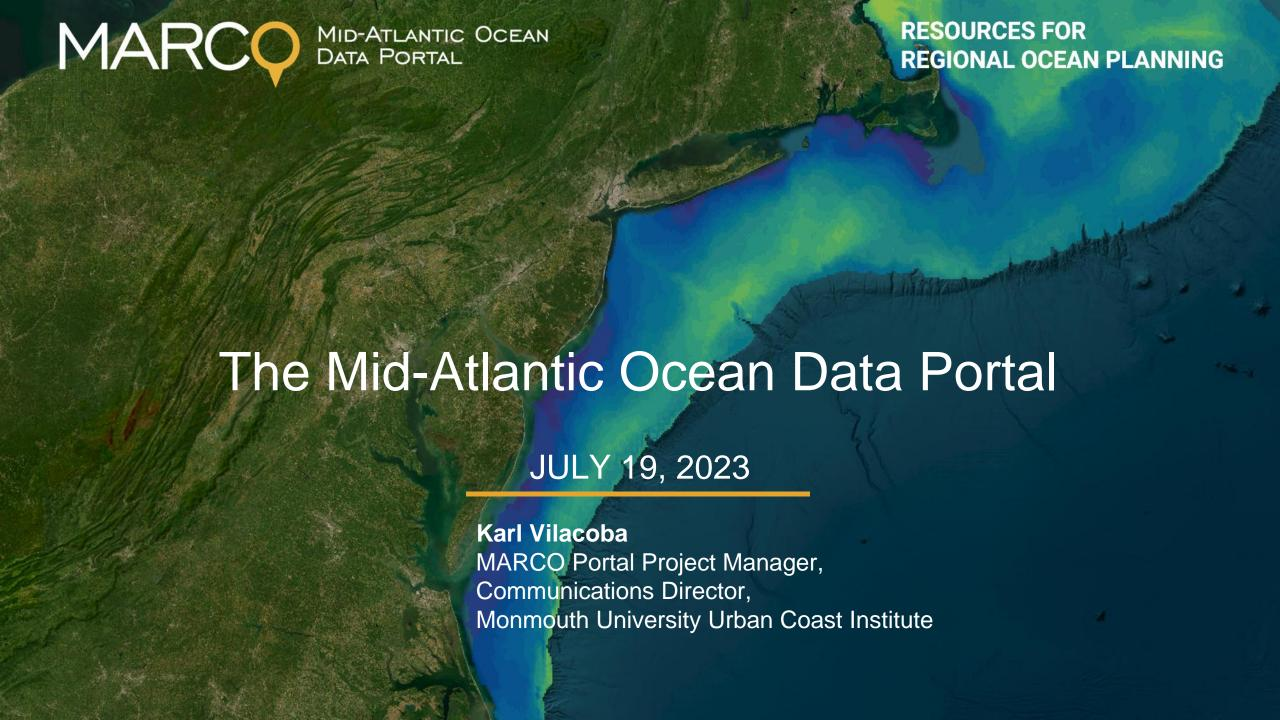




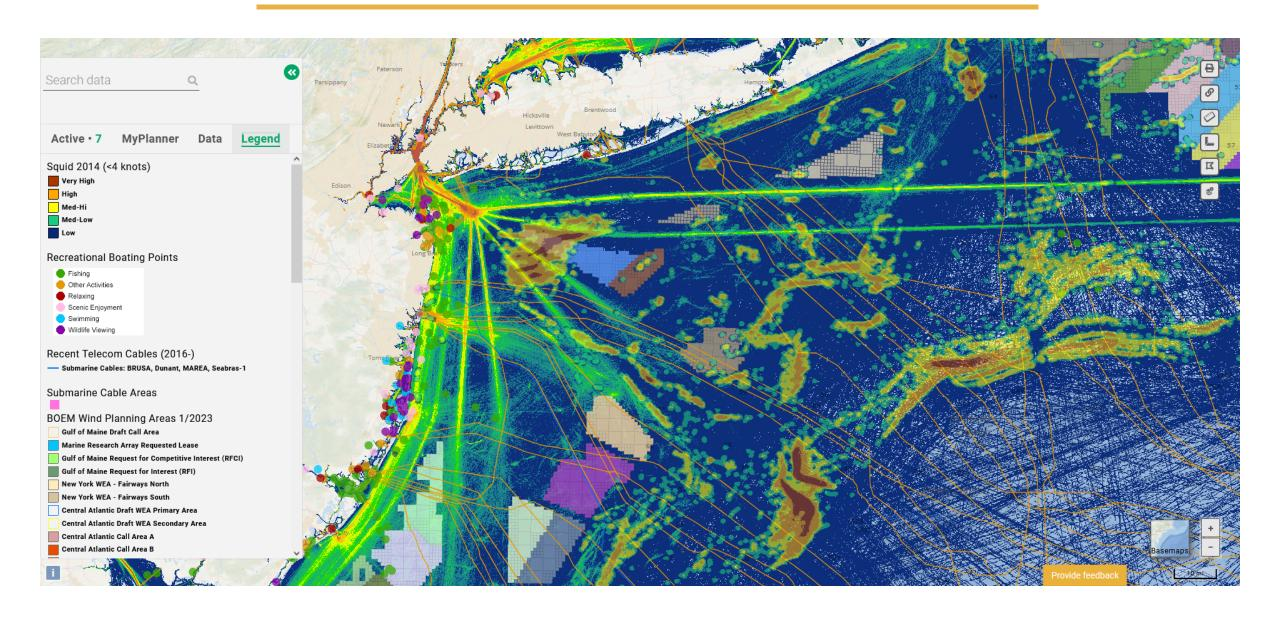


# oceansmap.maracoos.org

Mary Ford, mary@maracoos.org



# The Ocean Is a Busy Place ...



#### What's on the Portal?

URL: portal.midatlanticocean.org Email: portal@midatlanticocean.org



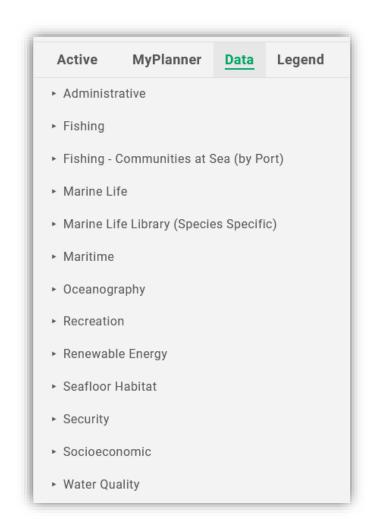
6,000+ map layers organized under 13 themes; long-range data focused on ocean areas



Tools for users to share maps and collaborate in groups



Instructional and educational resources: Portal blog, "Ocean Stories," calendar, webinars





# The Mid-Atlantic Ocean Data Portal Team

The Portal is maintained by a team consisting of the Monmouth University Urban Coast Institute, Rutgers University Center for Remote Sensing and Spatial Analysis, Duke University Geospatial Ecology Lab, and Ecotrust under the guidance of MARCO.

It was developed with funding from the Gordon and Betty Moore Foundation, Bureau of Ocean Energy Management, National Oceanic and Atmospheric Administration, and the states of New York and Virginia.



#### What Is MARCO?

Established by the Governors of the five coastal Mid-Atlantic states in 2009, the Mid-Atlantic Regional Council on the Ocean (MARCO) is a partnership of Delaware, Maryland, New Jersey, New York, and Virginia to enhance the vitality of the region's ocean ecosystem and economy.

More: midatlanticocean.org

#### **Current Chair:**

Casey Nolan
Maryland Department of Natural
Resources

# Relationship Among Federal, Regional and State Portals

#### MarineCadastre.gov













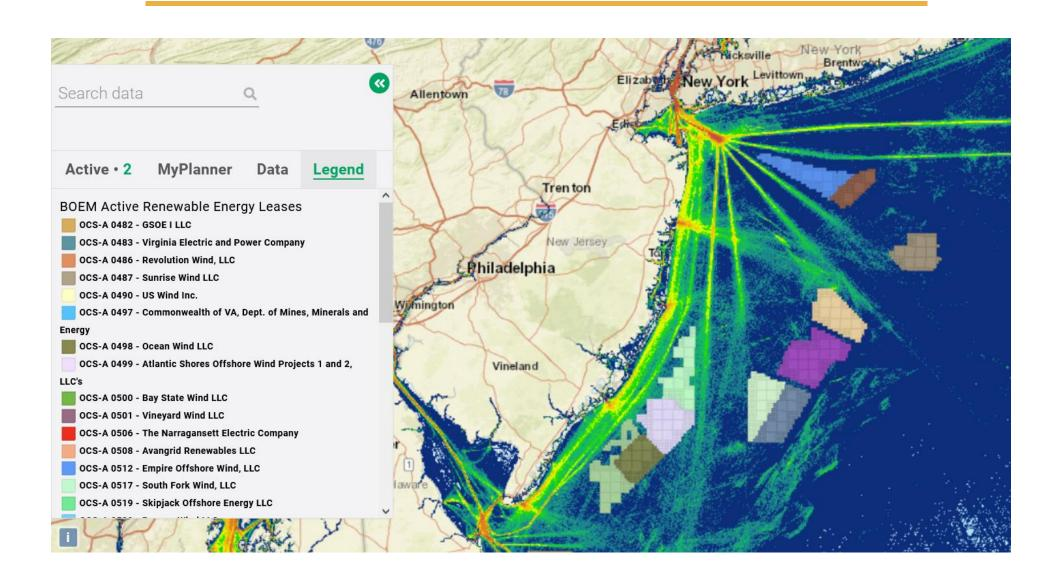




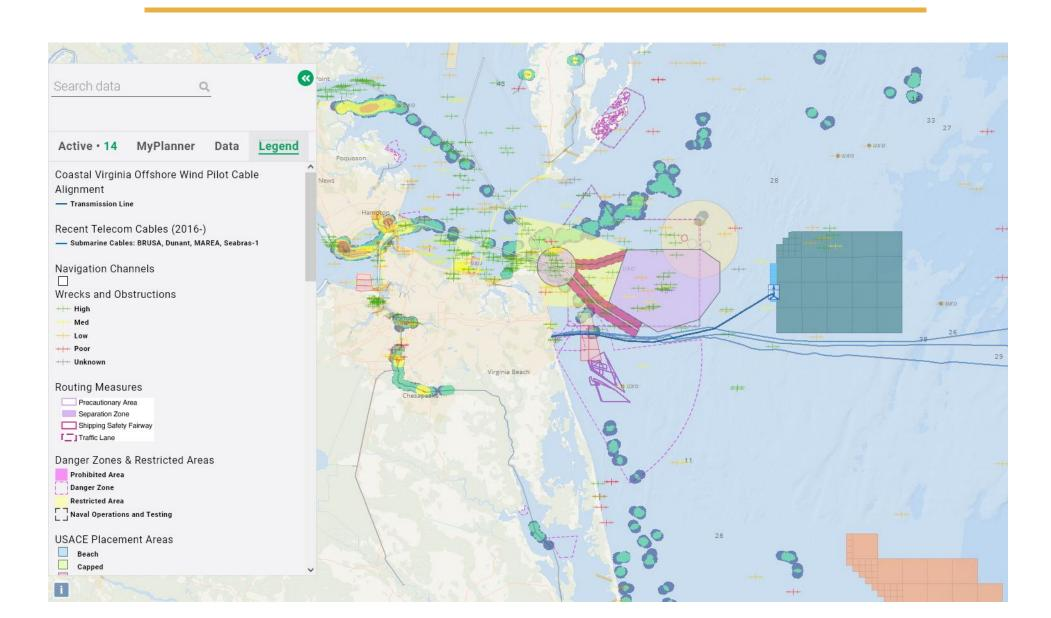


**State Portals** 

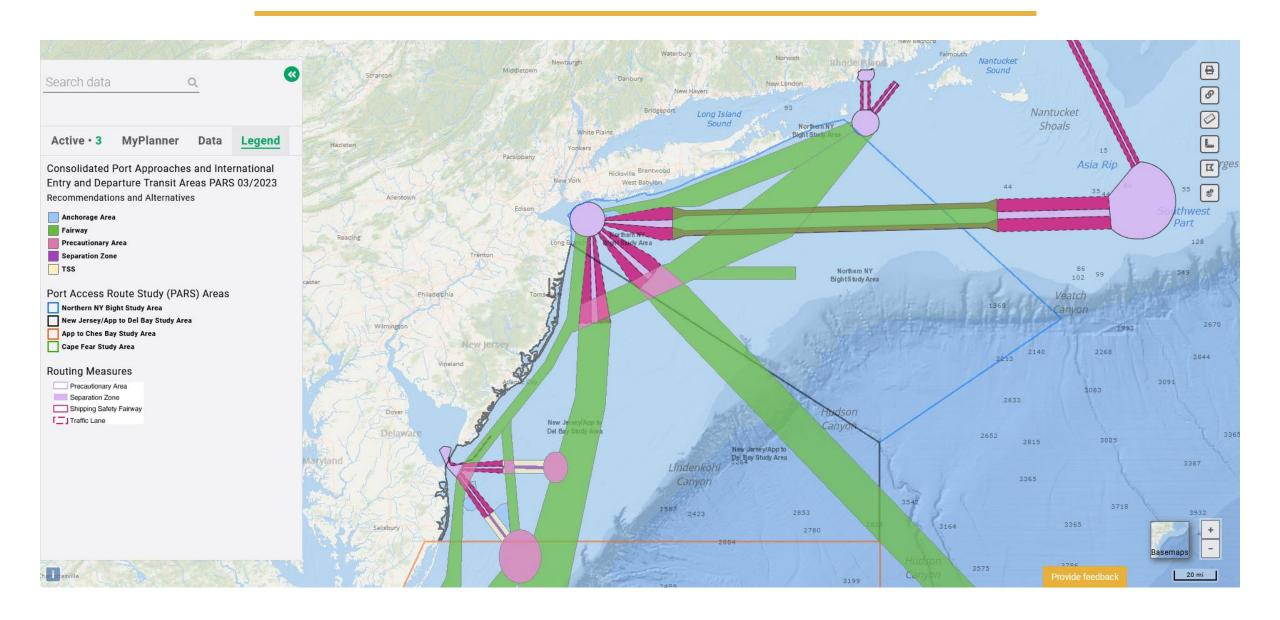
## Portal Use Example: Offshore Wind



## Portal Use Example: Submarine Cables

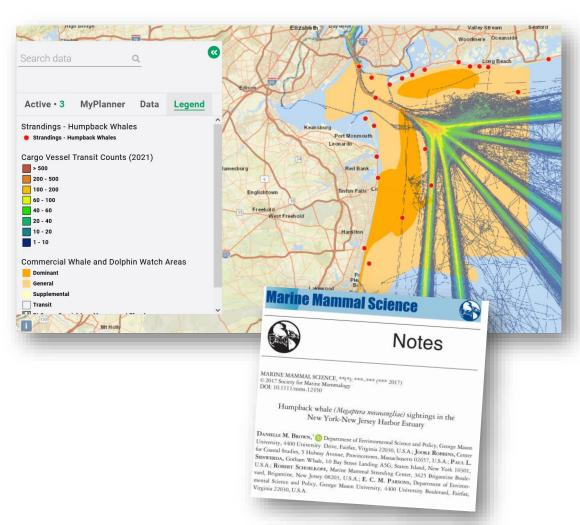


## Portal Use Example: USCG Proposals & Studies

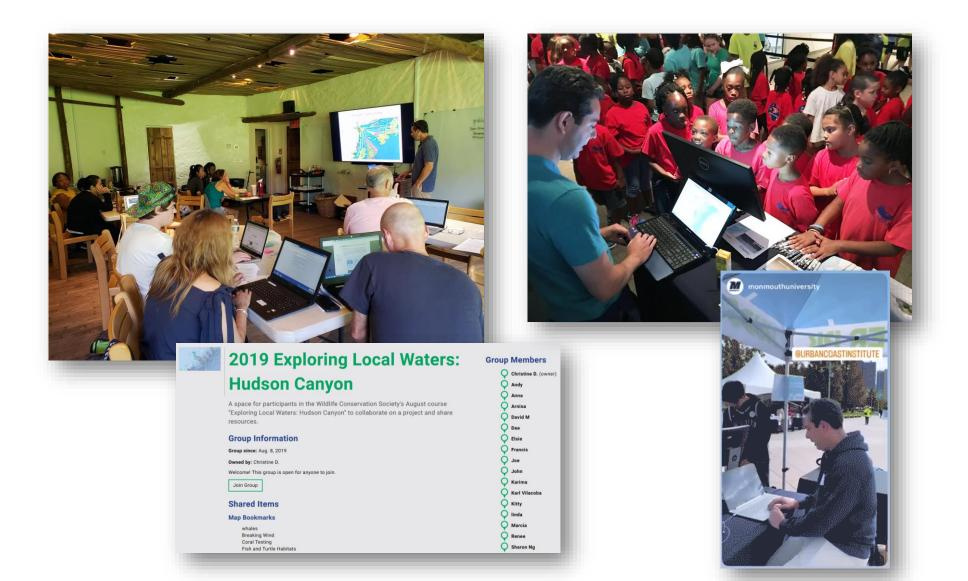


# Portal Use Example: Assessing Vessel and Whale Interactions





## Portal Use Example – Education





# Thank You

Karl Vilacoba
Portal Project Manager
kvilacob@monmouth.edu

# **Coming Soon**

August 9, 1:00 p.m. ET
Assessing and Advancing
Transmission Upgrades for OSW

August 23, 1:00 p.m. ET

**Gregory Brinkman (NREL)** 

Research and Regulations for Marine Mammal interactions with Offshore Wind

Doug Nowacek (Duke's Nicholas School for the Environment) and Nick Sisson (NOAA Fisheries)

Visit wind.ny.gov to register

#### Check out over 30 past webinars, including:

- Digital Aerial Surveys to Inform Offshore Wind Development
- Regional Collaboration on Wildlife & Fisheries Research
- Offshore Wind Resource Modeling
- A Panel on Nature Based Design Enhancements for Offshore Wind Farms
- Bird Monitoring Methodologies for Offshore Wind

www.nyserda.ny.gov/osw-webinar-series

We want your feedback! Send suggestions for future webinar topics to offshorewind@nyserda.ny.gov

