

New York State Area for Consideration for the Potential Locating of Offshore Wind Energy Areas

> NYSERDA Report 17-25u September 2017 Revised December 2017

TABLE OF CONTENTS

| of Fig | gures | 2 |
|--------|--|---|
| of Ta | bles | 3 |
| onym | s and Abbreviations | 3 |
| cutive | e Summary | 5 |
| Intro | oduction | 7 |
| 1.1 | Overview | 7 |
| 1.2 | New York State Offshore Wind Master Plan | 8 |
| 1.3 | Public Policy Context | 10 |
| 1.4 | Request for Wind Energy Areas | 10 |
| Area | a for Consideration | 11 |
| 2.1 | Area for Consideration for BOEM's Area Identification Process and the Locating of New Wind Energy Areas | 11 |
| 2.2 | Area for Consideration Selection Process | 12 |
| India | cative Wind Energy Areas | 18 |
| Gen | eral Schedule of Proposed Activities | 24 |
| Gen | eral Description of Objectives and Facilities | 27 |
| 5.1 | Objectives | 27 |
| 5.2 | Offshore Production Facilities and Substations | 27 |
| 5.3 | Power Transmission and Grid Connection | 29 |
| 5.4 | Onshore Support Facilities and Staging Areas | 30 |
| | of Ta onym cutive 1.1 1.2 1.3 1.4 Area 2.1 2.2 India Gen 5.1 5.2 5.3 | 1.2 New York State Offshore Wind Master Plan 1.3 Public Policy Context 1.4 Request for Wind Energy Areas Area for Consideration 2.1 Area for Consideration for BOEM's Area Identification Process and the Locating of New Wind Energy Areas 2.2 Area for Consideration Selection Process 2.3 Area for Consideration Selectives and Facilities 5.1 Objectives 5.2 Offshore Production Facilities and Substations 5.3 Power Transmission and Grid Connection |

This document is the result of work undertaken by the New York State Energy Research and Development Authority (NYSERDA), the New York Department of State (DOS), and the New York Department of Environmental Conservation (DEC). The Area for Consideration presented in this document fulfills one of the key goals of the New York State Offshore Wind Master Plan.

The New York State Offshore Wind Master Plan, which will be completed by the end of 2017, is a joint effort between NYSERDA, DOS, DEC, the New York State Department of Labor, the New York State Department of Public Service, Empire State Development, Long Island Power Authority, New York Power Authority, and Office of Parks, Recreation, and Historic Preservation.

| 6.0 | Ren | ewable Energy and Environmental Conditions | 31 |
|-----|-------|---|----|
| | 6.1 | Archaeology and Cultural Heritage | 31 |
| | 6.2 | Aviation and Radar | 32 |
| | 6.3 | Benthic Environment | 35 |
| | 6.4 | Birds and Bats | 36 |
| | 6.5 | Environmental Sensitivity Mapping | 36 |
| | 6.6 | Fish and Fisheries | 37 |
| | 6.7 | Marine Mammals and Sea Turtles | 46 |
| | 6.8 | Wind Resource | 50 |
| | 6.9 | Cost | 52 |
| | 6.10 | Marine Recreational Uses | 54 |
| | 6.11 | Pipelines, Cables, and Third-Party Infrastructure | 55 |
| | 6.12 | Shipping and Navigation | 56 |
| | 6.13 | Visual | 57 |
| 7.0 | Con | clusion | 59 |
| Арр | endix | A. Stakeholder Engagement Summary | 60 |
| Арр | endix | B. OCS Blocks List | 84 |
| Арр | endix | x C. 60m Memo | 91 |
| App | endix | x D. References | 94 |

NOTICE

The State's submission of this document is intended to provide information for BOEM to initiate BOEM's Area Identification and assessment process to locate new WEAs offshore New York. No State or Federal agency or entity has committed to any specific course of action with respect to the development of such future wind projects. Neither this submission, nor the studies associated with it commits any governmental entity to any specific course of action. In the event BOEM conducts an auction and awards a future lease at a new WEA, that lease will be required to meet all additional State and Federal permit or license approvals prior to proceeding with the development of an offshore wind project. The site identifications contained in this document are not a substitute review or a pre-determination of the outcome for any State or Federal law, including but not limited to the Coastal Zone Management, and other possible State or Federal permits or licenses that will be required upon any successful award of a new Wind Energy Area lease.

LIST OF FIGURES

| Figure ES-1. | Area for Consideration | . 6 |
|--------------|---|------|
| Figure 1. | Offshore Study Area | 8 |
| Figure 2. | Area for Consideration | . 11 |
| Figure 3. | Zones Considered for Potential Offshore Wind Development. | . 12 |
| Figure 4. | Indicative Wind Energy Areas – Configuration A | . 19 |
| Figure 5. | Indicative Wind Energy Areas – Configuration B | 20 |
| Figure 6. | Indicative Wind Energy Areas – Configuration C | . 21 |
| Figure 7. | Indicative Wind Energy Areas – Configuration D | 22 |
| Figure 8. | Indicative Schedule for Developing 2,400 MW by 2030 | 25 |
| Figure 9. | Cultural and Archaeological Resources | 32 |
| Figure 10. | Potential Aviation and Radar Interference Prediction | 34 |
| Figure 11. | Benthic Habitat Suitability | 35 |
| Figure 12. | Avian Use Areas | 36 |
| Figure 13. | Environmental Sensitivity by Season and Development Stage | .37 |
| Figure 14. | Fish Core Biomass | 40 |
| Figure 15. | Essential Fish Habitat | 40 |
| Figure 16. | Vessel Monitoring Data for Major Fisheries. | . 41 |
| Figure 17. | NOAA Fishing Observer Data | 42 |
| Figure 18. | Stakeholder-provided Fishing Data | 43 |
| Figure 19. | Observer Data for Major Fisheries | 44 |
| Figure 20. | Observer Data Aggregated by Mobile and Stationary Gear Types | 45 |
| Figure 21. | Commercial Fishing Revenue Intensity based on Vessel Trip Report Data | 46 |
| Figure 22. | High-Frequency Cetaceans: Scaled to Highest Annual Density | .47 |
| Figure 23. | Mid-Frequency Cetaceans: Scaled to the Highest Annual Density | 48 |
| Figure 24. | Low-Frequency Cetaceans: Scaled to the Highest Annual Density | 48 |
| Figure 25. | North Atlantic Right Whales: Scaled to the Highest Annual Density | 49 |
| Figure 26. | Seals: Scaled to the Highest Annual Density | 49 |
| Figure 27. | Loggerhead Turtles: Scaled to the Highest Annual Density | 50 |
| Figure 28. | Wind Resource Offshore New York | . 51 |
| Figure 29. | Levelized Cost of Energy Offshore New York | 53 |
| Figure 30. | Marine Recreational Uses | 54 |
| Figure 31. | Cables, Pipelines, and Other Infrastructure | 55 |
| Figure 32. | Major Vessel Traffic Routes. | 57 |

LIST OF TABLES

| Table 1. | Studies and Surveys Conducted for the Offshore Wind Master Plan | 9 |
|-----------|--|----|
| Table 2. | Wind Turbine Size Estimate Through 2030 2 | 8 |
| Table 3. | NOAA's IOOS Program High-Frequency Coastal Radar Sites Adjacent to the OSA | 3 |
| Table 4. | Fish with Essential Fish Habitat within Offshore Study Area | 8 |
| Table 5. | NOAA Fisheries Protected, Candidate, and Proposed Species under the Endangered Species Act | 9 |
| Table 6. | ESA-listed Species Known to Occur Within the OSA | 6 |
| Table 7. | Average Annual Wind Conditions in Zones | 51 |
| Table 8. | Average site characteristics for each medium sub-zone | 2 |
| Table 9. | Average site characteristics for each low sub-zone | 2 |
| Table 10. | Relative cost comparison between medium and low sub-zones 5 | 2 |
| Table 11. | Frequency of Occurrence of Various Time of Day/Weather Scenarios for Projects South of Long Island | 8 |

ACRONYMS AND ABBREVIATIONS

| AIS | Automatic Identification System | NOAA | the National Oceanic and |
|-------------|----------------------------------|---------|--------------------------------------|
| BOEM | U.S. Bureau of Ocean Energy | | Atmospheric Administration |
| | Management | NREL | National Renewable Energy |
| COD | Commercial Operations Date | | Laboratory |
| COP | Construction and Operations Plan | NRHP | National Register of Historic Places |
| EFH | Essential Fish Habitat | NYSERDA | New York State Energy Research |
| ESA | Endangered Species Act | | and Development Authority |
| FAA | Federal Aviation Administration | OCS | outer continental shelf |
| GW | gigawatt | OSA | Offshore Study Area |
| HDD | horizontal directional drilling | SPI/PV | sediment profile imaging |
| HVAC | high-voltage alternating current | | with plan view |
| Km | kilometer | TCP | Traditional Cultural Property |
| LCOE | levelized cost of energy | TDWR | terminal Doppler weather radar |
| m | meter | TSS | Traffic Separation Scheme |
| Master Plan | Offshore Wind Master Plan | USCG | United States Coast Guard |
| MBES | multibeam echosounder | USCG | United States Coast Guard |
| MW | megawatt | WEA | Wind Energy Area |
| NEXRAD | next-generation radar | WTG | Wind Turbine Generator |
| nm | nautical mile | | |

The State's offshore wind energy goal is to develop 2,400 megawatts (MW) —enough to power up to 1.2 million homes—by 2030.



EXECUTIVE SUMMARY

The State of New York identifies in this document an area in the Atlantic Ocean south of Long Island that, based on the State's extensive and thorough compilation and analysis of scientific, stakeholder, and analytical data, is the most desirable for future offshore wind development. The State requests that the Bureau of Ocean Energy Management (BOEM) consider this area and then expeditiously initiate the necessary steps to lease new Wind Energy Areas (WEAs) therein.

The State's offshore wind energy goal is to develop 2,400 megawatts (MW)—enough to power up to 1.2 million homes—by 2030. Utilizing New York's offshore wind energy resource will provide renewable, locally produced, resilient, and low-cost energy; stimulate the State, regional, and national economies; and help create a new American industry employing tens of thousands of workers.

As a framework for this effort, the State is preparing an Offshore Wind Master Plan to ensure New York's offshore wind resources are developed responsibly and cost-effectively. To support the Master Plan, the State has conducted more than 20 studies to gather data on environmental, social, economic, regulatory, and infrastructure issues relevant to offshore wind development. Collectively, these studies inform the State's assessment of the most efficient and least impactful means to achieve our goals. The State has conducted studies on marine wildlife, the ocean floor and benthic environment, birds and bats, environmental sensitivity and risk analysis, fish and fisheries, marine mammals and sea turtles, metocean (wind, waves, and current), sand and gravel, aviation and radar, grid connection, health and safety, shipping and navigation, marine archaeology and cultural resources, onshore permitting constraints, marine recreational uses, visual impacts, pipelines and cables, ports and supply chain, jobs and economic benefits, vessels, and project cost projections.

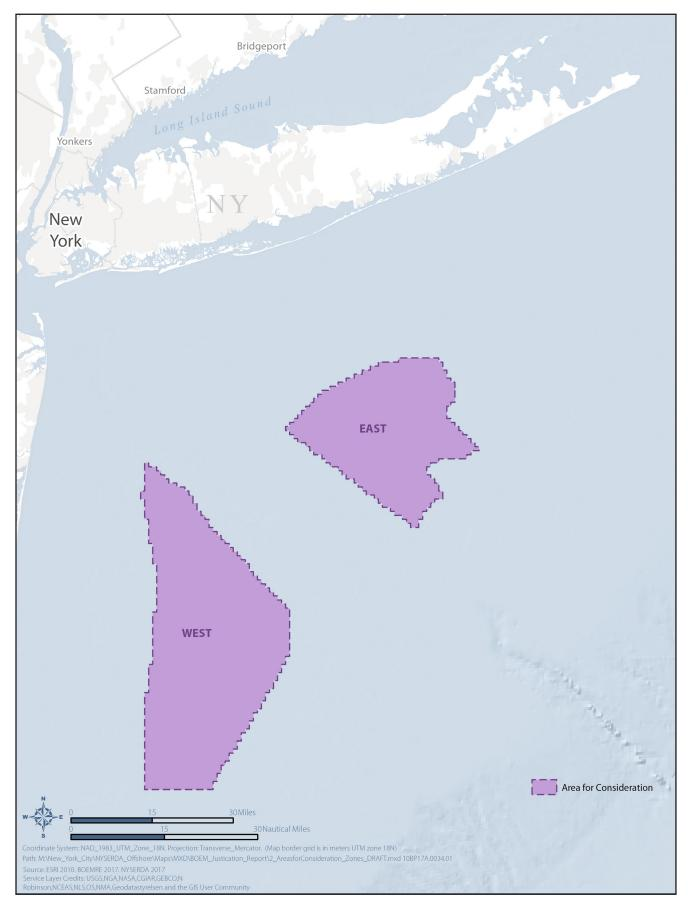
The State has also conducted extensive public outreach pursuant to a formal Stakeholder Engagement Plan. In addition to hosting six widely publicized public information sessions throughout the region, the State identified and regularly consulted with a wide range of stakeholders, including coastal, maritime, and fishing communities; labor and business organizations; private industry; governmental entities and elected officials; non-governmental organizations, including environmental groups; and ratepayer advocates. Drafts of all studies were provided to multiple and diverse stakeholders, and the State considered the concerns and input provided by all stakeholders throughout the planning process. These studies, together with public and stakeholder input, give the State unparalleled insight into how present-day conditions and potential concerns can best be balanced when advancing potential future offshore wind development in this region.

Upon consideration and robust analysis of the collective body of information assembled, the State has identified the Area for Consideration shown on Figure ES-1 as the most desirable area for future offshore wind development. The Area for Consideration presents the fewest conflicts with ocean users, natural resources, infrastructure, and wildlife, and has the greatest potential for the cost-effective development of offshore wind energy to meet the State's goals.

The State's Area for Consideration for BOEM's Area Identification process and the locating of new WEAs is comprised of two areas south of Long Island. The East Area is located between the Ambrose-to-Nantucket Safety Fairway to the north and Hudson Shelf Valley to the south, measures 389,280 acres, and is 26.5 statute miles from land at its closest point. The West Area is located between the Hudson Shelf Valley to the northeast and the Barnegat-to-Ambrose Traffic Lane to the west, measures 672,522 acres, and is 21.1 statute miles from land at its closest point. Together, these two areas measure 1,061,802 acres.

To achieve the offshore wind goals established for New York, the State respectfully requests that BOEM expeditiously consider this submission, and then delineate and lease at least four new WEAs within the Area for Consideration, each capable of siting at least 800MW of offshore wind.

Figure ES-1. Area for Consideration.



1.0 INTRODUCTION

1.1 OVERVIEW

Developing a domestic offshore wind industry would offer significant economic and environmental benefits and enhance the nation's security. The State seeks to continue its collaboration with the U.S. Bureau of Ocean Energy Management (BOEM) to develop the vast, untapped wind resources off New York's coastline. To further this collaboration, the State has gathered extensive data and engaged in significant community consultations to promote offshore wind development and ensure that the resource is advanced as responsibly and cost-effectively as possible.

New York has ideal conditions for the development of offshore wind energy given the State's unique combination of abundant, shallow offshore acreage and high wind speeds. In January of 2017, Governor Andrew M. Cuomo committed New York State to developing 2,400 megawatts (MW) of offshore wind by 2030, enough to power up to 1.2 million homes. The development of this resource would provide reliable, abundant, low-cost energy to New York City and Long Island and would further the goal of the United States and New York to introduce home-grown, renewable, low-carbon sources of energy to the grid. In addition, it would diversify and grow the New York State and national economies by stimulating the development of an emerging industry and creating tens of thousands of new skilled jobs. Finally, the development of these offshore wind resources is vital if New York is to meet its commitment under the Clean Energy Standard, which requires that, by 2030, half of the State's electricity come from renewable energy sources such as offshore wind.

The identification and leasing of offshore areas for energy production falls within BOEM's jurisdiction. This document represents the State's perspective on the siting of wind development offshore New York, and provides data that may assist BOEM in its consideration of options for developing the State's offshore wind resources. More specifically, in this document the State summarizes the information it has gathered during its Offshore Wind Master Plan (Master Plan) study process, which is described below, and identifies the offshore areas that, according to the best available data, appear to hold the most promise for responsible offshore wind development. These areas pose the fewest potential conflicts with existing infrastructure, shipping lanes, fishing interests, marine mammals and other wildlife, as well as other studied relevant uses and conditions, while holding the most promise for development and supporting the growth of this new industry.

The State of New York appreciates BOEM's critical role in this endeavor. The State respectfully requests that BOEM, using the extensive information provided in this document as part of its analysis, and after due consideration and in compliance with applicable requirements, expeditiously delineate and lease at least four new Wind Energy Areas (WEAs) offshore New York.

1.2 NEW YORK STATE OFFSHORE WIND MASTER PLAN

The objectives of the State's Master Plan are to (1) identify areas for BOEM to consider for future offshore wind development off New York's Atlantic Coast, (2) recommend measures that could be implemented with future offshore projects to mitigate potential impacts, and (3) offer ways to purchase offshore wind energy to ensure the lowest costs to ratepayers. The Master Plan will be issued by the end of 2017.

The Master Plan is a joint effort of the New York State Energy Research and Development Authority (NYSERDA), the New York State Department of Environmental Conservation, the Department of Labor, the Department of State, the Department of Public Service, Empire State Development, the Long Island Power Authority, the New York Power Authority, and the Office of Parks, Recreation and Historic Preservation. In support of its Master Plan, the State conducted over 20 studies that assessed a 16,740-square-mile area of the ocean and adjacent areas, from the south shore of Long Island and New York City to the continental shelf break (the "offshore study area (OSA)"). The goal of these studies was to obtain information related to a variety of environmental, social, economic, regulatory, and infrastructure-related issues implicated in planning for future offshore wind energy development. Figure 1 shows a map of this area¹, and Table 1 provides a list of the studies conducted and their general categorization. Further discussion of the studies contributing to the identified Area for Consideration is provided in Section 2.

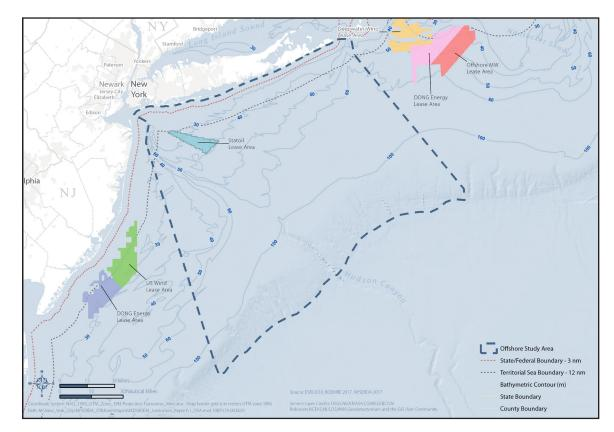


Figure 1. Offshore Study Area.

¹ The Offshore Study Area matches the NYS Department of State's "Offshore Planning Area" in the 2013 "New York Department of State Offshore Atlantic Study," http://docs.dos.ny.gov/communitieswaterfronts/ocean_docs/NYSDOS_Offshore_Atlantic_Ocean_Study.pdf

Table 1. Studies and Surveys Conducted for the Offshore Wind Master Plan

| Aviation and Radar | Marine Archaeology and Cultural Resources | Ports and Supply Chain |
|---|---|-----------------------------|
| Birds and Bats | Marine Mammals and Sea Turtles | Project Cost Projections |
| Environmental Sensitivity and Permitting Risk Analysis | Marine Recreational Uses | Sand and Gravel Resources |
| Fish and Fisheries | Marine Wildlife Survey | Seafloor and Benthic Survey |
| Grid Connection | Metocean (Wind, Waves and Current) Characterization | Shipping and Navigation |
| Health and Safety | Onshore Permitting Constraints | Vessels |
| Jobs and Economic Benefits | Pipelines, Cable and Third-Party Infrastructure | Visual Simulation |

Stakeholder engagement has been a critical component of the Offshore Wind Master Plan process. This engagement contributed to a more-balanced evaluation of potential offshore WEAs and the potential effects of future offshore wind development. The State engaged with the following stakeholder groups, beginning in the fall of 2016:

- State and Federal Agencies
- Elected Officials
- Long Island and New York City Communities
- Labor and Business Organizations
- Commercial and Recreational Fishing Interests
- Maritime Communities
- Non-Governmental Organizations
- Offshore Wind Energy Industry
- Submarine Cable and Offshore Infrastructure Industry

The State also met with the federally recognized indigenous nations in New York State, as well as the Unkechaug Indian Nation on Long Island.

To facilitate stakeholder engagement, the State held six public information meetings related to the Master Plan:

- July 10, 2017: Long Island Association, Melville, New York
- July 11, 2017: Long Beach Public Library, Long Beach, New York
- July 12, 2017: Southampton Inn, Southampton, New York
- August 14, 2017: Queens Library at Peninsula, Rockaway Beach, New York
- August 15, 2017: New York Public Library, St. George Library Center, Staten Island, New York
- August 16, 2017: New York Aquarium, Brooklyn, New York

The State solicited and considered comments from a wide variety of stakeholders for every draft study. Details of the stakeholder engagement process are provided in Appendix A.

1.3 PUBLIC POLICY CONTEXT

The 2015 New York State Energy Plan advanced a new strategy, known as Reforming the Energy Vision, or REV, to build a clean, resilient, and affordable energy system. REV aims to transform New York State energy policy by creating a marketplace centered on clean, locally produced power. In furtherance of these initiatives, the State developed a Clean Energy Standard mandating that 50 percent of the State's energy come from renewable sources by 2030.

Offshore wind is an important renewable energy resource for New York State to achieve its State Energy Plan targets and Clean Energy Standard mandate. According to the National Renewable Energy Laboratory, New York State has 39 gigawatts (GW) of potential offshore wind power between 12 and 50 nautical miles (nm) from its shores and in waters less than 200 feet deep.

In 2017, New York committed to developing 2,400 MW of offshore wind by 2030 and directed NYSERDA to oversee completion of the Master Plan. The predevelopment initiatives undertaken as part of the Master Plan's development—including in-field resource assessments, baseline environment studies, and area characterization—will reduce overall project and ratepayer costs for New York offshore wind. The data from this predevelopment work will be disseminated to the market in order to reduce project risks and overall development costs and increase interest and competition to develop New York offshore wind at the lowest possible price. Through this policy framework, the State is working to ensure that offshore wind energy will become a major source of affordable, renewable power for New York State, especially for Long Island and New York City.

1.4 REQUEST FOR WIND ENERGY AREAS

A critical element of meeting New York's clean energy and offshore wind policy objectives most costeffectively and responsibly is the existence of sufficient supply of offshore WEAs suitable to meet New York's energy demand. As shown on Figure 1, there is currently only one leased WEA offshore of New York that can contribute to New York State's offshore wind energy goals. This WEA was leased by Statoil Wind US in 2016. WEAs associated with other nearby states, shown on Figure 1, also may be able to deliver offshore wind power to New York; however, these areas are likely to primarily support the renewable energy goals of those other Northeastern or Mid-Atlantic states, and the costs associated with long-distance transmission to New York can increase overall costs substantially. While it is clear that offshore wind is very much a regional resource for which a single WEA may meet the demands of multiple states, it is also critical that new WEAs be identified and leased offshore of New York State to ensure an adequate supply of areas to meet New York's demand at the least cost.

Therefore, New York requests that BOEM undertake its own process to expeditiously identify and lease at least four new WEAs offshore of New York within the Area for Consideration described below, each capable of supporting at least 800 MW of offshore wind. In making this request, the State will work with BOEM to review leasing actions in as coordinated and efficient a manner as possible, pursuant to the State's Coastal Zone Management Act authority and other regulatory reviews. New WEAs would allow multiple developers to compete in New York's offshore wind procurements, which would drive down ratepayer costs. Four new WEAs could also provide New York with ample capacity to meet its goal of 2,400 MW of offshore wind by 2030, even if some of the areas remained undeveloped, are only partially developed, or serve other markets in part or in whole.

Given New York's goals and the timelines involved in developing, permitting, and constructing offshore wind projects, New York further requests that four new WEAs be identified and leased as soon as possible, without sacrificing the necessary federal and State assessments and public input required. Having all four areas simultaneously available would also help maximize free market competition in the State's offshore wind procurements.

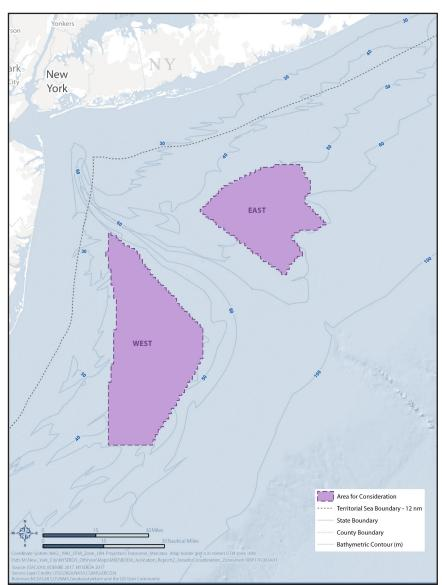
Based on the analysis, fieldwork, and stakeholder outreach conducted for the Master Plan, New York has developed an Area for Consideration for BOEM to consider in its Area Identification process and the locating of new WEAs off New York's Atlantic Coast.

2.0 AREA FOR CONSIDERATION

2.1 AREA FOR CONSIDERATION FOR BOEM'S AREA IDENTIFICATION PROCESS AND THE LOCATING OF NEW WIND ENERGY AREAS

The Area for Consideration for BOEM's Area Identification process and the locating of new WEAs is comprised of two areas south of Long Island. The East Area is located between the Ambrose-to-Nantucket Safety Fairway to the north and Hudson Shelf Valley to the south, measures 389,280 acres, and is 26.5 statute miles from land at its closest point. The West Area is located between the Hudson Shelf Valley to the northeast and the Barnegat-to-Ambrose Traffic Lane to the west, measures 672,522 acres, and is 21.1 statute miles from land at its closest point. Together, these two areas measure 1,061,802 acres. This Area for Consideration provides ample space for identifying enough Indicative Wind Energy Areas of adequate size (each 800 MW site requires approximately 80,000 acres) to allow BOEM to further refine areas based on stakeholder concerns while ensuring that 2,400 MW of projects will be developed. Figure 2 shows a map of the Area for Consideration.

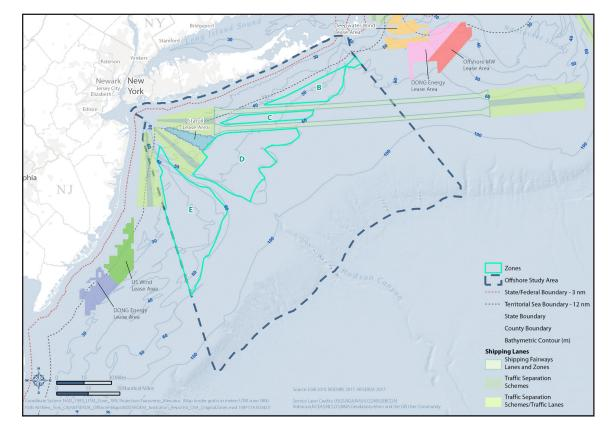
Figure 2. Area for Consideration.



Appendix B includes the blocks and partial blocks within official Protraction Diagram NK18-12 and NJ18-03 for the Area for Consideration. The East and West Areas include 1,027 and 1,868 aliquots respectively, totaling 2,895 aliquots.

2.2 AREA FOR CONSIDERATION SELECTION PROCESS

Spatial Data Assembly Process. New York State Agencies and Authorities (Collectively the "State"²) used a multi-layered approach to determine its Area for Consideration for BOEM's Area Identification process and the potential locating of new WEAs. Initially the State identified basic constraints to offshore wind energy development within the OSA, which included navigation and shipping traffic separation schemes (TSS) and fairways, a distance from shore of 17.3 statute miles (15nm), a maximum technical depth of 60 meters, and any Department of Defense precluded areas within the OSA. This resulted in the identification of four Zones as shown in Figure 3, identified from east to west as B, C, D and E (Zone A comprises the area that is now the Statoil Lease Area). The State developed topical studies and held direct consultations with ocean users and advocates to identify potential infrastructure and physical constraints, potential environmental constraints, and potential human use constraints.





² Independent and group consultations were held with the following entities: New York State Energy Research and Development Authority, New York State Department of State, New York State Department of Environmental Conservation, New York State Department of Parks Recreation and Historic Preservation, New York State Department of Public Service, and Long Island Power Authority.

The following topical studies covering the region formed the basis for considering relative potential risks associated with offshore wind energy development in and around the OSA:

- Aerial Baseline Survey of Marine Wildlife
- Aviation and Radar
- Benthic Environment: Sediment Profile Imaging and Multi-Beam Echo Sounder Survey
- Birds and Bats
- Environmental Sensitivity
- Fish and Fisheries
- Marine Archaeology and Cultural Resources
- Marine Mammals and Sea Turtles
- Marine Recreational Uses
- Pipelines, Cable, and Third-party Infrastructure
- Project Cost Projections
- Sand and Gravel Resources
- Shipping and Navigation
- Visual Simulation

Not all studies covered the full spatial extent of the OSA, while others extended beyond the OSA. Some studies assessed areas farther from shore (e.g., Archaeology and Cultural Heritage), and others did not assess as far offshore as the continental shelf (e.g., Geological and Physical Environment). A number of studies (e.g., Fisheries and Marine Mammals) assessed a broader region. All studies covered at least the area beginning 15nm from the coast and extending out to the 60-meter depth contour. Some studies also applied to onshore elements of offshore wind farm development, such as points of gird connection and port facilities.

The studies were developed by assembling and synthesizing existing data, modeling data in new ways, reviewing new unpublished data, and consulting with expert ocean users and advocates. Drafts of all studies were provided to multiple stakeholder reviewers (generally 8–20 separate entities) comprising a wide range of perspectives, including but not limited to: ocean users (e.g., commercial fishers, marine recreational users), indigenous nations, environmental non-governmental organizations, public advocacy non-governmental organizations, New York State regulators, Federal regulators, and compensated third-party peer reviewers. Additional consultations were held with elected officials, organized labor, environmental organizations, the fishing community, and other stakeholders to gather additional feedback relating to their interests and concerns. Comments from the draft studies were received in time to be considered in the spatial assessment of the OSA. Appendix A catalogs the full details of the stakeholder engagement activities associated with the Master Plan and considered in the identifying of the areas for offshore wind development.

Data Assessments for Determination of Area for Consideration.

Infrastructure and other physical constraints, potential environmental constraints, and human use of the OSA were assessed by conducting literature reviews, evaluating data, holding consultations with ocean users, and conducting surveys to assist the State in identifying an Area for Consideration. More details on the resources studied are provided in Section 7 of this submittal. This section provides an overview of the various potential constraints considered in identifying the Area for Consideration, as informed by the State's topical studies and consultations with ocean users. The goal was to identify an Area presenting the least potential for conflict with ocean users, natural resources, infrastructure, and wildlife and the lowest risk to the cost-effective development of offshore wind energy.

Based in part on feedback from stakeholders from the commercial fishing industry, an area adjacent to Zone E, extending west of the Zone boundary toward the Ambrose to Barnegat TSS, was considered as an area that may have a relatively low potential for adverse effects on commercial fishing, reducing the need for areas within the Zones with more potential for conflict. A review of data and additional study of this area agreed with information provided by stakeholders. Therefore, that area was added to Zone E for further consideration.

Some of the resources or activities were relatively consistent across the Zones (e.g., sediment structure, radar interference) and thus did not specifically indicate concerns with any specific Zone or area. Other activities or resources could generally coexist with offshore wind development (e.g., some marine recreational uses) or would best be addressed at the time of choosing the specific location of turbines in the area (e.g., archaeological features) and so were not drivers for identifying an area. Resources located outside of the Zones, but closer to shore (e.g., sand and gravel resources), were also not a driving factor in in identifying an area. Ultimately, the State considered in detail a more limited number of factors to identify the areas for submission to BOEM for consideration. Those factors and how they were considered are described in more detail below, in no particular order.

Potential Infrastructure and Other Physical Constraints

Shipping and navigation. Vessel traffic within the OSA was studied to evaluate and compare areas for relative conflict between shipping and navigation and offshore wind energy development. An Automatic Identification System (AIS) data analysis was conducted to determine the types and frequencies of vessels and identify typical routes. Best practices with respect to navigational safety from the U.S. Coast Guard and Europe were also reviewed to determine setbacks for shipping lanes.

To reduce the potential for conflicts with commercial shipping and navigation, logical extensions of TSS lanes between Zone D and Zone E and the TSS lanes west of Zone E where excluded from consideration. Additionally, a one (1) nautical mile navigation setback from the outer edges of all of the TSS's was excluded from consideration for additional maritime safety.

Pipelines, cables, and other third-party infrastructure. Existing submarine cables, pipelines, and other infrastructure (e.g., buoys) were identified and mapped to understand how they traversed the OSA and where they are concentrated. While processes and methods are available to cross new offshore wind power cables with existing cables, each crossing increases costs and the possibility of cable protection devices becoming snags for commercial fishing, since the standard method of cable protection at cable crossing locations is surface-laid concrete mattresses. As a result, avoidance of areas with a higher relative density of existing submarine cables makes both economic and practical sense. While all Zones have some level of cable crossings, some areas within Zones have a lower overall density.

Aviation and Radar. The Aviation and Radar study identified areas within the OSA where wind turbines may pose a potential conflict with civil and military aviation assets and radar systems. Through this study, aviation and military assets were inventoried, including locations of airports, radar systems, special-use airspace, and key routes used by the military for training and operational missions. While some exclusion areas were identified for both radar and military operations, they were not extensive. The degree of potential interference is fairly consistent across the OSA, particularly in areas where there is technical development potential. As a result, development of offshore wind energy at any location would require consultation and coordination with the appropriate authorities and was not a major consideration in identifying the Area for Consideration.

Grid Connection. Grid connection opportunities on the eastern half of Long Island are more limited than those on the middle and western end of Long Island and near New York City. As a result, areas on the eastern side of the OSA (Zone B) will require longer transmission lines for grid connection than those more centrally located within the OSA (Zone D). The southern extents of Zone E also require longer transmission lines. Longer transmissions lines increase both the project development cost and project footprint.

Potential Environmental Constraints

Marine mammals. Existing data were used to examine marine mammal use of the OSA and the relative potential sensitivities of species and species groups to potential offshore wind farm development. While marine mammals may occur throughout the OSA, the best available data indicate that marine mammal use is greatest along the continental shelf break and slope, Hudson Canyon, the Hudson Shelf Valley, and the areas closest to the coast where North Atlantic right whales, humpback whales, fin whales, and harbor seals use nearshore habitat. A high-use area for some baleen whales and harbor porpoises is in the northwestern corner of the OSA. Northern species, such as the harbor porpoise, tend to move further south into the OSA in cold months. The relative potential sensitivities of different groups of marine mammals to the three stages of offshore wind energy development were considered in the Environmental Sensitivities analysis described below.

Sea turtles. Existing data were used to examine sea turtle use in the OSA. Sea turtles tend to migrate northward into the OSA in summer, when waters are warmer. Loggerhead turtles are the most often observed species. Leatherbacks, though not very common, may be more common in the fall. Although density predictions place most loggerheads in the southeastern corner of the OSA, recent summer surveys of the OSA suggest they are also found across the continental shelf. These surveys also suggest green turtles are rare, and leatherbacks occur in small numbers across the shelf. Although density predictions place the highest density of Kemp's ridley turtles near the Hudson Canyon, they are more common closer to Long Island in coastal waters. The relative potential sensitivities of sea turtles to the three stages of offshore wind energy development (pre-construction/site assessment, construction and post-construction/operations) were considered in the Environmental Sensitivities analysis.

Birds and bats. A variety of existing data were used to examine bird and bat use in the OSA and the relative potential sensitivities of species and species groups to potential offshore wind farm-related impacts. While birds may occur anywhere in the OSA, data indicate that bird use is greatest in three core areas of the OSA: shallower waters along the northern and northwestern boundaries of the OSA, the Hudson Canyon and Hudson Shelf Valley, and the continental shelf break. Regularly occurring species are generally concentrated in one or more these core areas. No Endangered Species Act (ESA) or State-listed species regularly occur within the OSA; however, on-going studies of some of these species in offshore waters (BOEM 2017a) may provide future insight on these species' use of the OSA. There are insufficient data to identify higher use areas for bats in the OSA. However, based on the data available, bat occurrence in offshore waters generally appear to be relatively low and concentrated during migratory periods. The relative potential sensitivities of birds to the three stages of offshore wind energy development were considered in the Environmental sensitivities analysis.

Fish. Fish species, distributions, abundance, and essential fish habitat (EFH) in the OSA, along with their relative sensitivity to potential offshore wind development, were examined. This work was informed by data sources from State and Federal agencies, regional fisheries councils and commissions, academic institutions, and non-governmental organizations. The Study identified that the OSA lies within designated offshore EFH for 47 species in the Atlantic Ocean. Also occurring within the OSA are two fish species that are protected under the ESA, one species that is a candidate for listing, and one species that is proposed for listing under the ESA, and nine species listed by the National Oceanic and Atmospheric Administration Fisheries Service (NOAA Fisheries) as species of special concern.

Existing literature and case studies on potential risk and sensitivities of fish and fisheries to offshore wind development were reviewed and categorized into pre-construction, construction, and post-construction stages. These include potential risks such as sensory disturbances to fish, habitat impacts, and changes to local fishing practices. Fish biomass tends to be highest along the coast and shows a general increasing pattern moving across the OSA from the southwest to the northeast. EFH is fairly consistent over the OSA but shows an increase in the northeastern corner of the OSA. The relative sensitivities of fish species and EFH to the three stages of offshore wind energy development were considered in the Environmental Sensitivities analysis.

Environmental Sensitivity. Exclusion of areas heavily used by wildlife, or the use of which for offshore wind development could present a relatively high risk to wildlife based on existing data, was considered in identifying the Area for Consideration through a comprehensive environmental sensitivity weighting study. This study developed a weighting system and set of map products that allows for a comparative analysis of the potential risks to marine resources during pre-construction, construction, and operation of future offshore wind facilities. It examined seasonal differences in areas used by migratory species (as data allow) and considered potential environmental risk to marine resources. Differences among offshore wind activities, or stressors (e.g., new structures, pile driving), were captured in risk assessment matrices. The risk assessment matrices differentiate relative risks among stressors on key marine resources, or receptors, to provide a relative level of risk for each Zone. Receptors are groups of species that are expected to respond similarly to a stressor.

Fish, marine mammals and sea turtles, and birds were considered as part of the environmental sensitivity analysis. Based on the outputs of the analysis, the general trends in the data show wildlife tends to be relatively consistent across Zones, with some trend toward increasing concentrations to the northeast (Zone B). Additionally, marine wildlife also concentrates along the continental shelf break, within approximately 20 statute miles from the coast, along the Hudson Canyon and the Hudson Shelf Valley. To avoid relatively greater potential for wildlife impacts, any area within 20 statute miles of the coast was eliminated from inclusion in the Area for Consideration. Additionally, the edges of the Hudson Shelf Valley also presented a relatively higher potential for impacts. Based on the analysis, the State determined that a setback of 2.3 statute miles (2nm) from the Hudson Shelf Valley would avoid a majority of this risk. As such, these areas were removed from further consideration.

Benthic. Physical and biological characterization of the seafloor is critical for future offshore wind development in the OSA. While full characterization of any areas ultimately proposed for development would occur at the project development stage, improved reconnaissance-scale understanding of the seafloor characteristics in the OSA study area was undertaken to inform New York's Offshore Wind Master Plan process. During the summer of 2017, the State conducted a multibeam echosounder (MBES) and sediment profile imaging with plan view (SPI/PV) survey of the OSA. The overall objective of the benthic survey was to provide planninglevel characterization of the geological (sediment size and type), geotechnical (density of bottom), and benthic (animal habitat) characteristics of potential offshore wind energy development areas. Based on the preliminary review of all MBES and SPI/PV survey results, all areas surveyed appear to be suitable for future offshore windfarm development with respect to surficial geology and benthic habitat resources. As such, seafloor characteristics were not a driving factor in identification of the Area for Consideration.

Potential Human Use Constraints

Fisheries. Commercial fishing is widespread throughout the OSA. Most of New York's commercial fishing fleet is located on the eastern side of the OSA and have home ports out of Montauk and Shinnecock. Vessels from these ports are generally smaller day boats that fish the eastern half of the OSA. Fishing intensity in this area is relatively high for both mobile and stationary gear. The eastern side of the OSA is also used by fishers from other states, including Rhode Island and Massachusetts, with catches made up of sea scallops, groundfish, and monkfish. The central portion of the OSA is the most heavily fished region in the OSA, especially for the mobile-gear fishery, such as the scallop fishery. Other fisheries in this zone include scup, black sea bass, summer flounder, monkfish, and long-fin squid.

The western portion of the OSA has the lowest relative use by both mobile and stationary gear, with limited fishing occurring in the farthest western portion, which was identified by fishers from various states as being the least fished area in the entire OSA. Based in part on feedback from the commercial fishing industry, the extension to Zone E was added for consideration as some within the industry stated that it presented the least potential for conflict. Additionally, the southern portion of Zone E includes the Mid-Atlantic Scallop Access Area, part of the scallop access rotational program. To reduce some of the potential for conflicts with

scallop fishing, this area within Zone E was removed from consideration. Finally, it is also generally believed that many of the fisheries targeted by the commercial fishing community are trending toward deeper waters farther offshore where cooler water temperatures can be found. As a result, nearer shore waters may present fewer conflicts in the future.

Marine Recreational Uses. A variety of marine recreational uses occur within the OSA and were studied in detail to understand how they may be impacted by future offshore wind development. Based on the geospatial data and literature review, five prevalent marine recreational use categories were identified: wildlife viewing (bird watching and whale watching), underwater activities, surface water activities, recreational boating, and cruise ship tourism. If sufficient data were available, each use category was assessed in terms of its spatial extent, frequency, seasonality, and relative demand. The wind farm activities with the greatest potential to result in impacts on marine recreational uses during the future development, construction, and operation of offshore wind energy facilities were identified through a review of environmental documentation of offshore wind farms in the U.S. and Europe. These include conflicts with wind farm vessel traffic during all three phases, displacement by construction activities, displacement by project, and public safety concerns. All risks to marine recreational uses were assessed to be low or moderate and did not present a substantive influence over identifying the Area for Consideration.

Archaeology and Cultural Heritage. Previous geophysical and geotechnical offshore surveys conducted along the Atlantic Outer Continental Shelf (OCS) have allowed researchers to pinpoint landforms that could have supported human habitation during the Paleo and Early Archaic Periods, when sea levels were much lower than today. These landforms may hold submerged resources associated with early indigenous hunting and gathering societies. To date, no areas or material remains associated with any indigenous societies have been identified within the OSA; however, future field studies would need to be performed by future offshore wind farm developers to determine whether remains are present. Submerged historic resources could include shipwrecks and their associated debris fields, planes, cable routes, and pipelines. Since the OSA overlays the historic maritime approaches to New York and New Jersey, additional unrecorded historical resources are likely to exist within the OSA, with the area nearest to shore being most sensitive. To date, the approximate locations of 135 shipwrecks have been identified within the OSA; nine historic submarine telecommunication cable routes that extended from Long Island to the Azores and Europe may also exist within the OSA.

A review was conducted of readily available historical maps, aerial photographs, and other public and private collections. Although archaeological and cultural resources potentially exist throughout the OSA, proper planning, surveying, and choosing the specific areas to locate each wind turbine can help ensure there is little to no impact on such resources during future offshore wind development in the OSA. As such, archaeology and cultural heritage did not present a substantive influence over identifying the Area for Consideration.

Cost. A variety of data were used to analyze the cost of constructing and operating offshore wind facilities within the OSA. Conditions such as water depth, wind speed, and distance to shore were used to model construction costs and project performance. Capital costs and operating costs were also based on industry data from existing European offshore wind facilities, as well as the Block Island Wind Farm project. Learning curves were developed for each cost component, reflecting an offshore wind supply chain that is expected to develop in the U.S. as the national industry grows in scale. A spatial analysis was prepared, calculating the relative cost of energy between locations within the OSA. Minimizing the cost of energy, and the resulting ratepayer impact, is a significant consideration in identifying WEAs. Analysis shows the northern end of Zone E would have the lowest overall cost of all of the Zones, followed by Zones C and D, which are nearly equal. As areas within the zones move farther from shore, the relative ranking of these three zones changes; however, the difference in cost between the three Zones C, D, and E is minimal (within 1% of each other). Zone B consistently presented a substantially higher cost (~10%) of development in comparison to other Zones.

Visual Impacts. Based on a Visual Impact study and consultations, it was determined that development of wind energy projects at a distance greater than 20 statute miles (17.4nm) from shore, rather than the initially considered 17.3 statute miles (15nm) used in the development of the Zones, would be most prudent. While even greater distances may significantly reduce the potential for visibility of turbines, setting a minimum distance of 20 miles is feasible for these sites, would not significantly impact cost or other important considerations, and would ensure no discernable or visible impacts on the casual viewer a vast majority of the time. As a result, the Area for Consideration was constrained to areas more than 20 statute miles from shore.

Determination of Area for Consideration

The resources and ocean uses described above are based upon the best currently available information. Upon consideration and discussion of all of these, the State determined that the Area for Consideration presents, on balance, the overall least potential conflict with ocean users, natural resources, infrastructure, and wildlife and the lowest relative risk to the responsible, cost-effective development of offshore wind energy. Specifically, the Area for Consideration consists of the northern and western portions of Zone E (including part of the extension) and a portion of Zone D. In addition to avoiding or balancing conflicts, these areas are spatially separated from the existing Statoil Lease Area, thereby minimizing the potential for turbine wake losses, and therefore energy losses, between the Statoil area and any new WEAs in the Area for Consideration is able to provide energy to the areas along the coast with the highest load and is also well situated for development using the ports and facilities in New York and its skilled workforce.

3.0 INDICATIVE WIND ENERGY AREAS

The Area for Consideration provided for BOEM's potential use in its Area Identification process is larger than required for New York's request for at least four new WEAs offshore of New York. Four Indicative WEAs in four example configurations are depicted on Figures 4, 5, 6, and 7 within the Area for Consideration, each capable of supporting at least 800 MW of future offshore wind development. No individual figure represents a "best-case" scenario or priority preference for potential leasing with regard to siting.

Four Indicative WEA configurations were drawn with the goal of minimizing costs, providing flexibility in transmission to Long Island and New York City, maximizing the potential for competitive bids between eventual lease holders, and making use of areas that are less used by commercial fishing and other ocean users. The Indicative WEAs are provided for illustrative purposes and may be shifted, reshaped, or both within the Area for Consideration. New York recommends that BOEM use these Indicative WEAs or similar example areas to elicit public comment, particularly from maritime, fishing, environmental, and offshore wind industry stakeholders. The subsequent BOEM process may result in alternate layouts and further analysis to fully understand concerns from the diverse stakeholders.

Figure 4. Indicative Wind Energy Areas – Configuration A.

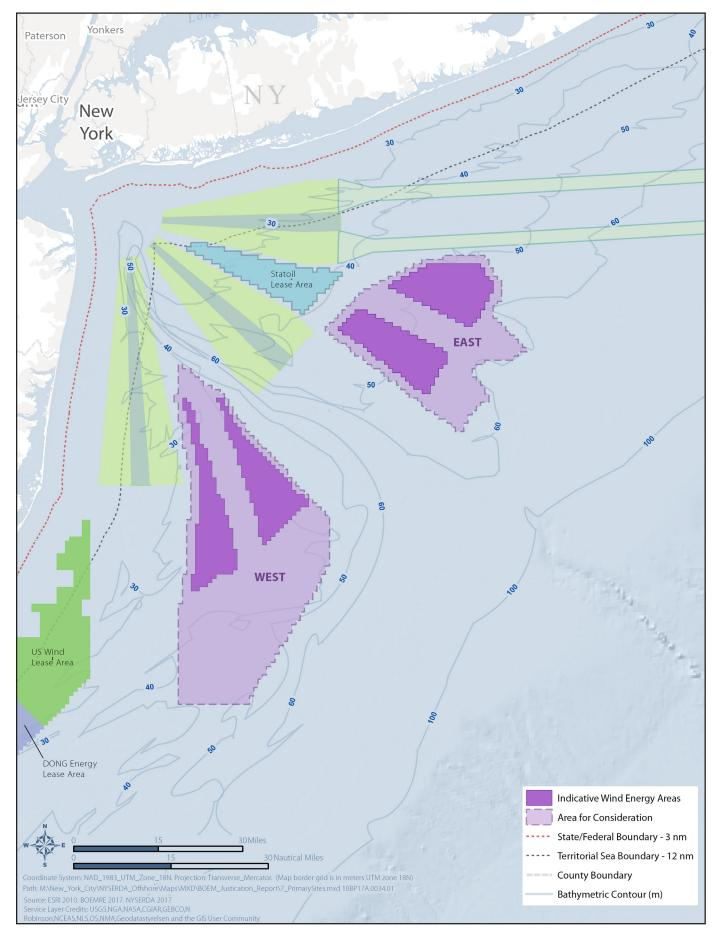


Figure 5. Indicative Wind Energy Areas – Configuration B.

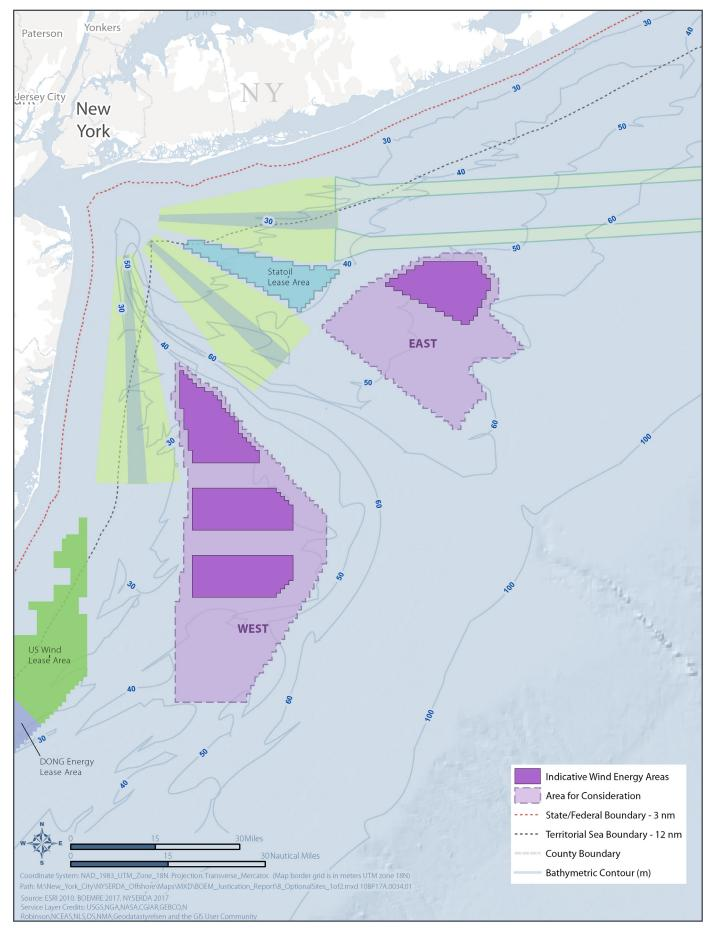


Figure 6. Indicative Wind Energy Areas – Configuration C.

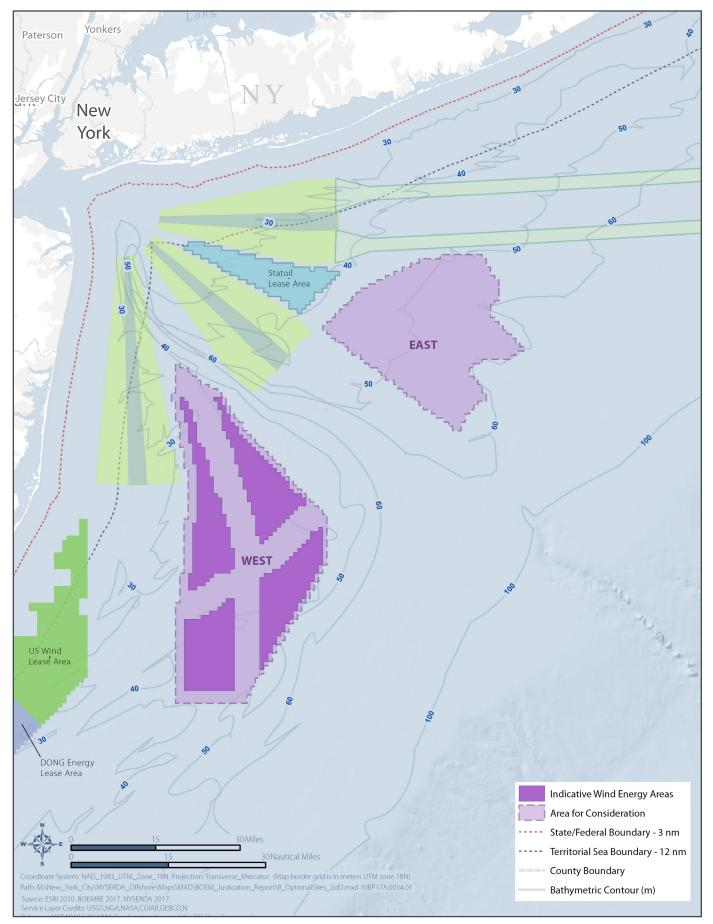
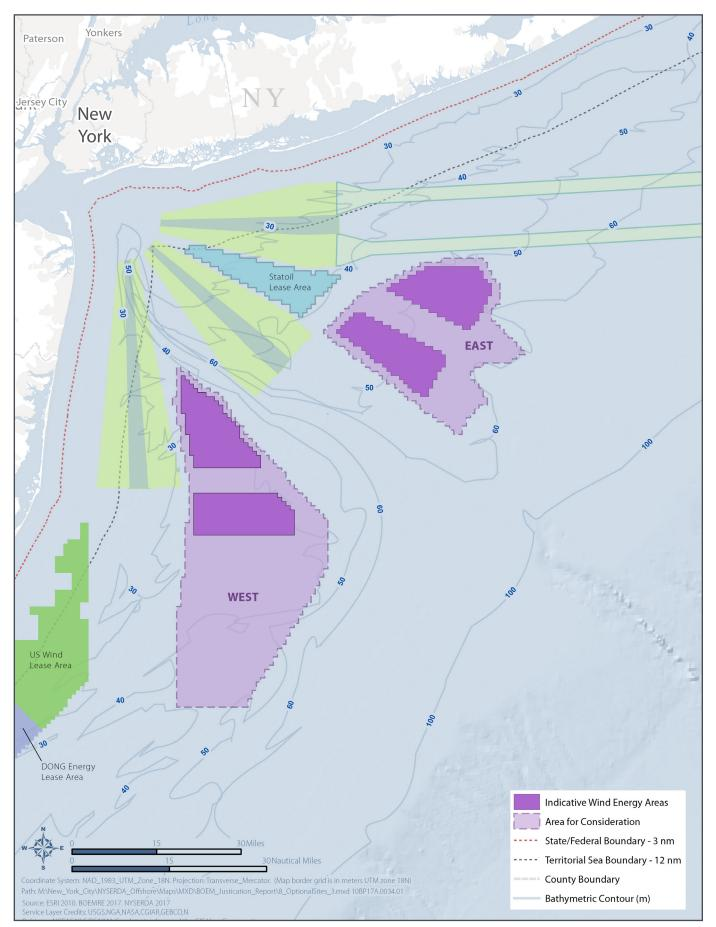


Figure 7. Indicative Wind Energy Areas – Configuration D.



When locating WEAs, the State recommends that BOEM consider the following, which are listed in alphabetical order:

- Competition between WEAs, reducing costs for New York ratepayers
- Energy output based on wake modeling
- Existing cables and pipelines
- Fishing
- Grid connection
- Levelized cost of energy based on wind speed, depth, distance from shore, and other factors
- Navigation

As shown, space between Indicative WEAs is included for vessel traffic, fishing, and other marine recreational uses, and to minimize turbine wake losses, and therefore energy losses, between projects in different Indicative WEAs. New York suggests that, unlike WEAs offshore of other states, spaces be included between new future WEAs offshore of New York. These inter-WEA spaces should be designed to minimize energy losses due to turbine wake effects among WEAs and provide for safe navigation. Although fishing can take place within offshore wind farms, inter-WEA spaces may also improve access to and use of specific fishing grounds.

A target area of 80,000 acres was used for each Indicative WEA. This area was selected after reviewing the turbine layouts of the latest and largest European offshore wind farms as they were considered to represent current industry best practice.³ While less area may ultimately be required, 80,000 acres appears to provide a sufficient margin for geophysical, oceanographic, and seabed constraints and options in offshore wind farm layouts such as larger than typical spacing for commercial fishing, avoidance of existing subsea cables, and minimization of wake effects.

³ The Forewind Creyke Beck C and Creyke Beck D wind farms, which, at 1,200 MW each, are the largest consented offshore wind farms to date in Europe and have a power density of 0.01 MW/acre. Such a figure was assumed for the Indicative WEAs.

4.0 GENERAL SCHEDULE OF PROPOSED ACTIVITIES

New York State foresees an indicative development and construction schedule to achieve the State's goal of 2,400 MW of offshore wind by 2030 as depicted in Figure 8.

Several factors can affect this schedule, including the amount of time needed to identify the requested new WEAs and award leases, the political and regulatory dynamics at the state and federal levels, as well as permitting and supply chain lead times, activity durations and constraints, and broader economic conditions.

Generally, the schedule of activities follows the sequence below. Some of these activities are within BOEM's responsibility, others the purview of New York State, and others solely up to the individual leaseholders.

Leasing

This phase of development commences publicly when a Call for Information and Nominations is issued by BOEM using the Area for Consideration proposed by New York State or other area and ends with executed leases. BOEM's leasing process includes a stakeholder comment period, a Proposed Sale Notice, submission of bidder qualifications, a Final Sale Notice, and a lease auction resulting in a lease award execution. This leasing phase should take 1–2 years.

Offtake

A parallel process to consider the most cost-effective way to integrate offshore wind into New York's Clean Energy Standard will be initiated at the New York State Public Service Commission by NYSERDA in 2017. Because of New York's goal of 2,400 MW by 2030 and the timeline required for BOEM to award new leases offshore New York, the State expects that there will be multiple, competitive offtake procurements spread over a number of years. New York's objective is to commence offshore wind solicitations in late 2018 or early 2019 and expects that the early solicitation(s) may result in offtake agreements awarded to projects within pre-existing Lease Areas rather than those identified through the proposal described herein.

Project-specific activities

The primary factors that influence the schedule of individual projects are the timing of site control, the period after site control before offtake proposal, and the time required to file with BOEM and receive approval of a Construction and Operations Plan (COP).

New York State expects that BOEM will execute at least four new leases, each capable of supporting at least 800 MW. Once site control is obtained, developers have 5 years to submit a COP, which must be preceded by significant development expense. Therefore, the primary differentiator among projects built in newly leased areas is the amount of time between offtake award and COP submission.

Figure 8. Indicative Schedule for Developing 2,400 MW by 2030.

| C | Years Quarters | 2017 1 2 3 4 | 2019 1 2 3 4 | | | 2024 1 2 3 4 | 2025 1 2 3 4 | 2026 1 2 3 4 | 2027 1 2 3 4 | 2028 1 2 3 4 | 2029 1 2 3 4 | 2030 1 2 3 4 |
|--|--------------------------|------------------------|------------------------|--|--|------------------------|------------------------|------------------------|------------------------|------------------------|------------------------|------------------------|
| SOUTH FORK PROJECT - 90 MW Development and Construction | | | | | | | | | | | | |
| PROJECT 1 - 310 MW* Offtake RFP Issued through Contract Ex Permitting – Preliminary Term Permitting – Site Assessment Term Contracting and Financing FID Construction COD | xecution | | | | | | | | | | | |
| BOEM PROCESS – LEASING OF FOUR W Call for Info and Nominations through Lease Awards | WEAs | | | | | | | | | | | |
| PROJECT 2 - 400 MW* Offtake RFP Issued through Contract Ex Permitting – Preliminary Term Permitting – Site Assessment Term Contracting and Financing FID Construction COD | xecution | | | | | | | | | | | |
| PROJECT 3 - 400 MW* Offtake RFP Issued through Contract Ex Permitting – Preliminary Term Permitting – Site Assessment Term Contracting and Financing FID Construction COD | xecution | | | | | | | | | | | |
| PROJECT 4 - 400 MW* Offtake RFP Issued through Contract Ex Permitting – Preliminary Term Permitting – Site Assessment Term Contracting and Financing FID Construction COD | xecution | | - | | | | | | | | | |
| PROJECT 5 - 400 MW* Offtake RFP Issued through Contract Ex Permitting – Preliminary Term Permitting – Site Assessment Term Contracting and Financing FID Construction COD | xecution | | | | | | | | | | | |
| PROJECT 6 - 400 MW* Offtake RFP Issued through Contract Ex Permitting – Preliminary Term Permitting – Site Assessment Term Contracting and Financing FID Construction COD | xecution | | | | | | | | | | | |

*The project capacities and dates provided for individual line items within this schedule are indicative and subject to change

Permitting and development

This project phase begins when a developer obtains development rights to an area through a competitive auction. Developers must meet several milestones to receive approvals of plans and major permits (e.g., a Site Assessment Plan (SAP) and COP) and must receive approvals from a variety of relevant regulatory agencies proceeding with construction. This phase ends when the project sponsor reaches Final Investment Decision (FID, and has executed contracts for construction and operations work; generally, projects must secure fixed revenue contracts and other economic incentives to be financially viable.

This phase also includes project engineering, contracting, and financing, all of which are needed prior to FID and construction. The permitting and development period is estimated to last between five and seven years, but may be shorter or longer under certain circumstances.

Construction

The construction phase starts once contractors receive the Notice to Proceed, at or around the same time as FID, and ends on the Commercial Operations Date (COD) when the project has been connected to the power grid and the turbines fully commissioned. The actual construction of a 400 MW offshore wind farm is estimated to take approximately two years.

Operations

The operations phase commences when a project has been connected to the power grid and all units are fully commissioned; and COD has been achieved.

The operations period is estimated to be between 20 and 25 years.

Decommissioning

The decommissioning phase starts when the project has begun a formal process to decommission and stops feeding power to the grid and ends when the area has been restored and lease payments are no longer being made, or if the wind farm has been repowered.

5.0 GENERAL DESCRIPTION OF OBJECTIVES AND FACILITIES

5.1 OBJECTIVES

The Area for Consideration has been selected in light of the characteristics of the projects that may ultimately be built within them.

The identified Indicative WEAs are each able to accommodate up to 800 MW. Therefore, each Indicative WEA could be developed as a single 800 MW project, an 800 MW project developed in two 400 MW phases, or two or more 400 MW or smaller projects. To meet New York's goal of 2,400 MW of offshore wind capacity, a total of 160 to 300 turbines between 8 and 15 MW each will need to be installed.

Each project would have its own offshore substation and export cable circuit(s) to shore, so there would be from three to six offshore substations (and export cable circuits), depending on the capacity awarded in each offtake solicitation. The minimum distance between projects would be determined by BOEM by its defining of the new WEAs. Developers, in consultation with stakeholders and in accordance with any siting requirements included in the terms of an offtake agreement, would choose the best spacing and layout of turbines and other components. Regardless of the locations of WEAs and potential projects within them, offshore wind farm infrastructure would be deliberately spread out so that turbines do not experience energy losses caused by the wake effects of other turbines. This in turn would allow ample room within wind farms for safe navigation and fishing access and use.

These WEAs and subsequent project development activities would be subject to a lengthy review and permitting process, involving input from a variety of stakeholders before projects are granted approval for construction and operations.

5.2 OFFSHORE PRODUCTION FACILITIES AND SUBSTATIONS

Overview of existing turbine technology

Depending on the timing of project construction, New York expects that wind farms built offshore the state would use existing or future horizontal-axis turbine technology.

To assess the impacts that changes to offshore wind turbine sizes and rated capacities would have on project designs until 2030, the evolution of Wind Turbine Generators (WTG) dimensions to date was studied and extrapolated to estimate the size of turbines through a commercial operation date of 2030. The assumed size of turbines over time is provided in Table 2.

Table 2. Wind Turbine Size Estimate Through 2030

| Commercial Operation Date | 2018 | 2022 | 2026 | 2030 |
|------------------------------|-------|-------|-------|-------|
| MW | 8 | 10 | 12 | 15 |
| Rotor (m) | 164.0 | 177.0 | 194.0 | 217.0 |
| Tip Height (m) | 187.0 | 202.0 | 222.0 | 247.0 |
| Hub Height (m) | 105.0 | 113.5 | 125.0 | 138.5 |
| Water to blade clearance (m) | 23.0 | 25.0 | 28.0 | 30.0 |
| Rotor/Gap ratio | 0.14 | 0.14 | 0.14 | 0.14 |

The above analysis provides a forecast for the rated capacities of commercially available offshore wind turbines over time, but the number of turbines to be installed in support of New York's goal of 2,400 MW depends on actual commercial availability at the time of each project's financing. Developers would be responsible for choosing the size and manufacturer of wind turbines to be used in their projects, a decision that is subject to a variety of other factors, including supply chain availability, performance characteristics of the machines, and other commercial terms and conditions.

Overview of existing substation technology.

New York expects that the wind farms would be built using existing offshore substation technology consisting of a topside (containing step-up transformers and other electrical components) installed on a fixed-bottom foundation structure. Each project's topside would connect to multiple "strings" of array cables and transform the electricity collected to a higher voltage before transmitting it to shore via one or more export cables. It is also expected that each project would have its own offshore substation and export cable circuit(s), and that projects may make use of emerging technologies such as offshore transmission modules, which would combine a turbine and a substation on a single fixed-bottom structure.

Overview of existing foundation technology

Projects would use conventional fixed-bottom foundation technology to support the towers and turbines. Potential fixed-bottom foundations designs include monopiles, jackets, suction bucket, and gravity based. Some foundation types, such as monopiles, may require some form of scour protection. The specific design used would be determined by the developer based on geophysical conditions, environmental constraints, supply chain availability, and other factors.

While new floating foundation technologies are being developed and deployed in waters deeper than 60 meters, these technologies have yet to be commercially proven (beyond prototype and pilot projects). However, if floating technologies achieve commercial viability in the near future and provide cost savings and deployment advantages, they may also be used to achieve the State's goals. See Appendix C for a full discussion of this topic.

5.3 POWER TRANSMISSION AND GRID CONNECTION

Overview of power cables

Array cables

New York expects that wind farms built offshore of the state would use conventional array cable technology, with cables buried by jet plow to a reasonable depth based on the risk of damage that exists at each location and the requirements of any permits. Each project would contain multiple strings of array cables connected to one or more offshore substations. The locations of array cable strings and specific design of the array cable would be the developer's responsibility. While the Area for Consideration was selected, in part, to minimize interactions with pre-existing submarine cables and pipelines, cable layouts for individual projects may require one or more cable/pipeline crossings and the use of concrete mattresses to protect cables at crossing locations. Developers would need to consult with existing infrastructure owners to determine appropriate cable/pipeline proximity and crossing criteria.

Export cables

As with the array cables installation described above, wind farms built offshore of the State would be expected to use conventional export cable technology, with cables buried by jet plow to a reasonable depth based on the risk of damage that exists at each location and the requirements of any permits. The locations of export cable circuits and specific design of the export cable would be the developer's responsibility. Export cable routes between projects and their landfall points may require one or more cable or pipeline crossings and the use of concrete mattresses to protect cables at crossing locations. Developers would need to consult with existing infrastructure owners to determine appropriate cable/pipeline proximity and crossing criteria.

All portions of the Area for Consideration can be connected to both New York City and Long Island substations with a high-voltage alternating current (HVAC) transmission system. Projects in areas farthest from shore within the RAC (beyond 71 statute miles [62nm]), such as the southern end of the West area, would likely require HVAC transmission solutions that include offshore reactive compensation stations located approximately halfway to shore. Long Island substations can connect to a larger portion of the RAC with a traditional HVAC transmission system than those in New York City.

Horizontal directional drilling and other typical landfall procedures

It is expected that offshore wind farms built offshore of New York would use conventional methods of landing export cables, such as performing horizontal directional drilling (HDD) between a nearshore cofferdam and a landfall transition vault where the export cable is spliced with the upland transmission cable. This would be done to minimize environmental impacts and disruption to beaches and the shoreline. The determination of an appropriate landfall point would be the developer's responsibility following consultation with regulating federal, state, and local agencies.

Existing substations

As part of the Master Plan, an analysis of integrating 2,400 MW of offshore wind at connection points in load Zones J (New York City) and K (Long Island) is currently being conducted. Generally, there are more substations in the western portion of Long Island and New York City where the demand for electricity is greater. The determination of an appropriate connection point, and upland transmission cable route between landfall point and injection point will be the developer's responsibility following consultation with regulating federal, state, and local agencies.

5.4 ONSHORE SUPPORT FACILITIES AND STAGING AREAS

New York State has exceptional port and manufacturing facilities and a highly skilled workforce and thus is well suited for offshore wind development.

Ports and Facilities

New York State expects that offshore wind farms built to achieve the State's 2,400 MW goal can be built using ports and waterfront facilities within New York State, based on the findings of a Port Study conducted as part of the Master Plan. The Port Study reviewed the technical requirements for all aspects of offshore wind farm development, including component manufacturing, staging, construction, and operations, and compared them against the specifications of existing facilities in New York Harbor, around Long Island, and up the Hudson River.

Supply Chain

A Supply Chain study that evaluated the potential of New York companies and workers with respect to the offshore wind supply chain found that the State has a variety of manufacturing capabilities, facilities, and resources well suited for the required component manufacturing and construction. New York State's skilled labor force can be mobilized in a variety of areas to support offshore wind development. As part of the Master Plan, jobs studies were conducted to evaluate the potential for New York workers to participate in offshore wind farm component manufacturing, construction, operations, and maintenance and to inform a coordinated state-wide collaborative effort to ensure that New York's workforce and manufacturers are best prepared for offshore wind development.

6.0 RENEWABLE ENERGY AND ENVIRONMENTAL CONDITIONS

NYSERDA has conducted a number of studies to provide information related to a variety of environmental, social, economic, regulatory, and infrastructure-related issues implicated in planning for future offshore wind energy development off the coast of New York State. The studies assessed an area comprising a 16,740-square-mile area of the ocean and adjacent areas, from the south shore of Long Island and New York City to the continental shelf break (the OSA).

These studies provide current information about potential environmental and social sensitivities, economic and practical considerations, and regulatory requirements associated with any future offshore wind energy development in the identified Area for Consideration.

A list of references for the studies is provided in Appendix D.

6.1 ARCHAEOLOGY AND CULTURAL HERITAGE

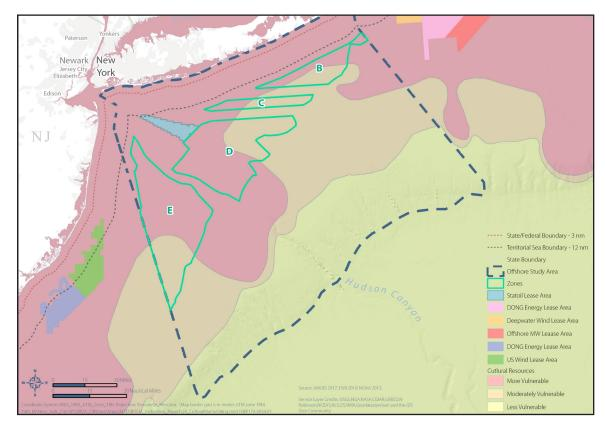
Cultural resources within and adjacent to the OSA are grouped in four categories: submerged resources associated with indigenous people, submerged historic resources, onshore/nearshore resources, and Traditional Cultural Properties (TCPs). Previous geophysical and geotechnical offshore surveys conducted along the Atlantic OCS have allowed researchers to pinpoint landforms that could have supported human habitation during the Paleo and Early Archaic Periods, when sea levels were much lower than today, and which may hold submerged resources associated with indigenous people have been identified within the OSA; however future field studies would need to be performed by future offshore wind farm developers to determine whether remains are present. Future geophysical and geotechnical surveys associated with wind farm development would include geomorphological and geoarchaeological assessments of the submerged landscape on the OCS and perhaps would provide further insight into the settlement patterns of the earliest inhabitants of North America.

Submerged historic resources could include shipwrecks and their associated debris fields, planes, cable routes, and pipelines. Since the OSA overlays the historic maritime approaches to New York and New Jersey, additional unrecorded historical resources are likely to exist within the OSA, with the area nearest to shore being most sensitive. To date, the approximate locations of 135 shipwrecks have been identified within the OSA; nine historic submarine telecommunication cable routes that extended from Long Island to the Azores and Europe may also exist within the OSA.

Current data have revealed 106 archaeological areas and sensitivity zones within the study area. Of these, 34 are associated with contexts related to indigenous people and 67 are associated within historical contexts, four of which are beached shipwrecks. Six archaeological areas have been listed on the NRHP, and five areas are currently considered eligible for listing. In regards to historic architectural resources listed on the NRHP, 32 resources were identified, including 12 historic districts and 20 individual resources. Figure 9 illustrates the cultural and archaeological resources described above that are known to occur within and adjacent to the OSA.

To date, no TCPs that are listed on the NRHP or that are considered eligible for listing have been identified within the study area. Subsequent consultations with the Shinnecock and Unkechaug Nations could provide further insight into eligible TCPs such as ceremonial and sacred areas located adjacent to the OSA.

Figure 9. Cultural and Archaeological Resources.



6.2 AVIATION AND RADAR

There are 26 airports within 50 miles of the OSA, including a mix of commercial, reliever, and general aviation airports. The major facilities (commercial and reliever) include John F. Kennedy International Airport, LaGuardia Airport, Newark Liberty International Airport, Philadelphia International Airport, Farmingdale Republic Airport, Long Island MacArthur Airport, and Atlantic City International Airport.

The DOD manages numerous air bases throughout the U.S. and abroad that typically function with high air traffic volumes related to training and operational missions taking place. Francis S. Gabreski Air National Guard Base is co-located on Francis S. Gabreski Airport, a general aviation airport approximately 20 miles north of the nearest OSA boundary, and is the closest facility to the OSA with military flight operations. The closest dedicated military air base is Joint Base McGuire–Dix–Lakehurst located 18 miles southeast of Trenton, New Jersey and approximately 45 miles from the western OSA boundary.

Aircraft at United States Coast Guard (USCG) stations are used for maritime safety, homeland security, national defense, and environmental protection purposes. The USCG's 1st District Headquarters in Boston is responsible for the region encompassing northern New Jersey, New York, Connecticut, Rhode Island, Massachusetts, New Hampshire, Vermont, and Maine. The 1st District units include USCG Air Station Cape Cod, which is located at Joint Base Cape Cod and is the main USCG aviation facility in the northeast. USCG Air Station Cape Cod operates both helicopter and fixed-wing aircraft for various missions such as ocean search and rescue and homeland security. The USCG's 5th District operates a sector field office at Air Station Atlantic City, which is located at the William J. Hughes FAA Technical Center at the Atlantic City International Airport, New Jersey.

Areas of controlled and uncontrolled airspace are classified as special use areas. Aircraft operations within the special use areas are deemed hazardous to civil aircraft using the area and, as a result, operations must be confined and civil aircraft use in the area may be restricted or limited. Special use areas overlying the OSA include warning areas, military training routes, military operations areas, alert areas, prohibited areas, restricted areas, and aerial refueling routes.

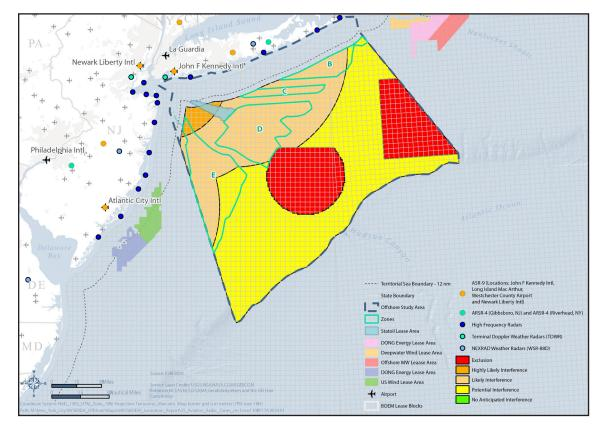
An ASR-11 is located at Wrightstown-McGuire AFB in Wrightstown, New Jersey. ASR-9s and ASR-11s are airport surveillance radars with ranges of approximately 60nm that display weather and aircraft simultaneously. LaGuardia Airport uses the ASR-9 onsite at John F. Kennedy Airport. Additional aviation radars relevant to the OSA include long-range Air Route Surveillance Radars (ARSR-4), which are located in Riverhead, New York, and Gibbsboro, New Jersey.

A Terminal Doppler Weather Radar (TDWR) is located in Brooklyn, New York, and on-site at Linden Airport in New Jersey (Bock 2017). The nearest next-generation radar (NEXRAD) is located in Brookhaven, Connecticut; however, the OSA is outside the NOAA's consultation/screening zones. The 37-mile impact zone of the TDWR located in Brooklyn overlaps the northwest corner of the OSA. Twenty high-frequency coastal radar sites are located adjacent to the OSA and are presented in Table 3. Figure 10 illustrates areas of potential interference to aviation and radar systems in the OSA.

| Name/Location | Average Range | Maximum Range | Affiliation |
|--|---------------|---------------|--|
| Amagansett, NY (AMAG) | 200 km | 200 km | Rutgers University |
| Bradley Beach, NJ (BRAD) | 90 km | 200 km | Rutgers University |
| Brigantine, NJ (BRIG) | 175 km | 200 km | Rutgers University |
| Brant Beach, NJ (BRNT) | 82 km | 200 km | Rutgers University |
| Hempstead, NY (HEMP) | 200 km | 200 km | Rutgers University |
| Sandy Hook, NY (HOOK) | 200 km | 200 km | Rutgers University |
| Loveladies, NY (LOVE) | 200 km | 200 km | Rutgers University |
| Moriches, NY (MRCH) | 200 km | 200 km | Rutgers University |
| Martha's Vineyard, MA (MVCO) | 200 km | 200 km | Rutgers University |
| Nantucket Island, MA (NANT) | 200 km | 200 km | Rutgers University |
| Old Bridge Waterfront Park, NJ (OLDB) | 30 km | 200 km | Rutgers University |
| Port Monmouth, NJ (PORT) | 20 km | 200 km | Rutgers University |
| Strathmere, NJ (RATH) | 90 km | 200 km | Rutgers University |
| Sea Bright, NJ (SEAB) | 90 km | 200 km | Rutgers University |
| Seaside Park, NJ (SPRK) | 90 km | 200 km | Rutgers University |
| Staten Island, NY (SILD) | 30 km | 200 km | Staten Island Technical School |
| Nauset, MA (NAUS) | 175 km | 200 km | University of Massachusetts Dartmouth |
| Block Island, RI (BISL) | 42 km | 200 km | University of Massachusetts Dartmouth |
| Montauk, NY (MNTK) | 42 km | 200 km | University of Rhode Island |
| Long Point Wildlife Refuge, MA (LPWR) | 95 km | 200 km | Woods Hole Oceanographic Institution |

Table 3. NOAA's IOOS Program High-Frequency Coastal Radar Sites Adjacent to the OSA

Figure 10. Potential Aviation and Radar Interference Prediction.



6.3 BENTHIC ENVIRONMENT

Physical and biological characterization of the seafloor is a critical path for future offshore wind development in the OSA. Based on a two-phase MBES and SPI/PV imaging survey that serves to provide planning-level characterization of the geological (sediment size and type), geotechnical (density of bottom), and benthic (animal habitat) characteristics, a total of 51 planned track lines, spaced 1.9 nm (3.5 km) apart, were surveyed within four previously defined survey zones. An additional 1,051 nm of MBES data were collected during transit between survey zones and SPI/PV stations (Figure 11).

No sensitive benthic habitats were observed in either the acoustic or optical data (hard bottom with attached epifauna or epiflora). Based on the preliminary review of all MBES and SPI/PV data collected, all areas surveyed appear to be suitable for offshore windfarm development with respect to surficial geology and benthic habitat resources.

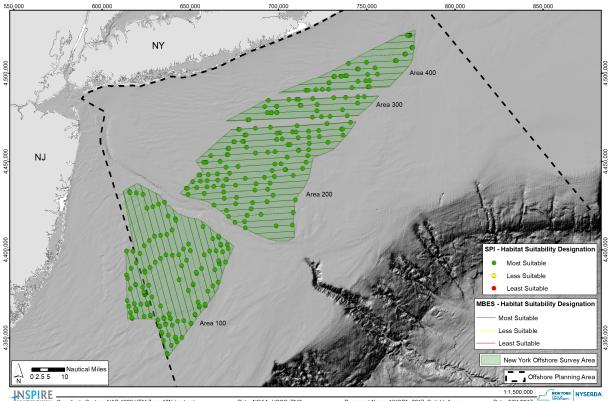


Figure 11. Benthic Habitat Suitability

TENVIRONMENTAL Coordinate System: NAD 1983 UTM Zone 18N (meters) Data: NOAA, USGS, TNC Document Name: NYOPA_2017_SuitableAreas Date: 8/21/2017

6.4 BIRDS AND BATS

Approximately 39 regularly documented bird species are known to occur within OSA annually. While birds may occur anywhere in the OSA, data indicate that overall bird use is greatest in three core areas of the OSA: shallower waters along the northern and northwestern boundaries of the OSA, the Hudson Shelf Valley, and the continental shelf break (Figure 12). Regularly occurring species are generally concentrated in one or more of these core areas. For example, Surf Scoters' (and waterfowl in general) use of the OSA is generally concentrated in shallow waters in the northern OSA and the shallower portions of the Hudson Canyon. Conversely, Wilson's Storm-Petrels (and pelagic birds in general) are most commonly observed near the continental shelf breaks. No ESA- or state-listed species regularly occur within the OSA; however, on-going studies of rufa Red Knots (*Calidris canutus rufa*), Roseate Terns (*Sterna dougallii*), Common Terns (*Sterna hirundo*), Piping Plovers (*Charadrius melodus*), and northern long-eared bats (*Myotis septentrionalis*) in offshore waters (BOEM 2017a) may provide insight on these species' use of the OSA in the future.

There are insufficient data to identify higher use areas for bats in the OSA; based on the data available (Stantec 2016), bat occurrence in offshore waters in general appears to be relatively low and concentrated during migratory periods.

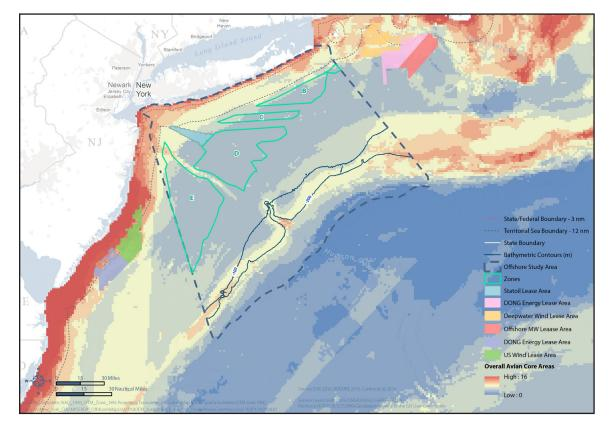


Figure 12. Avian Use Areas.

6.5 ENVIRONMENTAL SENSITIVITY MAPPING

Existing seasonal and spatial data were used to assess relative potential risk and examine the sensitivity of marine resources to potential stressors during the three phases of offshore wind development (i.e., preconstruction, construction, and post-construction). The marine resources, or receptors, include marine mammals, sea turtles, fish, and birds. Sensitivity was evaluated within relative risk matrices to differentiate relative risks and facilitate future decision-making. These risk matrices used defined criteria to assign risk scores of 1 through 5 to the receptor groups for each potential stressor. This assessment process considered the probability of impact from an identified stressor and the vulnerability of the receptor group to the potential stressor. Weight values of 1 through 5 were determined for receptor groups for each phase of offshore wind development based on the risk assessment, regulatory context, permitting requirements, BOEM recommendations, seasonality, and other additional factors.

After preliminary evaluation, the Linear Weighted Model (Weighted Sum method) was used and included comprehensive data sets that represented relative occurrence and temporal trends of the receptor groups within the OSA. This selection of input data was informed by concurrent studies.

The mapping outputs identify areas with the lowest potential risk for biological impact in the OSA (Figure 13). The output maps displayed seasonal sensitivity shifts for all receptor groups. Sensitivity was lower throughout the OSA during the fall and higher during the spring. Sensitivity was also consistently greater along the continental shelf slope and Hudson Canyon.

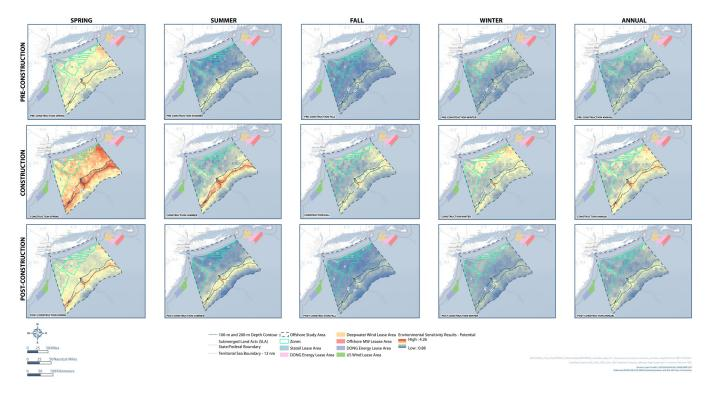


Figure 13. Environmental Sensitivity by Season and Development Stage.

6.6 FISH AND FISHERIES

Eight fishery-dependent surveys, three research set aside programs, and one aerial survey overlap with the OSA. The OSA lies within designated offshore EFH for 47 species in the Atlantic Ocean, and 16 of these species have designated EFH for every life stage (Table 4). Additionally, within the OSA are two fish species that are protected under the ESA, one that is a candidate for listing, and one that is proposed for listing under the ESA (Table 5). There are also nine species of special concern listed by NOAA Fisheries, including Atlantic bluefin tuna (*Thunnus thynnus*), dusky shark (*Carcharhinus obscurus*), sand tiger shark (*Carcharias Taurus*), cusk, porbeagle shark (*Lamna nasus*), river herring species, thorny skate (*Amblyraja radiata*), rainbow smelt (*Osmerus mordax*), and Atlantic wolfish (*Anarhichas lupus*). There are no sensitive habitats within the OSA, as it does not encompass any seagrass beds, coral reefs, nurseries, sanctuaries, national marine sanctuaries, or national estuarine research reserves.

 Table 4. Fish with Essential Fish Habitat within Offshore Study Area

 Sources: NOAA Fisheries n.d.º; NOAA Fisheries GARFO n.d.[a], n.d.[b]; Page et al. 2013

| Species | |
|---|---|
| Surf clam (<i>Spisula solidissima</i>) | *Offshore hake (Merluccius albidus) |
| Ocean quahog (Artica islandica) | Pollock (Pollachius virens) |
| Atlantic sea scallop (Placopecten magellanicus) | Red hake (Urophycis chuss) |
| Red crab (Chaceon quinquedens) | *Atlantic cod (Gadus morhua) |
| Long-finned squid (Loligo pealeii) | Haddock (Melanogrammus aeglefinus) |
| *Short-finned squid (Illex illecebrosus) | Whiting (Merluccius bilinearis) |
| White shark (Carcharodon carcharias) | *Offshore hake (Merluccius albidus) |
| Shortfin mako shark (Isurus oxyrinchus) | Pollock (Pollachius virens) |
| *Sand tiger shark (Carcharias taurus) | Monkfish (Lophius americanus) |
| Common thresher shark (Alopias vulpinus) | Black sea bass (Centropristis striata) |
| Basking shark (Cetorhinus maximus) | Bluefish (Pomatomus saltatrix) |
| Porbeagle shark (<i>Lamna nasus</i>) | Cobia (Rachycentron canadum) |
| Dusky shark (Carcharhinus obscurus) | Scup (Stenotomus chrysops) |
| Sandbar shark (Carcharhinus plumbeus) | Ocean pout (Macrozoarces americanus) |
| Tiger shark (Galeocerdo cuvieri) | Atlantic mackerel (Scomber scombrus) |
| Blue shark (<i>Prionace glauca</i>) | King mackerel (Scomberomorus cavalla) |
| Scalloped hammerhead shark (Sphyrna lewini) | Spanish mackerel (Scomberomorus maculatus) |
| Smooth dogfish (Mustelus canis) | Albacore (Thunnus alalunga) |
| Spiny dogfish (Squalus acanthias) | Yellowfin tuna (Thunnus albacares) |
| Little skate (<i>Raja erinacea</i>) | Bluefin tuna (<i>Thunnus thynnus</i>) |
| Rosette skate (<i>Leucoraja garmani</i>) | Skipjack tuna (Katsuwonus pelamis) |
| Winter skate (<i>Leucoraja ocellata</i>) | Atlantic butterfish (Peprilus triacanthus) |
| Clearnose skate (<i>Raja eglanteria</i>) | Swordfish (Xiphias gladius) |
| Atlantic sea herring (Clupea harengus) | Windowpane flounder (Scophthalmus aquosus) |
| *Atlantic salmon (<i>Salmo salar</i>) | Summer flounder (Paralichthys dentatus) |
| Red hake (Urophycis chuss) | Witch flounder (Glyptocephalus cynoglossus) |
| *Atlantic cod (Gadus morhua) | *American plaice (Hippoglossoides platessoides) |
| Haddock (Melanogrammus aeglefinus) | Yellowtail flounder (Limanda ferruginea) |
| Whiting (Merluccius bilinearis) | Winter flounder (Pseudopleuronectes americanus) |
| Notes: | |

Notes:

a. Area of analysis includes 39 distinct 10-minute square grids within the following latitudes and longitudes that comprise the four corners of the OSA:
 • 38.436363, -73.125475
 • 39.757354, -70.568939
 • 40.907352, -71.604009
 • 40.004856, -73.725339
 * Species was found in two or fewer grid squares and thus is less likely to be found within the OSA.

Table 5. NOAA Fisheries Protected, Candidate, and Proposed Species under the Endangered Species Act Sources: NOAA Fisheries 2017b, 2017c

| Species | Status | Likely Presence within Offshore Study Area |
|---|------------------|--|
| Atlantic sturgeon (Acipenser oxyrinchus oxyrinchus) | E/Tª | No |
| Scalloped hammerhead shark (Sphyrna lewini) | E/T ^b | Yes |
| Cusk (Brosme brosme) | С | Yes |
| Oceanic whitetip shark (Carcharhinus logimanus) | Р | Yes |

Note:

a The Atlantic sturgeon has five Distinct Population Segments (DPS). The New York Bight, Chesapeake Bay, Carolina, and South Atlantic DPS are Endangered; the Gulf of Maine DPS is Threatened.

Key:

C = candidate for listing

E = endangered

P = proposed for listing

T = threatened

Available commercial, recreational, and for-hire fishery information was reviewed to determine what is known about the fisheries in the OSA, including the spatial use of the area, the species fished, the common vessel and gear types, and a general understanding of the industry dynamics and relative revenue in the region. The OSA also contains fishing grounds for fishing boats landing in New York, New Jersey, Rhode Island, Massachusetts, and elsewhere, including major fishing ports such as Cape May, New Jersey; Point Judith, Rhode Island; and New Bedford, Massachusetts. These vessels target a variety of species, such as scallops, squid, flounders, skates, herring, and clams, and use a variety of fishing gear, including rod and reel, longlines, gillnets, seines, beam trawls, otter trawls, paired midwater and bottom trawls, spears, pots and traps, and dredges. Additionally, over 50 publicly available maps were reviewed to help determine how different fisheries and fishing gear types utilize the OSA and how this data can best be interpreted for preliminary master planning efforts. Figures 14 through 21 provide a summary of the analyzed data that describe the presence, distribution, and use patterns of fish and fisheries in the OSA.

b The scalloped hammerhead shark has four DPS. The Eastern Atlantic DPS and Eastern Pacific DPS are Endangered; the Central and Southwest Atlantic DPS and Indo-West Pacific DPS are Threatened.

Figure 14. Fish Core Biomass.

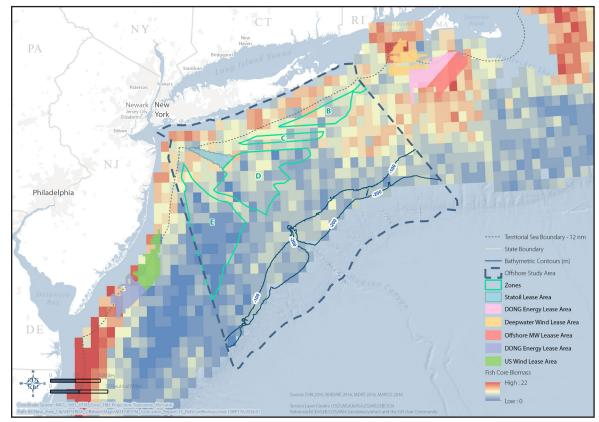


Figure 15. Essential Fish Habitat.

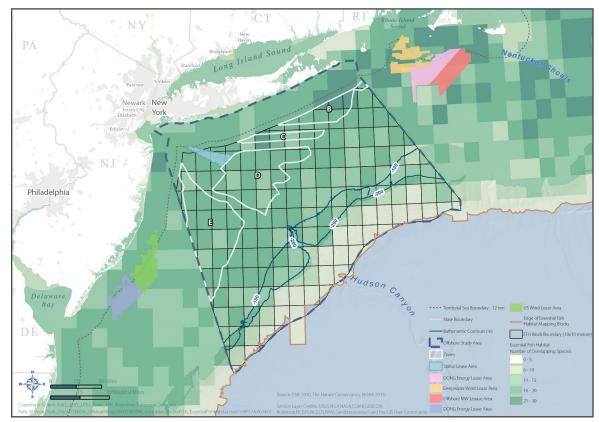


Figure 16. Vessel Monitoring Data for Major Fisheries.

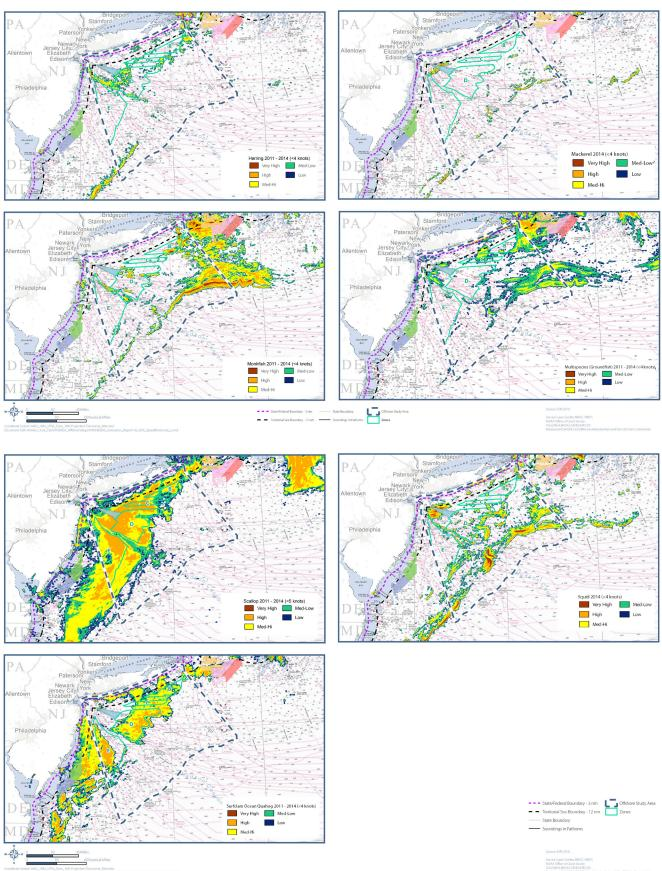


Figure 17. NOAA Fishing Observer Data.

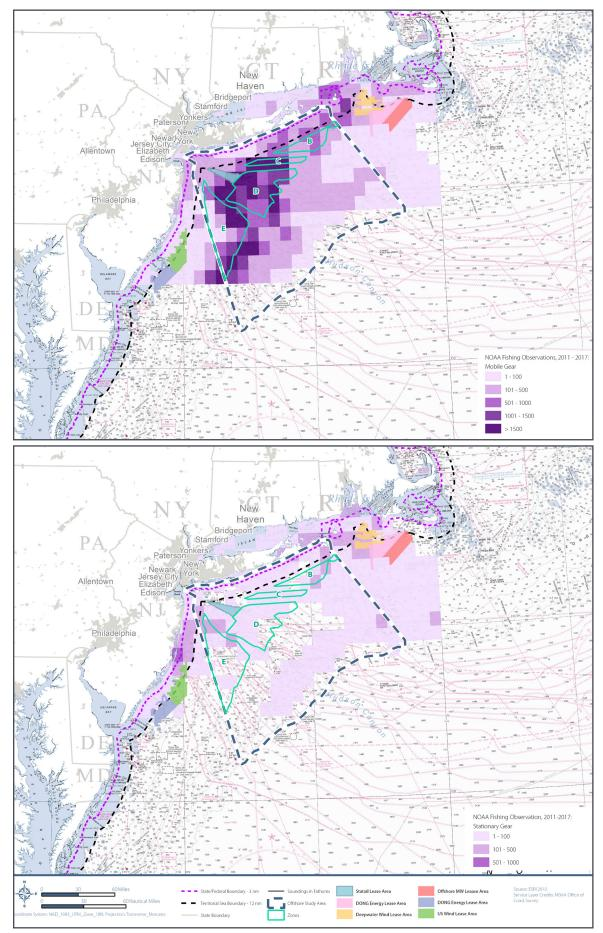


Figure 18. Stakeholder-provided Fishing Data.

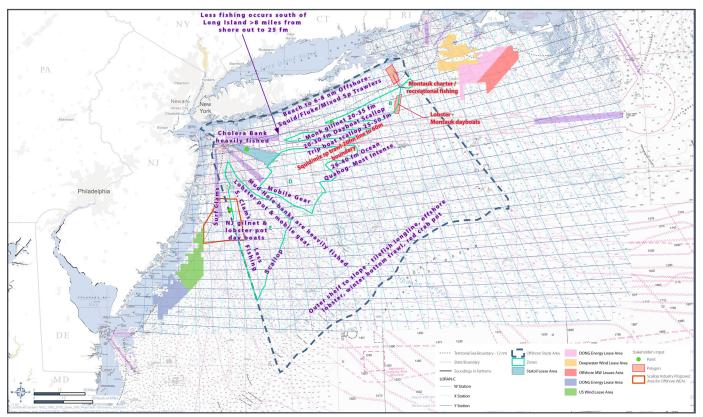


Figure 19. Observer Data for Major Fisheries.

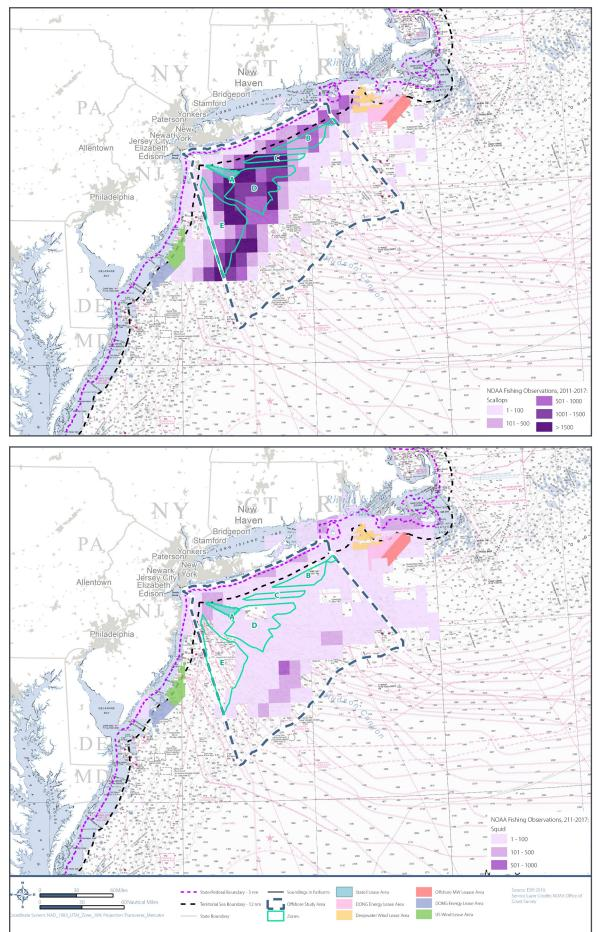


Figure 20. Observer Data Aggregated by Mobile and Stationary Gear Types.

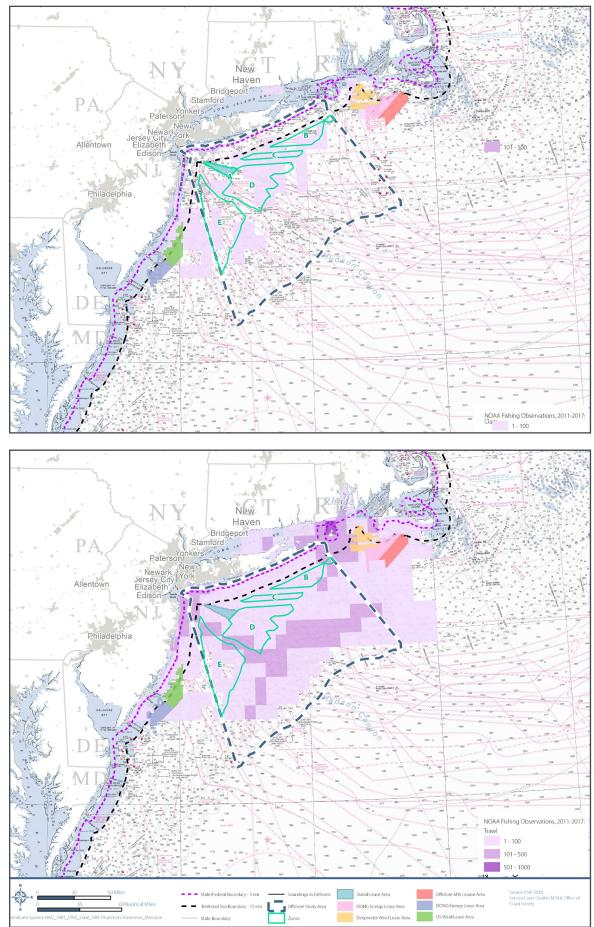
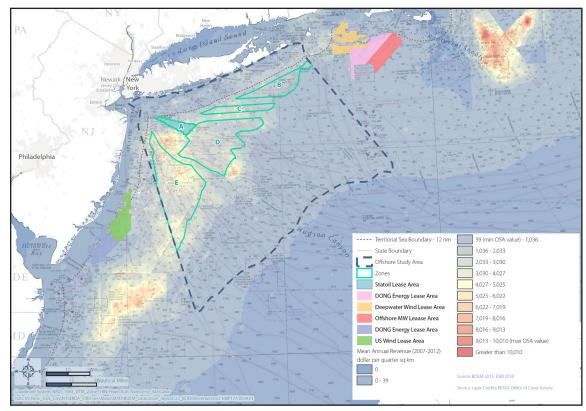


Figure 21. Commercial Fishing Revenue Intensity based on Vessel Trip Report Data.



6.7 MARINE MAMMALS AND SEA TURTLES

At least 37 species of marine mammals and four species of sea turtles are known to occur within the OSA. Of these, seven species are listed under the ESA as endangered and two are listed as threatened. Table 6 includes ESA-listed species that are known to occur within the OSA.

| Table 6. ESA-listed | Species k | Known to | Occur | Within the | OSA |
|---------------------|-----------|----------|-------|-------------|------|
| TUDIC 0. LOA-IISteu | Speciesi | | occui | vviuini uic | 004. |

| Common Name | Scientific Name | ESA Status | | | |
|---|--------------------------------|------------|--|--|--|
| | Cetaceans | | | | |
| Blue Whale | Balaenoptera musculus musculus | Endangered | | | |
| Fin Whale | Balaenoptera physalus physalus | Endangered | | | |
| Sei Whale | Balaenoptera borealis borealis | Endangered | | | |
| North Atlantic Right Whale | Eubalaena glacialis | Endangered | | | |
| Sperm Whale | Physeter macrocephalus | Endangered | | | |
| | Sea Turtles ^a | | | | |
| Loggerhead Turtle (Northwest Atlantic Ocean Distinct Population Segmentb) | Caretta caretta | Threatened | | | |
| Leatherback Turtle | Dermochelys coriacea | Endangered | | | |
| Kemp's Ridley Turtle | Lepidochelys kempii | Endangered | | | |
| Green Turtle (North Atlantic Distinct Population Segment ^b) | Chelonia mydas | Threatened | | | |
| a Hawksbill turtles are also listed as threatened under ESA but are extremely uncommon in the OSA. b Loggerhead turtles are split into nine Distinct Population Segments (DPSs) and green turtles into 11 DPSs under the ESA, with each listed separately. | | | | | |

The best available data indicate that overall marine mammal use is greatest along the continental shelf break and slope, Hudson Canyon, and the areas closest to the coast where North Atlantic right whales, humpback whales, fin whales, and harbor seals use nearshore habitat. A high-use area for some baleen whales, harbor porpoise, and seals is in the northwestern corner of the OSA. Sea turtles tend to migrate northward into the OSA in summer, when waters are warmer. Loggerhead turtles are the most often observed species. Leatherbacks, though not very common, may be more common in the fall. Although density predictions place most loggerheads in the southeastern corner of the OSA, recent summer surveys of the OSA suggest they are also found across the continental shelf. These surveys also suggest green turtles are rare, and leatherbacks occur in small numbers across the shelf. Although density predictions place the highest density of Kemp's ridley turtles near the Hudson Canyon, they are more common closer to Long Island in coastal waters. Northern species, such as harbor seals and harbor porpoise, tend to move further south into the OSA in cold months.

For purposes of habitat-based density mapping to evaluate receptor hotspots, marine mammals were grouped into the following receptor groups: high-, mid-, and low-frequency cetaceans; deep- and shallow-diving cetaceans; endangered cetaceans; and North Atlantic right whales. Additionally, seals and sea turtles were both considered receptor groups. Receptor groups were developed relative to potential stressors of noise, increased/different vessel traffic, and permanent structures in the water. Endangered cetaceans and North Atlantic right whales were considered independently based on their potentially higher sensitivity and risk due to low abundance and already stressed populations. Figures 22 through 27 present high-, mid-, and low-frequency cetaceans, North Atlantic right whales, seals, and sea turtles scaled to the highest annual density within the OSA.

Figure 22. High-Frequency Cetaceans: Scaled to Highest Annual Density.

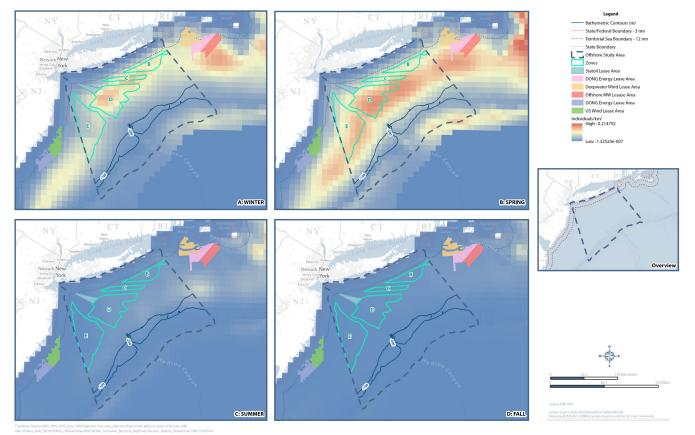
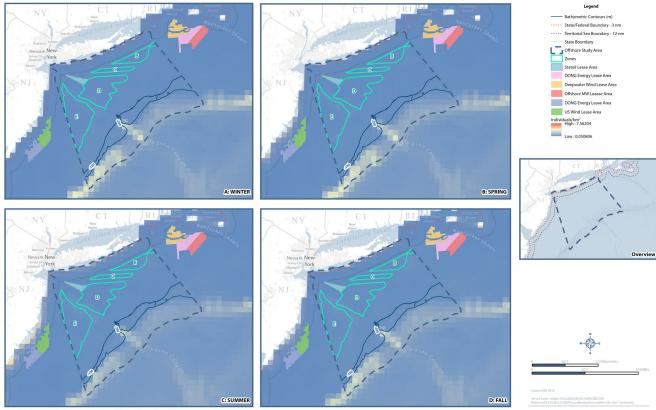


Figure 23. Mid-Frequency Cetaceans: Scaled to the Highest Annual Density.



Coordinate System: NAD_1983_UTIM_Zone_18N. Projection: Transverse_Mercator (Map border grid is in meters UTIM zone 18N) Parls: M:New_York_GRyWNSERDA_Offshore/MapsWDD/BOEM_Austication_Report/9_MIdFreqCetaceans_Sheff_r1.mod 108P17A.0034.01

Figure 24. Low-Frequency Cetaceans: Scaled to the Highest Annual Density.

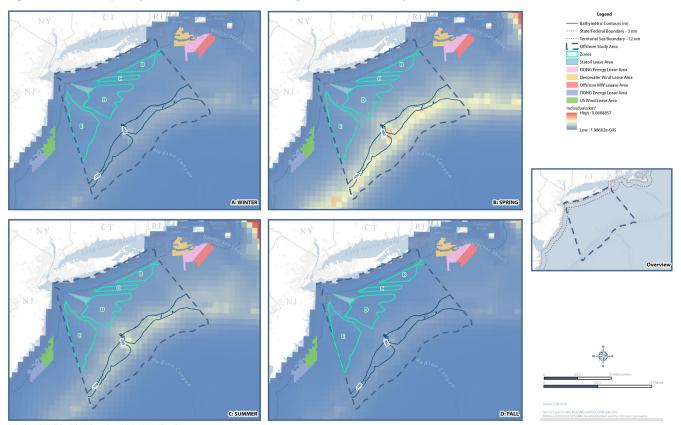


Figure 25. North Atlantic Right Whales: Scaled to the Highest Annual Density.

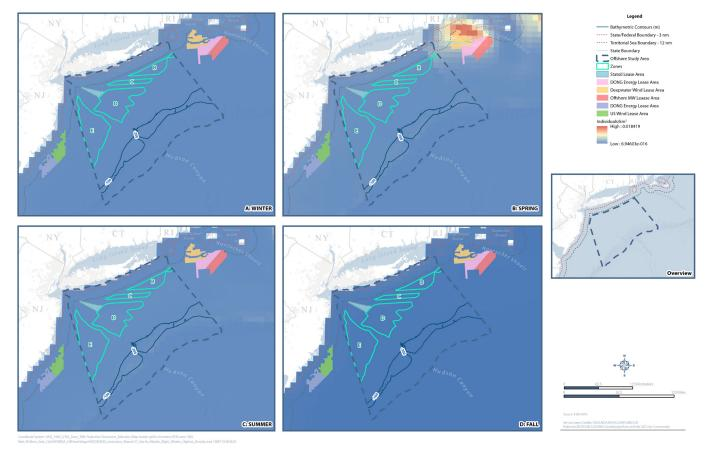
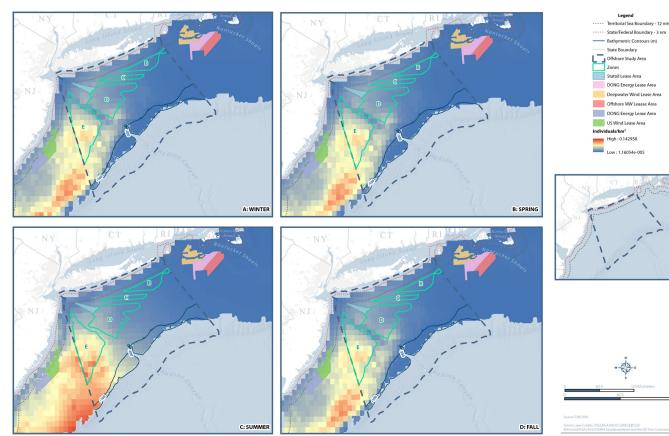
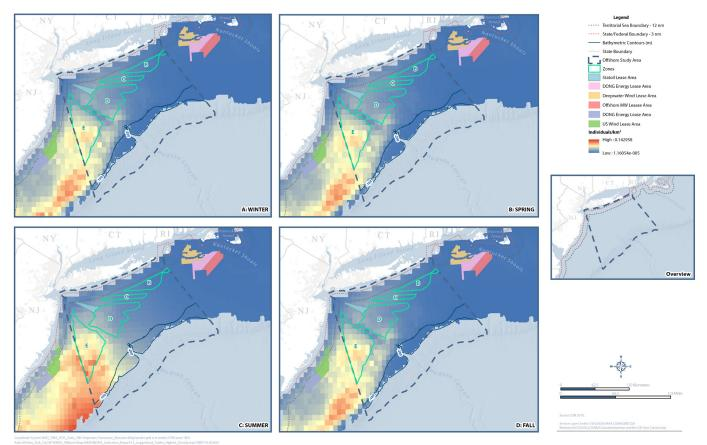


Figure 26. Seals: Scaled to the Highest Annual Density.



Overview

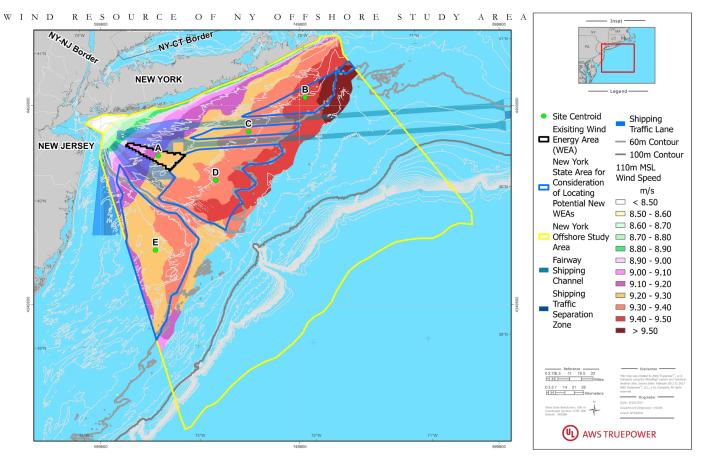
Coordinate System: NAD_1983_UTM_Zone_18N. Projection: Transverse_Mercator (Map border grid is in meters UTM zone 18N) Path: M:New_York_CityWIYSERDA_Offshore/Maps/MXD/8DEM_lostication_Report/13_loggethead_Turtles_Highest_Densitymud 108P17A.0034.01 Figure 27. Loggerhead Turtles: Scaled to the Highest Annual Density.



6.8 WIND RESOURCE

According to the National Renewable Energy Laboratory (NREL), New York State has 39 GW of offshore wind capacity potential between 12 and 50nm offshore in waters less than 200 feet deep. Not only is there an abundance of acreage off the New York coast suitable for offshore wind, but the wind in these areas is among the strongest in the country. Figure 28, prepared by NREL, shows the annual average wind speeds for both land-based and offshore wind in the United States. The combination of high wind speeds and abundant offshore acreage with shallow water depths make the waters off New York State ideal for offshore wind development.

Figure 28. Wind Resource Offshore New York.



Average wind speed is the primary driver of annual electricity generation for wind projects, which in turn directly impacts the cost of energy. Wind speed should therefore be considered when identifying WEAs. Within the OSA and Zones examined, however, there is only moderate geographic variability in wind conditions, as shown in Table 7. Therefore, for offshore wind energy development purposes, wind conditions should be considered primarily in the context of potential wake loss effects. Given the average wind direction in the OSA, WEAs should be oriented, and spaced at a sufficient distance between each other such that wake effects between zones are minimal.

| Zone | Average Wind Speed | Average Wind Direction |
|------|--------------------|------------------------|
| В | 20.9 mph | 213° |
| С | 20.6 mph | 211° |
| D | 20.7 mph | 209° |
| Е | 20.5 mph | 206° |

6.9 COST

Cost of offshore wind varies between Zones according to several key variables, which include wind speed, water depth, and distance to shore, among others. These characteristics vary not only between Zones but also within each Zone. Large Zones, such as Zone E, have more dynamic characteristics than smaller Zones, such as Zone B, leading to a wider range of potential costs. Each Zone was therefore broken down into three sub-zones: "low", "medium" and "high." To model the effective delivered cost of energy from each Zone, the characteristics of the centroids of each sub-zone were used as representative conditions. The characteristics for the centroids of the four "medium" sub-zones were used to represent average conditions within each Zone and are presented in Table 8.

| Medium Sub-Zones | Zone B | Zone C | Zone D | Zone E |
|--|--------|--------|--------|--------|
| Avg. Wind Speed (mph) | 21.0 | 20.8 | 20.8 | 20.8 |
| Avg. Water Depth (ft) | 164 | 151 | 171 | 118 |
| *Distance to Shore – LI (mi) | 66 | 42 | 43 | 70 |
| Distance to Shore – NYC (mi) | 131 | 103 | 96 | 98 |
| * Distance to Shore is used to calculate transmission distances. Long Island grid connection is assumed at a central substation and is identical for all project locations. | | | | |

Table 8. Average site characteristics for each medium sub-zone

Due to the large acreage of the four Zones, the "medium" characteristics may not be representative of the areas that would be developed, as project owners would be expected to build in areas that would minimize costs. When considering the "near" sub-zones, the characteristics change to the following in Table 9.

Table 9. Average site characteristics for each low sub-zone

| Low Sub-Zones | Zone B | Zone C | Zone D | Zone E |
|------------------------------|--------|--------|--------|--------|
| Avg. Wind Speed (mph) | 20.8 | 20.6 | 20.8 | 20.6 |
| Avg. Water Depth (ft) | 154 | 131 | 151 | 115 |
| Distance to Shore – LI (mi) | 50 | 25 | 34 | 48 |
| Distance to Shore – NYC (mi) | 115 | 86 | 82 | 65 |

Table 10 ranks the four Zones from lowest cost to highest cost, when considering both "low" and "medium" sub-zones.

Table 10. Relative cost comparison between medium and low sub-zones

| Cost Ranking | Low Sub-Zone | | Med | lium Sub-Zone |
|---------------|--------------|----------------------------------|------|----------------------------------|
| | Zone | Cost Increase vs. Rank #1 (%) | Zone | Cost Increase vs. Rank #1 (%) |
| 1 (low cost) | E | n/a | С | 8 |
| 2 | С | 1 | D | 8 |
| 3 | D | 2 | E | 9 |
| 4 (high cost) | В | 12 | В | 18 |

The "low" sub-zones are expected to be the best representation of near-term areas, as these areas tend to result in lower costs than alternative sub-zones and are, therefore, more likely to be developed. The actual costs of energy would depend significantly on many presently unknown variables, such as procurement model and construction timing. However, the above rankings designate only relative costs between sub-zones and, therefore, are not expected to be materially affected by these undetermined factors.

Based on the above figures, Zones C, D, and E are cost-competitive, while Zone B is a significant cost outlier. Therefore, the selection of the Area for Consideration within Zones D and E is supported by the cost analysis. Figure 29 below shows the spatial representation of project cost across the four Zones. As many presently undetermined variables drive nominal levelized cost of energy (LCOE) values, this map should only be referenced for relative cost differences between Zones.

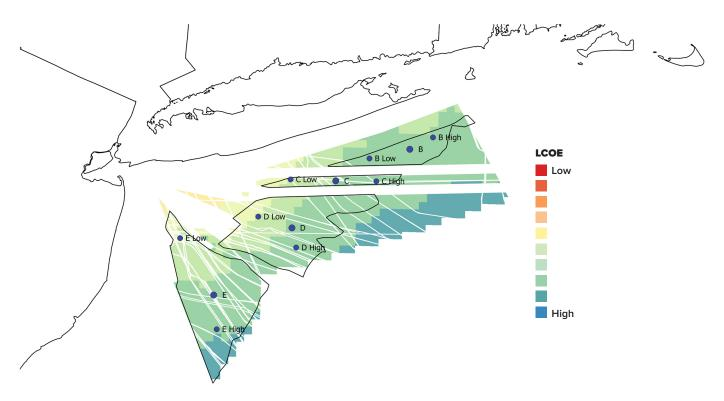


Figure 29. Levelized Cost of Energy Offshore New York.

When considering WEAs within the Area for Consideration, each of the Indicative WEA configurations were considered in terms of relative cost. Configurations A and D were found to be the least expensive layouts, with Configuration B within 1% and Configuration C resulting in an average LCOE increase of 6%, over the least expensive. Generally, and as illustrated in Figure 29, project costs can be expected to decrease as areas move into shallower water that is closer to shore, allowing these characteristics to serve as simplified indicators of relative cost between potential locations.

6.10 MARINE RECREATIONAL USES

There are five prevalent marine recreational use categories occurring within and adjacent to the OSA: wildlife viewing (bird watching and whale watching), underwater activities, surface water activities, recreational boating, and cruise ship tourism. Each use category is associated with a specific spatial extent, frequency, seasonality, and relative demand. Figure 30 illustrates the marine recreational uses known to occur within each Zone.

In terms of spatial extent, frequency, and seasonality of the five categories of marine recreational uses, the identification, construction, and operation phases of offshore wind development present various sensitivities and risks of potential conflicts to these uses. In addressing sensitivity and risk, the chief factors that determine the sensitivity of marine recreational uses to conflict/impacts are distance from a potential WEA within the OSA and/or from an activity associated with the wind farm, geographic extent of the recreational activity, and seasonality of its occurrence. The wind farm activities with the greatest potential to result in impacts on marine recreational uses included conflicts with wind farm vessel traffic during all three phases; displacement by construction activities; displacement by project facilities (i.e., the footprints of the wind turbines and electric service platforms); and public safety concerns. All risks to marine recreational uses are low or moderate.

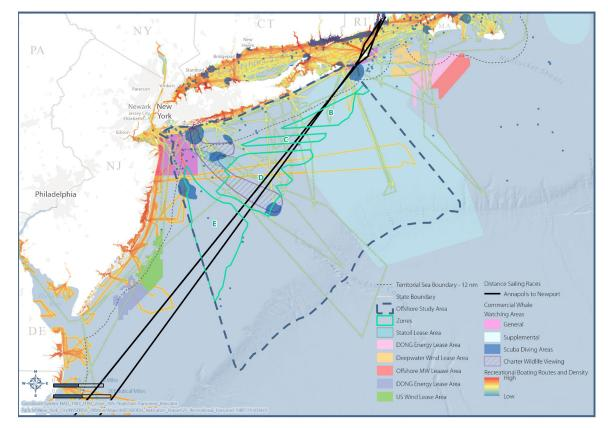


Figure 30. Marine Recreational Uses.

Source: ESRI 2010, NRPB 2015, 2013, NYDOS 2014 Service Layer Credits: USGS,NGA,NASA,CGIAR,GEBCO,N Robinson,NCEAS,NLS,OS,NMA,Geodatastyrelsen and the GIS User Community

6.11 PIPELINES, CABLES, AND THIRD-PARTY INFRASTRUCTURE

Submarine cables, gas pipelines, and other infrastructure (collectively referred to as "infrastructure") are located within the OSA. Future offshore wind farm developers could approach potential interactions with this infrastructure through different means to mitigate interference with other users of the OSA. For example, protection systems may be installed as part of an offshore wind project. Figure 31 illustrates the location of pipelines, cables and other third-party infrastructure within and adjacent to the OSA.

The guidance provided by The Crown Estate in the United Kingdom, European Subsea Cable Association, and the International Cable Protection Committee is based, in part, on experiences from European wind farm developments. A key takeaway from this guidance is that early dialogue with cable owners and operators and other users within one nautical mile should reduce many of the risks and challenges that projects face with respect to these issues. If possible, developers should avoid third-party infrastructure, either as part of the siting process for the offshore wind farm(s) itself or the planning of its export cable route(s). Additionally, developers are encouraged to conduct risk assessments to determine the area-specific requirements for cable crossings and other infrastructure interactions.

Ultimately, future offshore wind farm developers and the owners of existing infrastructure may benefit by developing crossing and proximity agreements due to the high number of cables present in the OSA. These agreements should define the specific procedures and methods by which the crossings should occur and define the buffer areas within which other protective measures (such as rock armor or mattresses, or additional surveys) may be required. These buffers will be site-specific and depend on the site conditions and requirements of the owners of the existing assets.

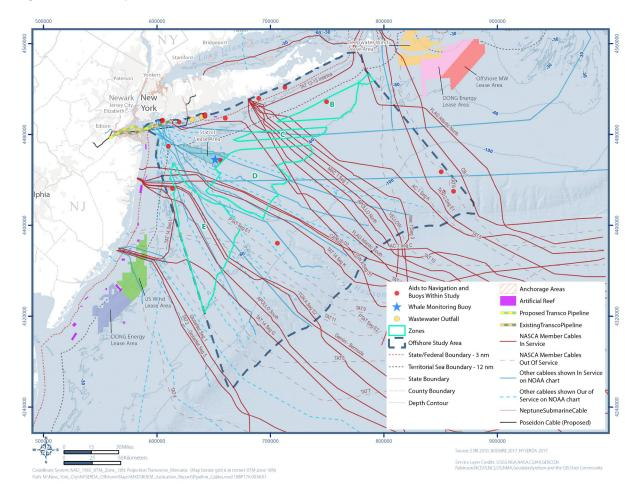


Figure 31. Cables, Pipelines, and Other Infrastructure.

6.12 SHIPPING AND NAVIGATION

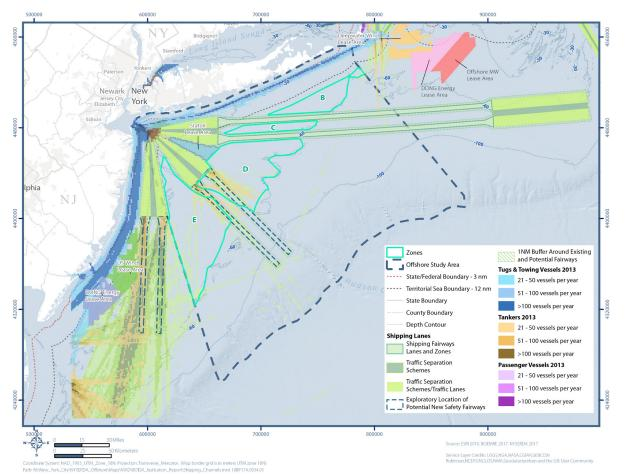
There are potential implications on shipping and navigation in the region when locating offshore wind within each of four Zones within the OSA. New York's marine waters are economically important for commercial shipping of goods and commodities. Three busy commercial shipping Traffic Separation Schemes (TSSs) are in force for large international and U.S. commercial vessels and passenger ships inbound or outbound from New York. In 2013, total voyages were >28,000, with cargo ships accounting for 51% and tankers accounting for 24%.

Seven main vessel routes intersect the OSA in accordance with the Maritime and Coastguard Agency guidance MGN 543. The most prominent feature of these routes was the high concentration of vessels in the inbound and outbound Hudson Canyon-to-Ambrose and Ambrose-to-Hudson Canyon TSSs. Navigation safety principles, guidance, and European case studies help determine a safe minimum distance between offshore wind farms and shipping and navigation uses. A Navigation Risk Assessment is required before a wind farm is constructed, which would ensure that specific safety buffers are implemented in the area.

Several areas have moderate risks to navigation, with the main region of concern being the Hudson Canyonto-Ambrose and Ambrose-to-Hudson Canyon TSS entrance and exit. The vessel traffic outside of the middle and south TSS does not disperse in all directions but tends to follow paths extending from these TSS, as if there were "fairways." This potentially reduces the need for 5nm buffer zones around the TSS entrances as proposed in the U.S. Coast Guard Atlantic Port Coast Access Route study. Major vessel traffic routes determined from vessel automatic identification system data are shown in Figure 32.

The navigation corridors around offshore wind farms in Europe demonstrate that the most common passing distance from a wind farm is around 1nm and the smallest distance is 0.3nm. The MGN 543 guidance states that, using the principles of As Low As Reasonably Practicable, a minimum distance of 0.5nm is tolerable. Given Zone boundaries are intended to afford sufficient flexibility to accommodate space for future WEA identification, BOEM's 1nm buffer, as previously used, is considered a prudent minimum distance between shipping lanes or routes and offshore wind farm infrastructure.

Figure 32. Major Vessel Traffic Routes.



6.13 VISUAL

Hypothetical 800 MW wind farms with turbines up to 15 MW were analyzed from 13.2 to 30 miles south of Long Island. The most significant environmental variables that affect potential daytime visual impact at the distances under consideration are visibility (less than 10 miles, or greater than 10 miles), background sky conditions (clear, partly cloudy, and overcast), and time of day/sun angle (morning, mid-day, afternoon). Additionally, at distances beyond 20 miles, curvature of the Earth becomes a significant factor in physically screening substantial portions of the turbines, when visible.

Due to the combined effects of visibility and background sky conditions, visibility of turbines at a distance of 20 miles from shore would be substantially reduced for the casual viewer during the majority of the year. Visibility out to 10 miles would occur during approximately 83% of daylight hours, annually; during approximately 16% of daylight hours, visibility is less than 10 miles, indicating that turbines at any distance beyond 10 miles from shore would not be visible for this duration. Of those hours with visibility over 10 miles, overcast conditions (cloud cover of 70% or greater) occur 72% of the time. The lack of light contrast presented by overcast conditions can be a factor in significantly reducing turbine visibility under most lighting conditions. Specifically, overcast conditions substantially diminish visibility of the turbines beyond 20 miles, to a point at which they are difficult to discern against the horizon. Photographic and personal observations of the constructed Block Island Wind Farm support this finding.

Turbines may be visible at distances greater than 20 miles from shore during approximately 28% of daylight hours during a given year under clear and partly cloudy conditions. However, because visibility does not necessarily equate to visual impact, the turbines would be very difficult to discern at these distances due to the effects of curvature of the Earth (substantial portions of the turbines fall below the physical horizon) and atmospheric effects.

When considering meteorological conditions, it is likely that viewing conditions would limit visual impacts to within 20 miles from shore approximately 50% to 70% of available daylight hours. Stated differently, a project located approximately 20 miles from shore would only have varying degrees of visibility during 30 to 50% of daylight hours. Therefore, it is reasonable to assume that both visibility and visual impacts would be substantially reduced when observing turbines near or beyond the 20-mile distance threshold under the majority of viewing conditions (Table 11).

| | Distance From Viewer (Miles) | | | | |
|----------------------------------|------------------------------|-----------------------|-----------------------|-----------------------|-----------------------|
| Time of Day | 13.2 | 15 | 20 | 25 | 30 |
| Morning | Clear 8.1% | Clear 8.1% | Clear 8.1% | Clear 8.1% | Clear 8.1% |
| | Partly Cloudy 2.2% | Partly Cloudy 2.2% | Partly Cloudy 2.2% | Partly Cloudy 2.2% | Partly Cloudy 2.2% |
| | Overcast 23.0% | Overcast 23.0% | Overcast 23.0% | Overcast 23.0% | Overcast 23.0% |
| Midday | Clear 4.1% | Clear 4.1% | Clear 4.1% | Clear 4.1% | Clear 4.1% |
| | Partly Cloudy 1.7% | Partly Cloudy 1.7% | Partly Cloudy 1.7% | Partly Cloudy 1.7% | Partly Cloudy 1.7% |
| | Overcast 16.3% | Overcast 16.3% | Overcast 16.3% | Overcast 16.3% | Overcast 16.3% |
| Afternoon | Clear 5.1% | Clear 5.1% | Clear 5.1% | Clear 5.1% | Clear 5.1% |
| | Partly Cloudy 1.8% | Partly Cloudy 1.8% | Partly Cloudy 1.8% | Partly Cloudy 1.8% | Partly Cloudy 1.8% |
| | Overcast 20.9% | Overcast 20.9% | Overcast 20.9% | Overcast 20.9% | Overcast 20.9% |
| Visibility less than 10 miles | 16.8 | 16.8 | 16.8 | 16.8 | 16.8 |
| Total Daylight Hours | 100% | 100% | 100% | 100% | 100% |
| Visible | Not Readily D | Discernable | Very Difficult to | Discern/Not Visib | ble |

Table 11. Frequency of Occurrence of Various Time of Day/Weather Scenarios for Projects South of Long Island

If Aircraft Detection Lighting Systems lighting is utilized, it is unlikely that the FAA lights would have any impact on visibility. FAA light activation, based on the frequency of flights in the offshore study area, would occur over approximately 0.03% to 0.08% of the available annual nighttime hours, or approximately 72 to 201 minutes per year. This finding suggests that nighttime FAA lighting would not be visible to onshore viewers during the vast majority of nighttime hours. This information was not referenced to weather data due to the insignificant amount of time the lights would be activated. Additionally, depending on viewer elevation, the lights would likely be screened by the curvature of the Earth once beyond 30 miles from shore.

Project-specific design characteristics may also affect the degree of visual impacts associated with any given project. While turbines located less than 20 miles from shore are likely to be visible a majority of the time, project-specific visualization studies should be undertaken to determine project-specific impacts.

7.0 CONCLUSION

The State of New York is fortunate to have among the best offshore wind potential, as well as one of the most ambitious energy goals, in the nation. Responsible development of New York's and the nation's offshore wind resources will further critical objectives shared by the Federal government and the State, including the creation of locally-produced, resilient and low-cost energy. At the same time, the State, regional and national economies will benefit from investment in critical infrastructure, and the creation of a new industry with tens of thousands of new skilled jobs.

At this moment, the private sector is poised as never before to invest in the offshore wind farms that will help to power New York's – and America's – energy future. New York State's commitment to developing 2,400 MW of offshore wind capacity by 2030 will require the achievement of several administrative milestones. By this document, the State has provided BOEM with a summary of the data gathered during New York's ongoing Master Plan process and, based upon the best-available information, has identified the most promising offshore areas for BOEM's consideration. We hope that the information set forth herein will enable BOEM expeditiously to delineate and lease at least four new WEAs, each capable of supporting at least 800 MW of offshore wind capacity.

The State is looking forward to working cooperatively with BOEM as the site identification process unfolds, and will continue to prioritize this State-Federal collaboration so that together we can shepherd the development of a robust American offshore wind industry.

APPENDIX A. STAKEHOLDER ENGAGEMENT SUMMARY

TABLE OF CONTENTS

| 1. | Introduction |
|-------|--|
| 2. | Stakeholder Outreach - Agency Participation and Indigenous Nation Coordination63 |
| 2.1 | Agency Participation |
| 2.2 | Indigenous Nation Coordination |
| 3. | Stakeholder Outreach – Elected Officials, Community and Industry Leaders, Nongovernmental Organizations, and Commercial Fishing |
| 3.1 | Elected Officials |
| 3.2 | Industry Leaders |
| 3.3 | Non-Governmental Organizations |
| 3.4 | Commercial Fishing |
| 3.4.1 | Commercial Fishing Notification/Communication68 |
| 3.4.2 | Commercial Fishing Liaison |
| 3.4.3 | Commercial Fishing Meetings |
| 3.4.4 | Commercial Fishing Comments72 |
| 4. | Stakeholder Outreach - Public Participation |
| 4.1 | Public Information Meetings |
| 4.1.1 | Public Notifications |
| 4.1.2 | Public Information Meetings74 |
| 4.1.3 | Public Comments |
| 4.1.4 | Summary of Public Comment Issues and Commenters |
| 5. | Attachments |
| 5.1 | Attachment 1: Agency Meetings |
| 5.2 | Attachment 2: Elected Officials Contact List |
| 5.3 | Attachment 3: Labor Leaders Meetings |

LIST OF TABLES

| Table 1 | Industry Leaders Meetings66 |
|---------|---|
| Table 2 | Non-governmental Organization Meetings67 |
| Table 3 | Portside Meeting Dates with Fisheries Stakeholders/Representatives for the New York State Offshore Wind Master Plan70 |
| Table 4 | Fishery-Focused Meeting Dates and Locations for the New York State Offshore Wind Master Plan71 |
| Table 5 | Summary of Public Notifications for the NYS Offshore Wind Master Plan73 |
| Table 6 | Public Information Meeting Dates and Locations for the New York State Offshore Wind Master Plan74 |
| Table 7 | Summary of Comment Type and Number of Comments Received74 |
| Table 8 | Comment Issue Summary from Public Comments for the New York State Offshore Wind Master Plan75 |

ACRONYMS AND ABBREVIATIONS

| Blueprint | Blueprint for the New York State Offshore Wind Master Plan |
|-------------|--|
| BOEM | Bureau of Ocean Energy Management |
| LIPA | Long Island Power Authority |
| MAFMC | Mid-Atlantic Fishery Management Council |
| Master Plan | New York State Offshore Wind Master Plan |
| MRAC | Marine Resources Advisory Council |
| NASCA | North American Submarine Cable Association |
| NGO | Non-governmental organization |
| NOAA | National Oceanic and Atmospheric Administration |
| NYPA | New York Power Authority |
| NYS | New York State |
| NYSDEC | New York State Department of Environmental Conservation |
| NYSDOS | New York State Department of State |
| NYSDPS | New York State Department of Public Service |
| NYSERDA | New York State Energy Research and Development Authority |
| NYSOGS | New York State Office of General Services |
| SEP | Stakeholder Engagement Plan |

1. INTRODUCTION

Stakeholder engagement is a critical component of the New York State (NYS) Offshore Wind Master Planning process. These activities were lead by the New York State Energy Research and Development Authority (NYSERDA). A wide variety of stakeholders are interested in the development of offshore wind projects, and throughout the development of the Master Plan, it is a goal of New York State to ensure key stakeholder input is actively solicited and fully considered. The results will contribute to a more balanced evaluation of potential offshore wind sites and the responsible development of offshore wind projects.

In fall 2016, New York State completed and published a Blueprint for the New York State Offshore Wind Master Plan (Master Plan). The Blueprint outlines the process to develop a Master Plan and describes how stakeholder input and feedback will inform the Master Plan. From October 2016 through September 2017, the State completed a rigorous stakeholder outreach process as part of the Master Planning process. To provide a framework for the Master Plan stakeholder engagement process, the State developed and implemented a Stakeholder Engagement Plan (SEP). The SEP identified key stakeholder groups, set forth outreach objectives, described tools and tactics for outreach, and outlined a timeline for stakeholder engagement. The SEP also included tailored stakeholder engagement plans for key stakeholder groups.

New York State held six public information meetings throughout New York City and Long Island related to the Master Plan and its associated studies. Each event was widely advertised to ensure that a broad cross-section of the community had the opportunity to engage with the relevant State agencies and authorities. Each of the six public information meetings included presentations about the Master Plan and supporting studies, a public question and answer period, and one-on-one meetings with any individuals who cared to discuss issues. The six public information meetings were held:

- July 10, 2017: Long Island Association, Melville, New York
- July 11, 2017: Long Beach Public Library, Long Beach, New York
- July 12, 2017: Southampton Inn, Southampton, New York
- August 14, 2017: Queens Library at Peninsula, Rockaway Beach, New York
- August 15, 2017: New York Public Library St. George Library Center, Staten Island, New York
- August 16, 2017: New York Aquarium, Brooklyn, New York

The following stakeholder groups were identified for targeted outreach:

- Coastal communities
- Commercial and recreational fishermen
- Labor and business organizations
- State and federal agencies
- Maritime communities
- Elected officials
- The offshore wind energy industry
- Non-governmental organizations
- Ratepayer advocates
- The submarine cable and offshore infrastructure industry

In addition, the State reached out to all federally recognized indigenous nations in New York State, as well as the Unkechaug Nation.

The State's proactive public involvement strategy invites stakeholders to participate throughout the development of the Master Plan. Importantly, the State's efforts have established close relationships with stakeholders, through which continued dialogue and collaboration will be possible. The public involvement process for the Master Plan provided opportunities for stakeholders to participate in a meaningful and timely dialogue, obtain information of interest, express concerns and provide input, and have those concerns considered by NYSERDA as part of the planning process.

2. STAKEHOLDER OUTREACH -AGENCY PARTICIPATION AND INDIGENOUS NATION COORDINATION

2.1 AGENCY PARTICIPATION

State and federal agencies are responsible for the planning, siting, and permitting of activities in the offshore space. As such, state and federal agencies are critical partners in developing the Master Plan. The U.S. Department of Defense, Bureau of Ocean Energy Management (BOEM), Nation Oceanic and Atmospheric Administration (NOAA), U.S. Army Corps of Engineers, U.S. Fish and Wildlife Service, U.S. Environmental Protection Agency (EPA), and U.S. Coast Guard are among the federal agencies consulted as part of this stakeholder engagement effort. In regard to New York State agencies, consultations were held with and between NYSERDA and the Department of State (NYSDOS); Department of Environmental Conservation (NYSDEC); Department of Public Service (NYSDPS); Office of General Services (NYSOGS); Office of Parks, Recreation and Historic Preservation; Long Island Power Authority (LIPA); New York Power Authority (NYPA); Empire State Development; and Department of Labor. Additionally, NYSERDA sought feedback from the Rhode Island Department of Environment Management and Massachusetts Division of Marine Fisheries regarding commercial fishing data and stakeholder engagement. The New Jersey Department of Environmental Protection was consulted regarding the Cumulative Effects Study and the Benthic Study.

In early April 2017, NYSERDA provided New York State agencies with background information on the Master Plan and invited them to participate in the planning process. On April 28, 2017, NYSERDA contacted agencies seeking input on a data review and analysis synthesis that catalogued existing datasets of the natural, biological, and cultural marine resources present within the offshore planning area and identified topics that would benefit from further study. During the summer, NYSERDA contacted agencies for input on the draft Environmental Sensitivity and Risk Analysis (June 14, 2017) and information on reasonably foreseeable projects in the offshore planning area to inform the cumulative impact analysis (August 1, 2017). In addition, a variety of state and federal agencies received draft Master Plan studies throughout the first half of August to review and provide feedback. Attachment 1: Agency Meetings presents a list of agency meetings and interactions.

NYSDOS and NYSDEC have been key partners in developing the Master Plan. In fact, it was NYSDOS's own "offshore planning area" that was used as the basis for the Master Plan's offshore planning area.

NYSERDA and NYSDOS interacted on a regular basis, including scheduled bi-weekly calls, to further ensure coordination and to capture NYSDOS's historical knowledge of the planning area and the subject matter of offshore wind development. NYSDOS and NYSDEC, along with other agencies, played a large role in the public information meetings by sharing knowledge on the Master Plan and answering stakeholder questions. In addition, NYSDOS and NYSDEC have a long history of interacting with the commercial fishing community in New York and around the region. NYSERDA wanted to build on those relationships and experience as the planning process progressed.

The primary goal of agency coordination was to reach a consensus regarding content of Master Plan studies and surveys, as well as coordinate the State's recommendations to BOEM regarding the site nomination process. Through agency outreach, NYSERDA created an open dialogue in which agencies could share knowledge, data, and best management practices. Specific accomplishments of engagement included:

- Agency review and comment on the data review and analysis synthesis
- Discussion of scopes of work regarding studies and surveys for the Master Plan
- Developing outreach plans for public meetings
- Participation in the public meetings
- Developing outreach plans for commercial fishing stakeholders
- Soliciting feedback on studies and surveys for the Master Plan
- Coordinating on areas for consideration by BOEM

2.2 INDIGENOUS NATION COORDINATION

Indigenous Nations

Based on a review of previous onshore and offshore wind development reports and findings within the United States, indigenous nations generally have noted concerns when development has the potential to impact their traditional resources and indigenous treaty rights; archaeological and architectural resources; visual resources, including views within and to/from landscapes or seascapes; terrestrial and marine habitats; ambient noise levels; and socioeconomic conditions; and when compounding impacts may occur as a result of several simultaneous or consecutive projects. To address these types of concerns, NYSERDA provided consultation opportunities and consulted with indigenous nations. Throughout the Master Plan process, NYSERDA has reached out to the following indigenous nations:

- Cayuga Nation
- Delaware Nation
- Delaware Tribe of Indians
- Oneida Nation of New York
- Onondaga Nation
- Saint Regis Mohawk Tribe
- Shinnecock Indian Nation
- Seneca Nation of Indians
- Stockbridge-Munsee Band of Mohican Nation
- Tonawanda Band of Seneca Indians
- Tuscarora Nation
- Unkechaug Indian Nation

NYSERDA sent outreach letters to these indigenous nations on April 7, 2017, to initiate contact and introduce the Master Planning process. Due to a response from that initial communication indicating an interest, NYSERDA continued engagement with the Delaware Tribe of Indians during a conference call on June 8, 2017. On August 10, 2017, NYSERDA sent a draft copy of the Cultural Resources Assessment to indigenous nations seeking feedback. Additionally, NYSERDA traveled to Long Island, New York, on August 22, 2017, and met with the Shinnecock Indian Nation and the Unkechaug Indian Nation to discuss the Cultural Resources Assessment and provide updates on the Master Plan.

Issues raised during the discussions included:

- Being recognized for participation in the Master Plan process
- Potential impacts on the marine environment
- Disruption of cultural resources due to potential development
- Compliance with Section 106 of the National Historic Preservation Act of 1966

NYSERDA assured indigenous nations that the Master Plan would include discussion of their contributions, capture their concerns, and address their comments on the Cultural Resources Assessment.

3. STAKEHOLDER OUTREACH – ELECTED OFFICIALS, COMMUNITY AND INDUSTRY LEADERS, NONGOVERNMENTAL ORGANIZATIONS, AND COMMERCIAL FISHING

3.1 ELECTED OFFICIALS

NYSERDA reached out to elected officials throughout the Master Planning process. On April 25, 2017, NYSERDA sent letters to town leaders on Long Island to provide information on offshore wind development and requesting the opportunity to meet to further discuss any interests, questions or concerns. On July 3 and July 28, 2017, NYSERDA sent letters to local elected officials from New York City and Long Island, New York State Assembly, New York State Senate, U.S. House of Representatives, and U.S. Senate. These letters announced the State's public information meetings on Long Island and in New York City and welcomed the opportunity to speak further regarding the Master Plan. Additionally, emails were sent the elected officials in New York City and Long Island throughout the engagement process to provide updates on the Master Plan (Attachment 2: Elected Officials Contact List).

In addition to written correspondence, NYSERDA met with community-elected officials to provide information on the Master Plan. Elected officials expressed views about potential impacts on the environment, ratepayers, the fishing industry, the tourism industry, and visibility. Elected officials also recognized the benefits of offshore wind development for New York State, and expressed a desire to move away from the use of fossil fuels, increase energy security, and create jobs. NYSERDA conducted meetings with local elected officials prior to public outreach events to generate local interest in the upcoming public meetings and inform elected officials in advance of questions they might receive from constituents during or following public meetings. NYSERDA provided elected officials with information to aid conversations with constituents regarding the Master Plan.

3.2 INDUSTRY LEADERS

NYSERDA consulted with experienced professionals in the offshore wind industry to understand more fully the challenges surrounding offshore work and engaging stakeholders in the offshore space. NYSERDA formed a Market Advisory Group that included representatives from companies that develop offshore infrastructure, manufacturers of wind energy equipment, offshore wind industry groups, engineering firms, and law firms. Around 20 members participated in each of the six webinars, which covered topics such as public outreach, visual assessments, benthic surveys, offtake provisions, New York State policies and incentives, and lessons learned from the European experience in offshore wind energy development (Table 1).

| Industry Leaders | Type of Meeting | Date |
|------------------------------------|-----------------------------|-----------------|
| Market Advisory Group | Webinar | April 26, 2017 |
| Market Advisory Group | Webinar | May 10, 2017 |
| Market Advisory Group | Webinar | May 24, 2017 |
| Market Advisory Group | Webinar | June 7, 2017 |
| Market Advisory Group | Webinar | August 2, 2017 |
| Market Advisory Group | Webinar | August 23, 2017 |
| NASCA, AT&T, Global Cloud Xchange, | In-person / Conference Call | June 29, 2017 |
| Global Marine Systems, TE SubCom | | |

Table 1 Industry Leaders Meetings

Besides the Market Advisory Group, representatives from the North American Submarine Cable Association (NASCA) and companies that install, maintain, or own submarine telecommunications cables were consulted, in addition to industry leaders and labor and business organizations that have contributed to the Master Planning process. Meetings with labor and business leaders provided opportunities to voice concerns and share ideas. NYSERDA hosted a Long Island Labor Union Leadership Roundtable on July 27, 2017, in Hauppauge, New York and an Offshore Wind New York City Briefing and Roundtable with Labor Leaders on August 31, 2017 at NYSERDA's New York City Office. Participants included representatives from local labor unions, building trade councils, the Teamsters, The Workforce Development Institute, Department of Labor, and chambers of commerce (Attachment 3: Labor Leaders Meetings).

3.3 NON-GOVERNMENTAL ORGANIZATIONS

From conception of the Master Plan, NYSERDA engaged with environmental and public advocacy focused non-governmental organizations (NGOs). These organizations included, but were not limited to: Audubon New York, Citizens Campaign for the Environment, National Wildlife Federation, Natural Resources Defense Council, New York City Audubon, Renewable Energy Long Island, Sane Energy, Sierra Club, South Shore Audubon, Surfrider Foundation, The Nature Conservancy, Uprose and the Wildlife Conservation Society. During meetings and consultations with these organizations (Table 2), NYSERDA delivered updates on the Master Plan; solicited feedback on studies, surveys, data, and stakeholder outreach; and gathered concerns related to offshore wind area site selection.

Engagement with NGOs provided the following benefits:

- Feedback on studies and surveys
- Suggestions regarding NGO outreach in advertisement of public meetings
- Collaboration on best management practices for offshore wind energy development and stakeholder engagement
- Value or concerns relating to various datasets
- General interest or concerns with OSW development

Table 2 Non-governmental Organization Meetings

| Non-governmental Organizations | Type of Meeting | Date |
|--|--------------------|-------------------|
| Alliance for Clean Energy New York, Natural Resources Defense Council, National Wildlife Federation, Citizens Campaign for the Environment, Audubon New York, Special Initiative on Offshore Wind, The Nature Conservancy, Renewable Energy Long Island | In-person | November 9, 2016 |
| Alliance for Clean Energy New York, Natural Resources Defense Council, National Wildlife Federation, Citizens Campaign for the Environment, Litz Energy Strategies on behalf of Audubon New York, The Nature Conservancy, Sierra Club, Sane Energy | In-person | February 23, 2017 |
| Natural Resources Defense Council, National Wildlife Federation | Conference Call | June 9, 2017 |
| Natural Resources Defense Council, National Wildlife Federation | Conference Call | June 20, 2017 |
| Audubon New York | Conference Call | July 17, 2017 |
| Natural Resources Defense Council, National Wildlife Federation, The Nature Conservancy, Wildlife Conservation Society | Conference Call | August 3, 2017 |

In addition to in-person meetings and conference calls, NYSERDA disseminated a questionnaire to NGOs. The intention of the questionnaire was to gather relevant contact information and background information on each NGO; understand the organization's interest and/or experience in offshore wind energy development and ocean planning; identify potential gaps in the Master Plan areas of study; and inquire about the organization's interest in engaging throughout the Master Planning process. NYSERDA sent the questionnaire to nearly 50 NGO contacts and received responses from 350Brooklyn, Jewish Climate Action Network-New York, All Our Energy, Sane Energy Project, The Nature Conservancy, and New York Offshore Wind Alliance. Overall, responses indicated general support for offshore wind and experience in outreach and environmental education, data collection, and analysis surrounding environmental impacts of offshore activities. Collectively, NGOs suggested NYSERDA focus on the following areas in its Master Planning efforts:

- Ratepayers and vulnerable populations
- Jobs and training for transitional workers
- Supply chain development
- Stakeholder engagement (education, involvement, and knowledge sharing)
- Environmental impacts
- Shipping and navigation impacts
- Visual impacts
- Potential offtake mechanisms

3.4 COMMERCIAL FISHING

New York State hosts a diverse commercial and recreational fishing industry in its marine waters. The Blueprint for the Master Plan recognizes the importance of the fishing industry to New York State. The Blueprint identifies the fishing community as one of the key stakeholder groups whose views should be actively solicited and fully considered as plans for offshore wind development move forward.

New York's diverse fishing industry has concerns over impacts from offshore wind development on fisheries resources, including habitat, noise, socioeconomics, and cumulative impacts. It has been essential to engage fishing community stakeholders early in the development of the Master Plan to ensure concerns and ideas can be addressed early and throughout the process.

It should be noted that, although the commercial fishing industry is identified as the primary fisheries stakeholder, concerns of the recreational fishing community are recognized as well. These groups are often considered together, particularly when considering the ecological impacts on species and habitats. Commercial and recreational fishing stakeholders often participate in the same formal and informal groups. However, it is acknowledged that the goals, concerns, and resources of these two groups are not identical and are sometimes at odds with each other.

3.4.1 Commercial Fishing Notification/Communication

A range of tools were used during efforts to reach out to the fishing community. NYSERDA appointed a fisheries liaison (as described below in Section 3.4.2) to communicate directly with stakeholders. The State's outreach included phone and email correspondence, attendance at state and regional fisheries meetings, site visits to fishing docks, and public meetings. Notices regarding public meetings were sent through state and regional electronic mailing lists, such as the New York Marine Resources Advisory Council (MRAC) list and the Mid-Atlantic Fishery Management Council (MAFMC) list. Notifications regarding the offshore wind Master Planning process and meetings specifically related to fishery outreach was provided through the NYSERDA offshore wind webpage (https://www.nyserda.ny.gov/offshorewind), as described in Section 4.1.1.

3.4.2 Commercial Fishing Liaison

A key part of the outreach strategy for local fishing communities was the appointment of Stephen Drew of Sea Risk Solutions LLC, an industry-respected Fisheries Liaison, to help advise and facilitate communication strategies and interactions with fisheries stakeholders NYSERDA appointed a liaison in May 2017. Mr. Drew has served as a mediator between NYSERDA and fisheries stakeholders to assist in the development of outreach activities. The credentials and role of the Fisheries Liaison are described below:

- Knowledgeable about commercial and recreational fisheries in the offshore planning area
- Able to communicate effectively with industry representatives and fishing groups
- Provides advice and assistance to NYSERDA in implementing communication strategies with industry representative and fishing grouping, such as initiating stakeholder contacts, disseminating meeting information, and gathering sensitive industry data
- Assists in organizing meetings to solicit input and comments on the project, available and recommended datasets, and future research needs
- Assists in the identification and collection of available fisheries data to inform project planning and offshore wind facility siting decisions, with the goal of identifying potential sites for offshore wind development during the Master Plan process in 2017
- Met with industry representatives and fishing groups in New York and other states

- Advises NYSERDA on strategies to mitigate potential adverse project construction and operation impacts based on stakeholder input and knowledge of local fisheries
- Assists in the ongoing development of a stakeholder list, including relevant fishery community individuals, officials, and organizations
- Ensures bilateral communication between NYSERDA and industry representatives and fishing groups and timely distribution of information between groups

The Fishing Liaison's outreach efforts have included over 200 in-person meetings, conference calls, webinars, and conservations via email. Key companies, agencies, and organizations engaged throughout the process included the following:

- Alice's Fish Market
- Alyssa Ann Sportfishing
- Atlantic Capes Fisheries
- Charterboat OH Brother
- Commercial Fisheries Research Foundation
- Coonamessett Farm Foundation
- Dong Energy
- Double D Charters
- Fisheries Survival Fund
- Fishermen's Dock Cooperative, Inc.
- Fishing Vessel Illusion
- Fishing Vessel Patriot
- Garden State Seafood Association
- Long Island Commercial Fishing Association
- Lund's Fisheries
- Massachusetts Division of Marine Fisheries
- Mid-Atlantic Fishery Management Council
- National Oceanic and Atmospheric Administration
- New England Fishery Management Council
- New York State Department of Environmental Conservation
- Other Offshore Wind Fisheries Liaisons
- Sea Keeper, LLC
- Seafreeze Shoreside, Inc.
- Surfside Foods, LLC
- Weejack Charters

In-person meetings with fisheries stakeholders and their representatives occurred at many events and through on-site meetings at or near fishing ports (Table 3).

| Date | Location |
|------------------|--------------------|
| June 16, 2017 | Greenport, NY |
| June 17, 2017 | Shinnecock, NY |
| June 23-24, 2017 | Shinnecock, NY |
| July 11, 2017 | Freeport, NY |
| July 12, 2017 | Shinnecock, NY |
| July 13, 2017 | Montauk, NY |
| July 14, 2017 | East Hampton, NY |
| July 15, 2017 | Shinnecock, NY |
| July 24, 2017 | Cape Cod, MA |
| July 24, 2017 | Narragansett, RI |
| July 25, 2017 | Fairhaven, MA |
| July 28, 2017 | Point Judith, RI |
| July 28, 2017 | Jamestown, RI |
| August 4, 2017 | Point Pleasant, NJ |
| August 15, 2017 | Cedar Beach, NY |
| August 18, 2017 | East Hampton, NY |
| August 21, 2017 | Patchogue, NY |
| August 28, 2017 | Belford, NJ |
| August 30, 2017 | Point Judith, RI |
| August 31, 2017 | New Bedford, MA |

3.4.3 Commercial Fishing Meetings

The State participated in numerous regional and local fisheries meetings to gather input from fisheries stakeholders (Table 4).

| Date | Meeting | Location |
|---|---|---------------------|
| November 15, 2016 | New York MRAC | East Setauket, NY |
| | | Port Washington, NY |
| December 12, 2016 | MAFMC | Baltimore, MD |
| January 17, 2017 | MRAC | East Setauket, NY |
| April 17, 2017 | MAFMC | Avalon, NJ |
| April 18, 2017 | MRAC | East Setauket, NY |
| May 10, 2017 | Fisheries Survival Fund | New York, NY |
| May 19, 2017 | Mid-Atlantic Regional Planning Body Ecologically Rich Areas Workshop | Dover, DE |
| May 31, 2017 | NYSERDA/NYSDEC/NYSDOS | Conference call |
| June 15, 2017 | NYSERDA/NYSDEC/NYSDOS/BOEM | Conference call |
| June 22, 2017 | East Hampton Trustees Meeting | East Hampton, NY |
| June 27, 2017 | Fisheries Survival Fund | New York, NY |
| August 9-10, 2017 | Fisheries Open House at MAFMC | Philadelphia, PA |
| August 16, 2017 | Fisheries Open House | Shinnecock, NY |
| August 17, 2017 | Fisheries Open House | Montauk, NY |
| August 28, 2017 | Fish & Fisheries Study Stakeholders | Webinars |
| Key: BOEM – Bureau of Ocean Ener MAFMC – Mid-Atlantic Fishery I MRAC – Marine Resources Adv | Management Council | |

Table 4 Fishery-Focused Meeting Dates and Locations for the New York State Offshore Wind Master Plan

NYSDEC – New York State Department of Environmental Conservation

NYSDOS – New York State Department of State

The State's representatives participating in fisheries outreach were also present at public outreach meetings (outlined in Sections 3 and 4.1) to engage with stakeholders expressing fisheries concerns. Additionally, three meetings identified in Table 4 were held in direct response to stakeholder feedback regarding concerns that time and locations of public meetings were not conducive for the schedules of active fisheries stakeholders. In response, NYSERDA coordinated with the MAFMC, NYSDEC, and stakeholders to hold several days of fisheries-focused open house meetings in August. Meetings were held during the MAFMC meeting in Philadelphia, PA, on August 8-9, 2017; in Shinnecock, NY, on August 17, 2017; and in Montauk, NY, on August 18, 2017. State representatives staffed these meetings for 8 to 11 hours per day, allowing stakeholders to visit at their convenience, ask questions, and provide input to the State.

3.4.4 Commercial Fishing Comments

In meetings, calls, and emails with fishermen and their representatives from ports from New Jersey to Massachusetts, many diverse ideas have been expressed, including the following points. Fishermen identified important fishing grounds on charts, as well as areas where they believed impacts of offshore wind may be minimized.

Fisheries stakeholders expressed concerns over the following potential issues:

- Access to fishing grounds
- Economic impacts on commercial fishing
- Thoroughness of consideration of public comments in development of plans to implement offshore wind energy development
- Cumulative effects of multiple offshore wind areas and regulatory actions
- Effects on fish and fishery resources
- Environmental impacts
- Safety, technical, and economic challenges regarding feasibility of fishing among turbine towers

Fisheries stakeholders made the following suggestions for enhancing the compatibility of offshore wind energy development and fishing:

- Fishermen want "a seat at the table" in planning, implementing, and operating offshore wind energy projects.
- Before construction, develop plans for implementing research and monitoring, using inputs from fishermen and scientists.
- Prior to construction, develop plans for identifying potential impacts, and for compensation in case such impacts occur. Compensation may focus on fishery enhancement for the benefit of affected fishermen.
- Arrange turbines in straight lines to reduce obstacles to towing trawls and dredges. A single straight line would be ideal, allowing towing on both sides. A few long, straight rows may be better than a square array of turbines.
- Align rows of turbines along a consistent water depth where feasible, since mobile gear is often towed along a consistent depth.
- Increased distance between turbines may make fishing among them more feasible.
- Several recreational fishermen believe that turbines will increase and improve fishing opportunities by providing structure that attracts fish.
- Bury cables at least 6 feet into the sediment.
- Minimize the number of cables across towing lanes between turbine rows.
- Consider lining up turbines along Loran or latitude/longitude lines, similar to reference lines that static and mobile gear fishermen use to reduce conflict (static gear between certain turbines as markers may be an alternative).
- In addition to latitude and longitude, provide information to fishermen using Loran reference lines since many continue using Loran reference frames.
- Consider employing fishermen and their vessels in service to construction and maintenance of offshore wind facilities

4. STAKEHOLDER OUTREACH - PUBLIC PARTICIPATION

Public participation is a fundamental part of the stakeholder outreach process. NYSERDA has conducted numerous public information meetings throughout the communities of interest, including targeted meetings with the commercial fishing industry. NYSERDA considers all comments received during the public outreach process in preparing the Master Plan. Comments and stakeholder discussions help determine the topics that should be studied and given careful consideration. Additionally, stakeholder feedback often provides more up-to-date information about marine resources that can be provided through existing datasets.

4.1 PUBLIC INFORMATION MEETINGS

4.1.1 Public Notifications

A range of notification tools were used during public outreach efforts to: (1) publicize the Master Planning process; (2) provide details on the times, dates, and locations of meetings; and (3) describe ways to comment/participate. The NYSERDA offshore wind webpage (https://www.nyserda.ny.gov/offshorewind) has served as the central repository for information to notify and update stakeholders throughout the project. The public website provides an option to join the mailing list, review information as it becomes available, stay current on upcoming events, and provide comments. Aside from updates to the public website and emails blasts to the mailing lists, public notification tools include mailings; phone calls to elected officials and community/industry leaders; newspaper display advertisements; digital advertisements; press releases; and social media (Table 5).

| Notification Method | July 2017 Meetings (Long Island) | August 2017 Meetings (New York City) |
|--|-------------------------------------|---|
| | Total for July Meetings | Total for August Meetings |
| Newspapers with paid advertisements | 13 | 16 |
| Paid print advertisements (days) | 16 | 17 |
| Paid digital advertisements (days) | 8 | 13 |

Table 5 Summary of Public Notifications for the NYS Offshore Wind Master Plan

Print ads for July public meetings appeared in the following papers: *East Hampton Star*; *Fire Island News*; *Long Island Business News*; *Long Island Herald*; *Newsday*; *The Wave*; *Islip Bulletin*; *Suffolk County News*; *Long Island Advance*; *Southampton Press* (Eastern and Western); *East Hampton Press*; and *Dan's Papers*. For July public meetings, online newspapers ran digital ads in communities along the south shore of Long Island. Total of 3,171,882 impressions (number of times the ad is displayed on a web page).

Print ads for August public meetings appeared in the following papers: New York Daily (Island Zone); Staten Island Advance; The Wave; Queens Chronicle (South, Southeast, and Eastern editions); Bay News/Brooklyn Graphic; Mil Basin/Marine Park Courier; Bay Ridge Courier; Times Ledger; South Shore Record; Rockaway Journal; Nassau Herald; Jewish Star; Queens Courier; Brooklyn Home Reporter; Brooklyn Spectator and Spectator News; and The Press of Southeast Queens. For August public meetings, online newspapers ran digital ads in communities along Staten Island, Southern portions of Brooklyn and Queens, and within the five towns of Nassau County. Total of 2,265,801 impressions (number of times the ad is displayed on a web page).

4.1.2 Public Information Meetings

NYSERDA held two sets of public information meetings (Table 6):

Table 6 Public Information Meeting Dates and Locations for the New York State Offshore Wind Master Plan

| Date | Location | |
|-----------------|--|--|
| July 10, 2017 | Long Island Association - Melville, New York | |
| July 11, 2017 | Long Beach Public Library - Long Beach, New York | |
| July 12, 2017 | Southampton Inn - Southampton, New York | |
| August 14, 2017 | Queens Library at Peninsula - Rockaway Beach, New York | |
| August 15, 2017 | New York Public Library, St. George Library Center - Staten Island, New York | |
| August 16, 2017 | New York Aquarium - Brooklyn, New York | |

The State employed a two-fold approach for each public information meeting, which were designed to enhance public understanding of the project and allow members of the public to identify issues and concerns they would like to see addressed in the Master Plan. All meetings included a prepared presentation given by NYSERDA offshore wind team leads with a facilitated question-and-answer session. The second portion of the meeting was the open-house portion during which attendees could speak individually with NYSERDA offshore wind team representatives and submit written and oral comments. Public meeting materials were made available in electronic data files available for download from the project website. Meetings ran from 6 pm to 8 pm to accommodate travel for regional community attendance, public transportation schedules, and peak hours for public attendance. Across all six public information meetings, a total of 475 individuals were counted in attendance, including federal and state elected officials, the media, city government agencies, NGOs, and local community planning groups.

4.1.3 Public Comments

Comments to support identification of a wind energy area for New York State to submit for BOEM consideration were received from elected officials, federal regulatory and state resource agencies, business and community leaders, organizations, and individuals. Comments received were provided through one or more of the following comment-submittal methods:

- In writing while attending one of the meetings
- Orally while attending one of the meetings
- Electronically via the project website (https://www.nyserda.ny.gov/offshorewind)
- Electronically via email

NYSERDA accepted comments relating to identification of a wind energy area for New York State to submit for BOEM consideration from June 22 to August 31, 2017. Table 7 summarizes the total public comments submitted through all methods made available to the public during the public outreach process.

| Method of Comment Submittal | Number of Comments Received |
|---|-----------------------------|
| Written Comments Submitted at Public Meetings | 17 |
| Oral Comments Received at Public Meetings | 84 |
| Comments Submitted via the Website | 61 |
| Comments Emailed | 1 |
| Signed Petition Emailed | 1,009 Signees |

| Table 7 Summary of Comment Type and Number of Comments Received | Table 7 | Summary of Comment | t Type and Number of Comments Received |
|---|---------|--------------------|--|
|---|---------|--------------------|--|

4.1.4 Summary of Public Comment Issues and Commenters

Table 8 provides a summary of comments received by issue or topic area across public outreach efforts. The primary topics identified include (1) a shift away from fossil fuels towards renewable energy; (2) labor/ jobs, supply chain development, and development of ports; (3) wildlife; and (4) general support for offshore wind. Overall, comments were supportive, with 79 comments in support of offshore wind, 72 comments posing questions with a neutral tone, and 12 comments with a negative view on offshore wind. Additionally, the majority of negative comments highlighted impact that should be mitigated rather than simply stating opposition to offshore wind.

| Topic/Issue/ConcernNumber of Times MentionedIn Support of Offshore Wind11. Shift from fossil fuels to renewable energy382. Labor/jobs, supply chain development, development of ports233. General support for offshore wind144. Need even higher gigawatt offshore wind goal125. Stakeholder engagement/community benefit agreements106. Wildlife67. Environment48. Permitting process39. Must consider locations closer to shore210. Commercial/recreational fishing211. Policy incentives212. Energy storage113. Shipping and navigation114. Concerns about robustness of data / technical analysis115. Nuclear bailout/other unrelated1Opposed to Offshore Wind33. Visual34. Wildlife25. Must consider locations closer to shore21. Impacts on the environment52. Commercial/recreational fishing43. Visual34. Wildlife25. Must consider locations closer to shore26. Stakeholder engagement/community benefit agreements17. Transmission18. Concerns about robustness of data/technical analysis1 | - | |
|---|---|----------|
| 1. Shift from fossil fuels to renewable energy382. Labor/jobs, supply chain development, development of ports233. General support for offshore wind144. Need even higher gigawatt offshore wind goal125. Stakeholder engagement/community benefit agreements106. Wildlife67. Environment48. Permitting process39. Must consider locations closer to shore210. Commercial/recreational fishing211. Policy incentives212. Energy storage113. Shipping and navigation114. Concerns about robustness of data / technical analysis115. Nuclear bailout/other unrelated1 Opposed to Offshore Wind 32. Commercial/recreational fishing43. Visual34. Wildlife25. Must consider locations closer to shore27. Transmission1 | Topic/Issue/Concern | of Times |
| 2. Labor/jobs, supply chain development, development of ports233. General support for offshore wind144. Need even higher gigawatt offshore wind goal125. Stakeholder engagement/community benefit agreements106. Wildlife67. Environment48. Permitting process39. Must consider locations closer to shore210. Commercial/recreational fishing211. Policy incentives212. Energy storage113. Shipping and navigation114. Concerns about robustness of data / technical analysis115. Nuclear bailout/other unrelated1 Opposed to Offshore Wind 33. Visual34. Wildlife25. Must consider locations closer to shore21. Impacts on the environment52. Commercial/recreational fishing43. Visual34. Wildlife25. Must consider locations closer to shore26. Stakeholder engagement/community benefit agreements17. Transmission1 | In Support of Offshore Wind | |
| 3. General support for offshore wind144. Need even higher gigawatt offshore wind goal125. Stakeholder engagement/community benefit agreements106. Wildlife67. Environment48. Permitting process39. Must consider locations closer to shore210. Commercial/recreational fishing211. Policy incentives212. Energy storage113. Shipping and navigation114. Concerns about robustness of data / technical analysis115. Nuclear bailout/other unrelated1 Opposed to Offshore Wind 31. Impacts on the environment52. Commercial/recreational fishing34. Wildlife25. Must consider locations closer to shore27. Transmission1 | 1. Shift from fossil fuels to renewable energy | 38 |
| 4. Need even higher gigawatt offshore wind goal125. Stakeholder engagement/community benefit agreements106. Wildlife67. Environment48. Permitting process39. Must consider locations closer to shore210. Commercial/recreational fishing211. Policy incentives212. Energy storage113. Shipping and navigation114. Concerns about robustness of data / technical analysis115. Nuclear bailout/other unrelated1 Opposed to Offshore Wind 52. Commercial/recreational fishing43. Visual34. Wildlife25. Must consider locations closer to shore26. Stakeholder engagement/community benefit agreements17. Transmission1 | 2. Labor/jobs, supply chain development, development of ports | 23 |
| 5. Stakeholder engagement/community benefit agreements106. Wildlife67. Environment48. Permitting process39. Must consider locations closer to shore210. Commercial/recreational fishing211. Policy incentives212. Energy storage113. Shipping and navigation114. Concerns about robustness of data / technical analysis115. Nuclear bailout/other unrelated1 Opposed to Offshore Wind 52. Commercial/recreational fishing43. Visual34. Wildlife25. Must consider locations closer to shore26. Stakeholder engagement/community benefit agreements17. Transmission1 | 3. General support for offshore wind | 14 |
| 6. Wildlife67. Environment48. Permitting process39. Must consider locations closer to shore210. Commercial/recreational fishing211. Policy incentives212. Energy storage113. Shipping and navigation114. Concerns about robustness of data / technical analysis115. Nuclear bailout/other unrelated1Opposed to Offshore Wind1. Impacts on the environment52. Commercial/recreational fishing43. Visual34. Wildlife25. Must consider locations closer to shore26. Stakeholder engagement/community benefit agreements17. Transmission1 | 4. Need even higher gigawatt offshore wind goal | 12 |
| 7. Environment48. Permitting process39. Must consider locations closer to shore210. Commercial/recreational fishing211. Policy incentives212. Energy storage113. Shipping and navigation114. Concerns about robustness of data / technical analysis115. Nuclear bailout/other unrelated1Opposed to Offshore Wind1. Impacts on the environment52. Commercial/recreational fishing43. Visual34. Wildlife25. Must consider locations closer to shore26. Stakeholder engagement/community benefit agreements17. Transmission1 | 5. Stakeholder engagement/community benefit agreements | 10 |
| 8. Permitting process39. Must consider locations closer to shore210. Commercial/recreational fishing211. Policy incentives212. Energy storage113. Shipping and navigation114. Concerns about robustness of data / technical analysis115. Nuclear bailout/other unrelated1Opposed to Offshore Wind1. Impacts on the environment52. Commercial/recreational fishing43. Visual34. Wildlife25. Must consider locations closer to shore26. Stakeholder engagement/community benefit agreements17. Transmission1 | 6. Wildlife | 6 |
| 9. Must consider locations closer to shore210. Commercial/recreational fishing211. Policy incentives212. Energy storage113. Shipping and navigation114. Concerns about robustness of data / technical analysis115. Nuclear bailout/other unrelated1Opposed to Offshore Wind1. Impacts on the environment52. Commercial/recreational fishing43. Visual34. Wildlife25. Must consider locations closer to shore26. Stakeholder engagement/community benefit agreements17. Transmission1 | 7. Environment | 4 |
| 10. Commercial/recreational fishing211. Policy incentives212. Energy storage113. Shipping and navigation114. Concerns about robustness of data / technical analysis115. Nuclear bailout/other unrelated1Opposed to Offshore Wind1. Impacts on the environment52. Commercial/recreational fishing43. Visual34. Wildlife25. Must consider locations closer to shore26. Stakeholder engagement/community benefit agreements1 | 8. Permitting process | 3 |
| 11. Policy incentives212. Energy storage113. Shipping and navigation114. Concerns about robustness of data / technical analysis115. Nuclear bailout/other unrelated1Opposed to Offshore Wind1. Impacts on the environment52. Commercial/recreational fishing43. Visual34. Wildlife25. Must consider locations closer to shore26. Stakeholder engagement/community benefit agreements17. Transmission1 | 9. Must consider locations closer to shore | 2 |
| 12. Energy storage113. Shipping and navigation114. Concerns about robustness of data / technical analysis115. Nuclear bailout/other unrelated1Opposed to Offshore Wind1. Impacts on the environment52. Commercial/recreational fishing43. Visual34. Wildlife25. Must consider locations closer to shore26. Stakeholder engagement/community benefit agreements17. Transmission1 | 10. Commercial/recreational fishing | 2 |
| 13. Shipping and navigation114. Concerns about robustness of data / technical analysis115. Nuclear bailout/other unrelated1Opposed to Offshore Wind1. Impacts on the environment52. Commercial/recreational fishing43. Visual34. Wildlife25. Must consider locations closer to shore26. Stakeholder engagement/community benefit agreements17. Transmission1 | 11. Policy incentives | 2 |
| 14. Concerns about robustness of data / technical analysis115. Nuclear bailout/other unrelated1 Opposed to Offshore Wind 11. Impacts on the environment52. Commercial/recreational fishing43. Visual34. Wildlife25. Must consider locations closer to shore26. Stakeholder engagement/community benefit agreements17. Transmission1 | 12. Energy storage | 1 |
| 15. Nuclear bailout/other unrelated1 Opposed to Offshore Wind 11. Impacts on the environment52. Commercial/recreational fishing43. Visual34. Wildlife25. Must consider locations closer to shore26. Stakeholder engagement/community benefit agreements17. Transmission1 | 13. Shipping and navigation | 1 |
| Opposed to Offshore Wind1. Impacts on the environment52. Commercial/recreational fishing43. Visual34. Wildlife25. Must consider locations closer to shore26. Stakeholder engagement/community benefit agreements17. Transmission1 | 14. Concerns about robustness of data / technical analysis | 1 |
| 1. Impacts on the environment52. Commercial/recreational fishing43. Visual34. Wildlife25. Must consider locations closer to shore26. Stakeholder engagement/community benefit agreements17. Transmission1 | 15. Nuclear bailout/other unrelated | 1 |
| 2. Commercial/recreational fishing43. Visual34. Wildlife25. Must consider locations closer to shore26. Stakeholder engagement/community benefit agreements17. Transmission1 | Opposed to Offshore Wind | |
| 3. Visual34. Wildlife25. Must consider locations closer to shore26. Stakeholder engagement/community benefit agreements17. Transmission1 | 1. Impacts on the environment | 5 |
| 4. Wildlife 2 5. Must consider locations closer to shore 2 6. Stakeholder engagement/community benefit agreements 1 7. Transmission 1 | 2. Commercial/recreational fishing | 4 |
| 5. Must consider locations closer to shore26. Stakeholder engagement/community benefit agreements17. Transmission1 | 3. Visual | 3 |
| 6. Stakeholder engagement/community benefit agreements17. Transmission1 | 4. Wildlife | 2 |
| 7. Transmission 1 | 5. Must consider locations closer to shore | 2 |
| | 6. Stakeholder engagement/community benefit agreements | 1 |
| 8. Concerns about robustness of data/technical analysis 1 | 7. Transmission | 1 |
| | 8. Concerns about robustness of data/technical analysis | 1 |

Table 8 Comment Issue Summary from Public Comments for the New York State Offshore Wind Master Plan

| Topic/Issue/Concern | Number of Times Mentioned |
|---|---------------------------------|
| Neutral (General Questions) | |
| General technology and siting questions (lifespan of turbines, turbine siting, substation siting, etc.) | 13 |
| 2. Wildlife | 12 |
| 3. Labor/jobs, supply chain development, development of ports | 12 |
| 4. Permitting process | 10 |
| 5. Consumer/ratepayer | 8 |
| 6. Commercial/recreational fishing | 6 |
| 7. Policy incentives | 5 |
| 8. Reliability | 4 |
| 9. Transmission | 3 |
| 10. Robustness of data/technical analysis | 3 |
| 11. Stakeholder engagement/Community benefit agreements | 2 |
| 12. Health and safety | 2 |
| 13. Interference with other offshore projects | 2 |
| 14. Security | 2 |
| 15. European experience | 2 |
| 16. Nuclear bailout/other unrelated | 2 |
| 17. Need even higher gigawatt offshore wind goal | 1 |
| 18. Shift from fossil fuels to renewable energy | 1 |
| 19. Environment | 1 |
| 20. Energy storage | 1 |
| 21. MetOcean | 1 |
| 22. Visual | 1 |

Additionally, NYSERDA received one petition submitted by the National Wildlife Federation on behalf of 1,009 signees. The petition stated support of New York's offshore wind goals, citing environmental, health, and economic benefits.

Public meetings successfully educated communities about offshore wind, provided details of the Master Plan studies and surveys, delivered information on potential public input opportunities, and addressed concerns and/or questions. NYSERDA learned that most community members were supportive of offshore wind, especially due to the increase in job creation and transition from fossil fuels. In fact, several community members expressed a desire for a higher state goal regarding production of electricity from offshore wind. NYSERDA also learned that the major concerns from communities were environmental impacts and commercial/recreational fishing.

5. ATTACHMENTS

5.1 ATTACHMENT 1: AGENCY MEETINGS

| Agency | Type of Meeting | Date |
|--|--------------------------------|---|
| Federal Agencies | | · |
| ВОЕМ | In person | October 26, 2017 |
| BOEM | In person | May 9, 2017 |
| Department of Defense | Webinar | May 12, 2017 |
| NOAA | Conference call | June 6, 2017 |
| NOAA | Conference call | July 17, 2017 |
| U.S. Coast Guard | Conference call | July 27, 2017 |
| Department of Defense | Conference call | July 27, 2017 |
| BOEM | In person | September 22, 2017 |
| BOEM | Conference calls | Weekly, throughout the planning process |
| State Agencies | | · |
| NYSDEC, NYSDOS, NYSDPS, New York State Parks, Recreation and Historic Preservation, Empire State Development, New York State Department of Labor | Webinar | April 26, 2017 |
| NYSDEC; NYSDOS; NYSDPS; Office of Parks, Recreation and Historic Preservation; Empire State Development; Department of Labor; NYSOGS; LIPA; NYPA | Webinar | May 11, 2017 |
| NYSDEC, NYSDOS | Conference Call | May 31, 2017 |
| New York State Department of Labor, Empire State Development | Conference Call | July 12, 2017 |
| NYSDOS | In-person | September 7, 2017 |
| NYSDPS | In-person | September 7, 2017 |
| NYSDEC | In-person | September 8, 2017 |
| LIPA | In-person | September 8, 2017 |
| New York State Executive Chamber, NYSDEC, NYDOS, NYSDPS, LIPA | In-person / Conference Call | September 12, 2017 |
| Key: AWEA – American Wind Energy Association BOEM – Bureau of Ocean Energy Management LIPA – Long Island Power Authority NOAA – New York Power Authority NYPA – New York Power Authority NYSDEC – New York State Department of Environmental Conservat NYSDOS – New York State Department of State NYSDPS – New York State Department of Public Service NYSOGS – New York State Office of General Services | ion | |

5.2 ATTACHMENT 2: ELECTED OFFICIALS CONTACT LIST

| Affiliation | Elected Official |
|-------------------------------|------------------------------------|
| United States Officials | |
| U.S. Senate | Senator Charles Schumer |
| U.S. Senate | Senator Kristen Gillibrand |
| U.S. House of Representatives | Representative Yvette Clarke |
| U.S. House of Representatives | Representative Joseph Crowley |
| U.S. House of Representatives | Representative Daniel Donovan, Jr. |
| U.S. House of Representatives | Representative Eliot Engel |
| U.S. House of Representatives | Representative Adriano Espaillat |
| U.S. House of Representatives | Representative Hakeem Jeffries |
| U.S. House of Representatives | Representative Peter King |
| U.S. House of Representatives | Representative Carolyn Maloney |
| U.S. House of Representatives | Representative Gregory Meeks |
| U.S. House of Representatives | Representative Grace Meng |
| U.S. House of Representatives | Representative Jerrold Nadler |
| U.S. House of Representatives | Representative Kathleen Rice |
| U.S. House of Representatives | Representative José Serrano |
| U.S. House of Representatives | Representative Thomas Suozzi |
| U.S. House of Representatives | Representative Nydia Velázquez |
| U.S. House of Representatives | Representative Lee Zeldin |
| New York State Officials | |
| New York State Senate | State Senator Joseph Addabbo, Jr. |
| New York State Senate | State Senator Marisol Alcantara |
| New York State Senate | State Senator Tony Avella |
| New York State Senate | State Senator Jamaal Bailey |
| New York State Senate | State Senator Brian Benjamin |
| New York State Senate | State Senator Philip Boyle |
| New York State Senate | State Senator John Brooks |
| New York State Senate | State Senator Leroy Comrie |
| New York State Senate | State Senator Thomas Croci |
| New York State Senate | State Senator Rubén Díaz, Sr. |
| New York State Senate | State Senator Martin Malave Dilan |
| New York State Senate | State Senator Simcha Felder |
| New York State Senate | State Senator John Flanagan |
| New York State Senate | State Senator Michael Gianaris |
| New York State Senate | State Senator Martin Golden |
| New York State Senate | State Senator Jesse Hamilton |
| New York State Senate | State Senator Kemp Hannon |
| New York State Senate | State Senator Brad Hoylman |
| New York State Senate | State Senator Andrew Lanza |

| Affiliation | Elected Official |
|-------------------------|-------------------------------------|
| New York State Senate | State Senator Kenneth P. LaValle |
| New York State Senate | State Senator Todd Kaminsky |
| New York State Senate | State Senator Jeffrey D. Klein |
| New York State Senate | State Senator Liz Krueger |
| New York State Senate | State Senator Carl Marcellino |
| New York State Senate | State Senator Velmanette Montgomery |
| New York State Senate | State Senator Kevin S. Parker |
| New York State Senate | State Senator Jose Peralta |
| New York State Senate | State Senator Roxanne Persaud |
| New York State Senate | State Senator Elaine Phillips |
| New York State Senate | State Senator Gustavo Rivera |
| New York State Senate | State Senator James Sanders, Jr. |
| New York State Senate | State Senator Diane Savino |
| New York State Senate | State Senator José M. Serrano |
| New York State Senate | State Senator Daniel Squadron |
| New York State Senate | State Senator Toby Ann Stavisky |
| New York State Assembly | Assembly Member Peter Abbate |
| New York State Assembly | Assembly Member Carmen Arroyo |
| New York State Assembly | Assembly Member Jeffrion Aubry |
| New York State Assembly | Assembly Member Brian Barnwell |
| New York State Assembly | Assembly Member Charles Barron |
| New York State Assembly | Assembly Member Michael Benedetto |
| New York State Assembly | Assembly Member Rodneyse Bichotte |
| New York State Assembly | Assembly Member Michael Blake |
| New York State Assembly | Assembly Member Edward Braunstein |
| New York State Assembly | Assembly Member Robert Carroll |
| New York State Assembly | Assembly Member Ronald Castorina |
| New York State Assembly | Assembly Member William Colton |
| New York State Assembly | Assembly Member Vivian Cook |
| New York State Assembly | Assembly Member Marcos Crespo |
| New York State Assembly | Assembly Member Brian Curran |
| New York State Assembly | Assembly Member Michael Cusick |
| New York State Assembly | Assembly Member Steven Cymbrowitz |
| New York State Assembly | Assembly Member Anthony D'Urso |
| New York State Assembly | Assembly Member Maritza Davila |
| New York State Assembly | Assembly Member Michael DenDekker |
| New York State Assembly | Assembly Member Carmen De La Rosa |
| New York State Assembly | Assembly Member Inez Dickens |
| New York State Assembly | Assembly Member Erik Dilan |

| Affiliation | Elected Official |
|-------------------------|--------------------------------------|
| New York State Assembly | Assembly Member Jeffrey Dinowitz |
| New York State Assembly | Assembly Member Steven Englebright |
| New York State Assembly | Assembly Member Herman Farrell |
| New York State Assembly | Assembly Member Michael Fitzpatrick |
| New York State Assembly | Assembly Member Andrew Garbarino |
| New York State Assembly | Assembly Member Mark Gjonaj |
| New York State Assembly | Assembly Member Deborah Glick |
| New York State Assembly | Assembly Member Richard Gottfried |
| New York State Assembly | Assembly Member Alfred Graf |
| New York State Assembly | Assembly Member Pamela Harris |
| New York State Assembly | Assembly Member Carl Heastie |
| New York State Assembly | Assembly Member Andrew Hevesi |
| New York State Assembly | Assembly Member Dov Hikind |
| New York State Assembly | Assembly Member Earlene Hooper |
| New York State Assembly | Assembly Member Alicia Hyndman |
| New York State Assembly | Assembly Member Brian Kavanagh |
| New York State Assembly | Assembly Member Ron Kim |
| New York State Assembly | Assembly Member Christine Pellegrino |
| New York State Assembly | Assembly Member Victor M. Pichardo |
| New York State Assembly | Assembly Member Kimberly Jean-Pierre |
| New York State Assembly | Assembly Member Latoya Joyner |
| New York State Assembly | Assembly Member Charles Lavine |
| New York State Assembly | Assembly Member Joseph Lentol |
| New York State Assembly | Assembly Member Chad Lupinacci |
| New York State Assembly | Assembly Member Nicole Malliotakis |
| New York State Assembly | Assembly Member David McDonough |
| New York State Assembly | Assembly Member Thomas McKevitt |
| New York State Assembly | Assembly Member Melissa Miller |
| New York State Assembly | Assembly Member Michael Miller |
| New York State Assembly | Assembly Member Michael Montesano |
| New York State Assembly | Assembly Member Walter Mosley |
| New York State Assembly | Assembly Member Francisco Moya |
| New York State Assembly | Assembly Member Dean Murray |
| New York State Assembly | Assembly Member Yuh-Line Niou |
| New York State Assembly | Assembly Member Catherine Nolan |
| New York State Assembly | Assembly Member Daniel O'Donnell |
| New York State Assembly | Assembly Member Félix Ortiz |
| New York State Assembly | Assembly Member Anthony Palumbo |
| New York State Assembly | Assembly Member N. Nick Perry |
| New York State Assembly | Assembly Member Stacey Pheffer Amato |

| Affiliation | Elected Official |
|-------------------------|------------------------------------|
| New York State Assembly | Assembly Member Dan Quart |
| New York State Assembly | Assembly Member Edward Ra |
| New York State Assembly | Assembly Member Andrew Raia |
| New York State Assembly | Assembly Member Philip Ramos |
| New York State Assembly | Assembly Member Diana Richardson |
| New York State Assembly | Assembly Member Jose Rivera |
| New York State Assembly | Assembly Member Robert Rodriguez |
| New York State Assembly | Assembly Member Linda Rosenthal |
| New York State Assembly | Assembly Member Nily Rozic |
| New York State Assembly | Assembly Member Rebecca Seawright |
| New York State Assembly | Assembly Member Luis R. Sepúlveda |
| New York State Assembly | Assembly Member Michael Simanowitz |
| New York State Assembly | Assembly Member Jo Anne Simon |
| New York State Assembly | Assembly Member Aravella Simotas |
| New York State Assembly | Assembly Member Michaelle Solages |
| New York State Assembly | Assembly Member Michele Titus |
| New York State Assembly | Assembly Member Fred Thiele |
| New York State Assembly | Assembly Member Matthew Titone |
| New York State Assembly | Assembly Member Clyde Vanel |
| New York State Assembly | Assembly Member Latrice Walker |
| New York State Assembly | Assembly Member Helene Weinstein |
| New York State Assembly | Assembly Member David Weprin |
| New York State Assembly | Assembly Member Jaime Williams |
| New York State Assembly | Assembly Member Tremaine Wright |
| Local Officials | 1 |
| City of Long Beach | City Manager Jack Schnirman |
| City of Glen Cove | Mayor Reginald Spinello |
| New York City Council | Council Member Deborah Rose |
| New York City Council | Council Member Eric Ulrich |
| New York City Council | Council Member Mark Treyger |
| Town of Babylon | Supervisor Rick Schaffer |
| Town of Brookhaven | Supervisor Ed Romaine |
| Town of East Hampton | Supervisor Larry Cantwell |
| Town of Hempstead | Supervisor Anthony Santino |
| Town of Huntington | Supervisor Frank Petrone |
| Town of Islip | Supervisor Angie Carpenter |
| Town of North Hempstead | Supervisor Judi Bosworth |
| Town of Oyster Bay | Supervisor Joe Saladino |
| Town of Riverhead | Supervisor Sean Walter |
| Town of Shelter Island | Supervisor James Dougherty |

| Affiliation | Elected Official |
|---|---------------------------------|
| Town of Smithtown | Supervisor Patrick Vecchio |
| Town of Southampton | Supervisor Jay Schneiderman |
| Town of Southold | Supervisor Scott Russell |
| Brooklyn Community Board 13 | District Manager Eddie Mark |
| Brooklyn Community Board 13 | Barbara Santonas |
| Brooklyn Community Board 13 | Shirley Grant |
| Brooklyn Borough President's Office | Borough President Eric Adams |
| Staten Island Community Board 1 | District Manager Joseph Carroll |
| Staten Island Community Board 1 | Lisa Crosby |
| Staten Island Community Board 1 | Linda Maffeo |
| Staten Island Borough President's Office | Borough President James Oddo |
| Queens Community Board 14 | District Manager Jonathan Gaska |
| Queens Community Board 14 | Mary Dunning |
| Queens Community Board 14 | Deborah Somme |
| Queens Borough President's Office | Borough President Melinda Katz |

5.3 ATTACHMENT 3: LABOR LEADERS MEETINGS

| Meeting Attendees Date | | | |
|--|--|--|--|
| Long Island Labor Leaders Roundtable July 27, 2017 | | | |
| NYSERDA | | | |
| Long Island Federation of Labor | | | |
| Building Trades Council of Nassau and Suffolk Counties | | | |
| International Brotherhood of Electrical Workers - International | | | |
| International Brotherhood of Electrical Workers Local 25 | | | |
| International Brotherhood of Electrical Workers Local 1049 | | | |
| District Council 9 Painters and Allied Trades | | | |
| Operating Engineers Local 138 | | | |
| Steamfitters Local 638 | | | |
| General Building Laborers Local 66 | | | |
| Sheet Metal Workers Local 28 | | | |
| New York City District Council of Carpenters | | | |
| Teamsters Local 282 | | | |
| Ironworkers Local 361 | | | |
| Workforce Development Institute | | | |
| Opportunities Long Island | | | |
| New York City Labor Leaders Roundtable August 31, 2017 | | | |
| NYSERDA | | | |
| New York State Executive Chamber | | | |
| New York State Department of Labor | | | |
| International Union of Operating Engineers Local 30 | | | |
| Utility Workers Union of America Local 1-2 | | | |
| New York State Incarcerated Workers Organizing Committee | | | |
| Millwright and Machinery Erectors Local Union 740 | | | |
| New York City District Council of Carpenters | | | |
| New York City District Council of Carpenters Dockbuilders Local 1556 | | | |
| 32BJ Service Employees International Union | | | |
| International Association of Heat and Frost Insulators and Allied Workers Local 12 | | | |
| International Brotherhood of Electrical Workers - International | | | |
| International Brotherhood of Electrical Workers Local 3 | | | |
| Workforce Development Institute | | | |
| Construction and General Building Laborers Local 79 | | | |

APPENDIX B. OCS BLOCKS LIST (FULL AND PARTIAL)

| # | Official Protraction | Block Number | Partial Block (Aliquot) Designation | Quantity of Aliquots | |
|----|-----------------------------|-----------------|--|-------------------------|--|
| | East Area for Consideration | | | | |
| 1 | NK18-12 | 6719 | L,N,O,P | 4 | |
| 2 | NK18-12 | 6720 | I,J,K,L,M,N,O,P | 8 | |
| 3 | NK18-12 | 6721 | E,F,G,H,I,J,K,L,M,N,O,P | 12 | |
| 4 | NK18-12 | 6722 | E,F,G,H,I,J,K,L,M,N,O,P | 12 | |
| 5 | NK18-12 | 6723 | E,F,I,J,K,M,N,O | 8 | |
| 6 | NK18-12 | 6767 | L,N,O,P | 4 | |
| 7 | NK18-12 | 6768 | D,F,G,H,I,J,K,L,M,N,O,P | 12 | |
| 8 | NK18-12 | 6769 | A-P | 16 | |
| 9 | NK18-12 | 6770 | A-P | 16 | |
| 10 | NK18-12 | 6771 | A-P | 16 | |
| 11 | NK18-12 | 6772 | A-P | 16 | |
| 12 | NK18-12 | 6773 | A-P | 16 | |
| 13 | NK18-12 | 6774 | I,M,N | 3 | |
| 14 | NK18-12 | 6815 | Р | 1 | |
| 15 | NK18-12 | 6816 | D,F,G,H,I,J,K,L,M,N,O,P | 12 | |
| 16 | NK18-12 | 6817 | A-P | 16 | |
| 17 | NK18-12 | 6818 | A-P | 16 | |
| 18 | NK18-12 | 6819 | A-P | 16 | |
| 19 | NK18-12 | 6820 | A-P | 16 | |
| 20 | NK18-12 | 6821 | A-P | 16 | |
| 21 | NK18-12 | 6822 | A-P | 16 | |
| 22 | NK18-12 | 6823 | A-P | 16 | |
| 23 | NK18-12 | 6824 | A,B,E,F,I,J,M,N | 8 | |
| 24 | NK18-12 | 6864 | Р | 1 | |
| 25 | NK18-12 | 6865 | C,D,F,G,H,I,J,K,L,M,N,O,P | 13 | |
| 26 | NK18-12 | 6866 | A-P | 16 | |
| 27 | NK18-12 | 6867 | A-P | 16 | |
| 28 | NK18-12 | 6868 | A-P | 16 | |
| 29 | NK18-12 | 6869 | A-P | 16 | |
| 30 | NK18-12 | 6870 | A-P | 16 | |
| 31 | NK18-12 | 6871 | A-P | 16 | |
| 32 | NK18-12 | 6872 | A-P | 16 | |
| 33 | NK18-12 | 6873 | A-P | 16 | |
| 34 | NK18-12 | 6874 | А | 1 | |

| # | Official | Block | Partial Block (Aliquot) | Quantity of |
|-----------------------------|-------------|--------|-------------------------------|--------------------|
| | Protraction | Number | Designation | Aliquots |
| East Area for Consideration | | | | |
| 35 | NK18-12 | 6914 | C,D,F,G,H,I,J,K,L,N,O,P | 12 |
| 36 | NK18-12 | 6915 | A-P | 16 |
| 37 | NK18-12 | 6916 | A-P | 16 |
| 38 | NK18-12 | 6917 | A-P | 16 |
| 39 | NK18-12 | 6918 | A-P | 16 |
| 40 | NK18-12 | 6919 | A-P | 16 |
| 41 | NK18-12 | 6920 | A-P | 16 |
| 42 | NK18-12 | 6921 | A-P | 16 |
| 43 | NK18-12 | 6922 | A-P | 16 |
| 44 | NK18-12 | 6923 | A-P | 16 |
| 45 | NK18-12 | 6924 | A,E,F,I,J,K,M,N,O,P | 10 |
| 46 | NK18-12 | 6964 | C,D,H | 3 |
| 47 | NK18-12 | 6965 | A,B,C,D,E,F,G,H,J,K,L,O,P | 13 |
| 48 | NK18-12 | 6966 | A-P | 16 |
| 49 | NK18-12 | 6967 | A-P | 16 |
| 50 | NK18-12 | 6968 | A-P | 16 |
| 51 | NK18-12 | 6969 | A-P | 16 |
| 52 | NK18-12 | 6970 | A-P | 16 |
| 53 | NK18-12 | 6971 | A-P | 16 |
| 54 | NK18-12 | 6972 | A-P | 16 |
| 55 | NK18-12 | 6973 | A-P | 16 |
| 56 | NK18-12 | 6974 | A-P | 16 |
| 57 | NK18-12 | 6975 | A,E,F,I,J,K,M,N,O,P | 10 |
| 58 | NK18-12 | 7015 | D | 1 |
| 59 | NK18-12 | 7016 | A,B,C,D,F,G,H,K,L,P | 10 |
| 60 | NK18-12 | 7017 | A-P | 16 |
| 61 | NK18-12 | 7018 | A-P | 16 |
| 62 | NK18-12 | 7019 | A-P | 16 |
| 63 | NK18-12 | 7020 | A-P | 16 |
| 64 | NK18-12 | 7021 | A-P | 16 |
| 65 | NK18-12 | 7022 | A-P | 16 |
| 66 | NK18-12 | 7023 | A,B,C,D,E,F,G,H,I,J | 10 |
| 67 | NK18-12 | 7024 | A,B,C,D,E,F,G,H | 8 |
| 68 | NK18-12 | 7025 | A,B,E | 3 |
| 69 | NK18-12 | 7067 | B,C,D,G,H,L | 6 |
| 70 | NK18-12 | 7068 | A,B,C,D,E,F,G,H,I,J,K,L,N,O,P | 15 |
| 71 | NK18-12 | 7069 | A-P | 16 |
| 72 | NK18-12 | 7070 | A-P | 16 |
| 73 | NK18-12 | 7071 | A-P | 16 |

| # | Official | Block | Partial Block (Aliquot) | Quantity of | |
|----------|-----------------------------|-----------|-------------------------------|--------------------|--|
| | Protraction | Number | Designation | Aliquots | |
| | East Area for Consideration | | | | |
| 74 | NK18-12 | 7072 | A,B,C,E,F,G,I,J,K,L,M,N,O,P | 14 | |
| 75 | NK18-12 | 7073 | М | 1 | |
| 76 | NK18-12 | 7118 | C,D,H | 3 | |
| 77 | NK18-12 | 7119 | A,B,C,D,E,F,G,H,I,J,K,L,O,P | 14 | |
| 78 | NK18-12 | 7120 | A-P | 16 | |
| 79 | NK18-12 | 7121 | A-P | 16 | |
| 80 | NK18-12 | 7122 | A-P | 16 | |
| 81 | NK18-12 | 7123 | A,B,E,F,I,J,K,M,N,O | 10 | |
| 82 | NJ18-03 | 6021 | A-P | 16 | |
| 83 | NJ18-03 | 6019 | D | 1 | |
| 84 | NJ18-03 | 6020 | A,B,C,D,E,F,G,H,I,J,K,L,P | 13 | |
| 85 | NJ18-03 | 6022 | A,B,C,D,E,F,G,H,I,J,K,M,N | 13 | |
| 86 | NJ18-03 | 6023 | А | 1 | |
| 87 | NJ18-03 | 6071 | B,C,D,G,H,L | 6 | |
| 88 | NJ18-03 | 6072 | A,B,E,I | 4 | |
| Quantity | y of Aliquots in I | ast Area | | 1,027 | |
| | | | | | |
| | | West Area | a for Consideration | _ | |
| 1 | NK18-12 | 7005 | Ν | 1 | |
| 2 | NK18-12 | 7055 | B,C,D,F,G,H,J,K,L,N,O,P | 12 | |
| 3 | NK18-12 | 7056 | E,I,J,M,N,O | 6 | |
| 4 | NK18-12 | 7105 | B,C,D,F,G,H,I,J,K,L,M,N,O,P | 14 | |
| 5 | NK18-12 | 7106 | A-P | 16 | |
| 6 | NK18-12 | 7107 | A,E,F,G,I,J,K,L,M,N,O,P | 12 | |
| 7 | NK18-12 | 7108 | М | 1 | |
| 8 | NJ18-03 | 6005 | B,C,D,F,G,H,J,K,L,N,O,P | 12 | |
| 9 | NJ18-03 | 6006 | A-P | 16 | |
| 10 | NJ18-03 | 6007 | A-P | 16 | |
| 11 | NJ18-03 | 6008 | A,E,F,I,J,M,N,O | 8 | |
| 12 | NJ18-03 | 6055 | B,C,D,G,H,K,L,O,P | 9 | |
| 13 | NJ18-03 | 6056 | A-P | 16 | |
| 14 | NJ18-03 | 6057 | A-P | 16 | |
| 15 | NJ18-03 | 6058 | A-P | 16 | |
| 16 | NJ18-03 | 6059 | E,I,M,N | 4 | |
| 17 | NJ18-03 | 6105 | C,D,G,H,K,L,P | 7 | |
| 18 | NJ18-03 | 6106 | A-P | 16 | |
| 19 | NJ18-03 | 6107 | A-P | 16 | |
| 20 | NJ18-03 | 6108 | A-P | 16 | |
| 21 | NJ18-03 | 6109 | A,B,C,E,F,G,H,I,J,K,L,M,N,O,P | 15 | |

| # | Official | Block | Partial Block (Aliquot) | Quantity of |
|-----------------------------|-------------|--------|-------------------------------|--------------------|
| | Protraction | Number | Designation | Aliquots |
| West Area for Consideration | | | | |
| 22 | NJ18-03 | 6110 | I,M,N | 3 |
| 23 | NJ18-03 | 6155 | D,H,L,P | 4 |
| 24 | NJ18-03 | 6156 | A-P | 16 |
| 25 | NJ18-03 | 6157 | A-P | 16 |
| 26 | NJ18-03 | 6158 | A-P | 16 |
| 27 | NJ18-03 | 6159 | A-P | 16 |
| 28 | NJ18-03 | 6160 | A,B,C,E,F,G,H,I,J,K,L,M,N,O,P | 15 |
| 29 | NJ18-03 | 6161 | I,M,N | 3 |
| 30 | NJ18-03 | 6206 | A-P | 16 |
| 31 | NJ18-03 | 6207 | A-P | 16 |
| 32 | NJ18-03 | 6208 | A-P | 16 |
| 33 | NJ18-03 | 6209 | A-P | 16 |
| 34 | NJ18-03 | 6210 | A-P | 16 |
| 35 | NJ18-03 | 6211 | A,B,C,E,F,G,I,J,K,L,M,N,O,P | 14 |
| 36 | NJ18-03 | 6212 | М | 1 |
| 37 | NJ18-03 | 6256 | A-P | 16 |
| 38 | NJ18-03 | 6257 | A-P | 16 |
| 39 | NJ18-03 | 6258 | A-P | 16 |
| 40 | NJ18-03 | 6259 | A-P | 16 |
| 41 | NJ18-03 | 6260 | A-P | 16 |
| 42 | NJ18-03 | 6261 | A-P | 16 |
| 43 | NJ18-03 | 6262 | A,B,E,F,G,I,J,K,L,M,N,O,P | 13 |
| 44 | NJ18-03 | 6263 | М | 1 |
| 45 | NJ18-03 | 6306 | A-P | 16 |
| 46 | NJ18-03 | 6307 | A-P | 16 |
| 47 | NJ18-03 | 6308 | A-P | 16 |
| 48 | NJ18-03 | 6309 | A-P | 16 |
| 49 | NJ18-03 | 6310 | A-P | 16 |
| 50 | NJ18-03 | 6311 | A-P | 16 |
| 51 | NJ18-03 | 6312 | A-P | 16 |
| 52 | NJ18-03 | 6313 | A,B,E,F,G,I,J,K,L,M,N,O,P | 13 |
| 53 | NJ18-03 | 6314 | М | 1 |
| 54 | NJ18-03 | 6355 | D,H,L,P | 4 |
| 55 | NJ18-03 | 6356 | A-P | 16 |
| 56 | NJ18-03 | 6357 | A-P | 16 |
| 57 | NJ18-03 | 6358 | A-P | 16 |
| 58 | NJ18-03 | 6359 | A-P | 16 |
| 59 | NJ18-03 | 6360 | A-P | 16 |

| # | Official | Block | Partial Block (Aliquot) | Quantity of |
|-----------------------------|-------------|--------|-------------------------|--------------------|
| | Protraction | Number | Designation | Aliquots |
| West Area for Consideration | | | | |
| 60 | NJ18-03 | 6361 | A-P | 16 |
| 61 | NJ18-03 | 6362 | A-P | 16 |
| 62 | NJ18-03 | 6363 | A-P | 16 |
| 63 | NJ18-03 | 6364 | A,E,I,M | 4 |
| 64 | NJ18-03 | 6405 | D,H,L,P | 4 |
| 65 | NJ18-03 | 6406 | A-P | 16 |
| 66 | NJ18-03 | 6407 | A-P | 16 |
| 67 | NJ18-03 | 6408 | A-P | 16 |
| 68 | NJ18-03 | 6409 | A-P | 16 |
| 69 | NJ18-03 | 6410 | A-P | 16 |
| 70 | NJ18-03 | 6411 | A-P | 16 |
| 71 | NJ18-03 | 6412 | A-P | 16 |
| 72 | NJ18-03 | 6413 | A-P | 16 |
| 73 | NJ18-03 | 6414 | A,E,I,M | 4 |
| 74 | NJ18-03 | 6455 | D,H,L,P | 4 |
| 75 | NJ18-03 | 6456 | A-P | 16 |
| 76 | NJ18-03 | 6457 | A-P | 16 |
| 77 | NJ18-03 | 6458 | A-P | 16 |
| 78 | NJ18-03 | 6459 | A-P | 16 |
| 79 | NJ18-03 | 6460 | A-P | 16 |
| 80 | NJ18-03 | 6461 | A-P | 16 |
| 81 | NJ18-03 | 6462 | A-P | 16 |
| 82 | NJ18-03 | 6463 | A-P | 16 |
| 83 | NJ18-03 | 6464 | A,E,I | 3 |
| 84 | NJ18-03 | 6505 | D,G,H,K,L,O,P | 7 |
| 85 | NJ18-03 | 6506 | A-P | 16 |
| 86 | NJ18-03 | 6507 | A-P | 16 |
| 87 | NJ18-03 | 6508 | A-P | 16 |
| 88 | NJ18-03 | 6509 | A-P | 16 |
| 89 | NJ18-03 | 6510 | A-P | 16 |
| 90 | NJ18-03 | 6511 | A-P | 16 |
| 91 | NJ18-03 | 6512 | A-P | 16 |
| 92 | NJ18-03 | 6513 | A,B,C,D,E,F,G,I,J,K,M,N | 12 |
| 93 | NJ18-03 | 6555 | C,D,G,H,K,L,O,P | 8 |
| 94 | NJ18-03 | 6556 | A-P | 16 |
| 95 | NJ18-03 | 6557 | A-P | 16 |
| 96 | NJ18-03 | 6558 | A-P | 16 |
| 97 | NJ18-03 | 6559 | A-P | 16 |

| # | Official | Block | Partial Block (Aliquot) | Quantity of | |
|-----|-----------------------------|--------|-------------------------------|--------------------|--|
| | Protraction | Number | Designation | Aliquots | |
| | West Area for Consideration | | | | |
| 98 | NJ18-03 | 6560 | A-P | 16 | |
| 99 | NJ18-03 | 6561 | A-P | 16 | |
| 100 | NJ18-03 | 6562 | A-P | 16 | |
| 101 | NJ18-03 | 6563 | A,B,E,I | 4 | |
| 102 | NJ18-03 | 6605 | B,C,D,F,G,H,J,K,L,N,O,P | 12 | |
| 103 | NJ18-03 | 6606 | A-P | 16 | |
| 104 | NJ18-03 | 6607 | A-P | 16 | |
| 105 | NJ18-03 | 6608 | A-P | 16 | |
| 106 | NJ18-03 | 6609 | A-P | 16 | |
| 107 | NJ18-03 | 6610 | A-P | 16 | |
| 108 | NJ18-03 | 6611 | A-P | 16 | |
| 109 | NJ18-03 | 6612 | A,B,C,E,F,G,I,J,M,N | 10 | |
| 110 | NJ18-03 | 6655 | B,C,D,F,G,H,J,K,L,N,O,P | 12 | |
| 111 | NJ18-03 | 6656 | A-P | 16 | |
| 112 | NJ18-03 | 6657 | A-P | 16 | |
| 113 | NJ18-03 | 6658 | A-P | 16 | |
| 114 | NJ18-03 | 6659 | A-P | 16 | |
| 115 | NJ18-03 | 6660 | A-P | 16 | |
| 116 | NJ18-03 | 6661 | A,B,C,D,E,F,G,H,I,J,K,L,M,N,O | 15 | |
| 117 | NJ18-03 | 6662 | А | 1 | |
| 118 | NJ18-03 | 6705 | B,C,D,F,G,H,J,K,L,N,O,P | 12 | |
| 119 | NJ18-03 | 6706 | A-P | 16 | |
| 120 | NJ18-03 | 6707 | A-P | 16 | |
| 121 | NJ18-03 | 6708 | A-P | 16 | |
| 122 | NJ18-03 | 6709 | A-P | 16 | |
| 123 | NJ18-03 | 6710 | A-P | 16 | |
| 124 | NJ18-03 | 6711 | A,B,C,E,F,I,M | 7 | |
| 125 | NJ18-03 | 6755 | B,C,D,F,G,H,J,K,L,N,O,P | 12 | |
| 126 | NJ18-03 | 6756 | A-P | 16 | |
| 127 | NJ18-03 | 6757 | A-P | 16 | |
| 128 | NJ18-03 | 6758 | A-P | 16 | |
| 129 | NJ18-03 | 6759 | A-P | 16 | |
| 130 | NJ18-03 | 6760 | A,B,C,D,E,F,G,H,I,J,K,M,N | 13 | |
| 131 | NJ18-03 | 6805 | B,C,D,F,G,H,J,K,L,N,O,P | 12 | |
| 132 | NJ18-03 | 6806 | A-P | 16 | |
| 133 | NJ18-03 | 6807 | A-P | 16 | |
| 134 | NJ18-03 | 6808 | A-P | 16 | |
| 135 | NJ18-03 | 6809 | A-P | 16 | |

| # | Official Protraction | Block Number | Partial Block (Aliquot) Designation | Quantity of Aliquots |
|--|-----------------------------------|-----------------|--|-------------------------|
| | | West Area | a for Consideration | |
| 136 | NJ18-03 | 6810 | A,B,E | 3 |
| 137 | NJ18-03 | 6855 | B,C,D,F,G,H,J,K,L,N,O,P | 12 |
| 138 | NJ18-03 | 6856 | A-P | 16 |
| 139 | NJ18-03 | 6857 | A-P | 16 |
| 140 | NJ18-03 | 6858 | A-P | 16 |
| 141 | NJ18-03 | 6859 | A,B,C,E,F,G,I,J,M,N | 10 |
| Quantit | Quantity of Aliquots in West Area | | | |
| Total Quantity of Aliquots in Recommended Area | | | | 2,895 |

APPENDIX C. 60M MEMO

JUSTIFICATION OF MAXIMUM TECHNICAL DEPTH OF 60 METERS

INTRODUCTION

The Renewables Consulting Group examined the current technical limits for commercial scale offshore wind projects and recommends the use of the 60-meter (m) depth contour line as the outer boundary for the wind energy areas considered in the New York State Offshore Wind Master Plan. Based on a review of 415 global offshore wind projects either constructed to date or under development, 60m is a reasonable 'cut-off' point for the use of traditional bottom-fixed foundation designs that have been successfully deployed to date. While there is an emergence of floating foundation technologies being deployed in deeper waters, notwithstanding the smaller scale of such projects, to date there has been one demonstrator project at 50m ¹ and then a gap between 60m and 100m (See Appendix 1) until deeper waters around 100m+. Technologies currently targeting depths greater than 60m have yet to be commercially proven, however, this could happen in the near future and a review of the technical limit for the Master Plan may be required at a later date.

EVIDENCE TO DATE OF OFFSHORE WIND PROJECT DEPTHS

From an analysis of all global offshore wind projects constructed to date or under development (see Appendix 1) of the 118 offshore wind projects that are either operational or under construction, 96.7% are in depths of 60m or less. Of the projects that are under development, 95.3% of these are in depths of 60m or less.

COST ANALYSIS OF CURRENT FOUNDATION VS FLOATING/ALTERNATIVES

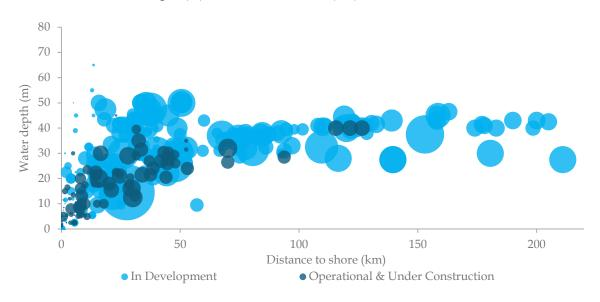
From an analysis of the cost of fixed offshore wind farm sub-structures (see Appendix 2 for an illustrative cost scenario) the Levelized Cost of Energy for deeper projects increases significantly beyond water depths of >40m as the likely foundation type changes from a monopile option to a jacket. Due to other factors, such as an attractive wind resource, projects in deeper waters with jacket foundations may still be economical. The floating wind sector beyond 60m is still in the relatively early phases of development. Costs for projects using floating foundations (structure plus mooring) are currently expected to be higher than those with fixed-bottom foundations, although costs are not sufficiently benchmarked now for inclusion in the analysis. If these deep-water designs prove to be economically viable in the future, then consideration of deeper sites, suitable for the particular floating technology, should be made at that time.

SUMMARY RECOMMENDATION

Review of current commercial projects and sub-structure costs shows the use of the 60m contour line is a realistic technical depth limit for the waters offshore New York. There is sufficient area in waters less than 60m offshore New York to achieve the State's 2,400 MW by 2030 goal.

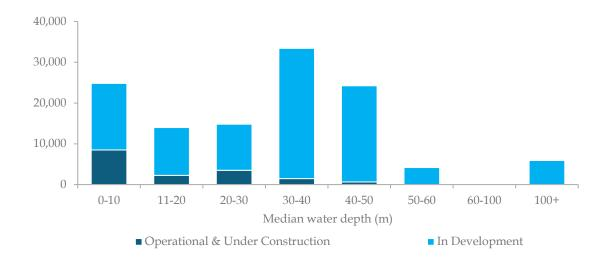
¹ <u>http://www.principlepowerinc.com/en/key-markets-projects?location=8</u>

APPENDIX 1: GLOBAL OFFSHORE WIND PROJECTS BY DEPTH



Global Portfolio - Water Depth (m) vs Distance to Shore (km)

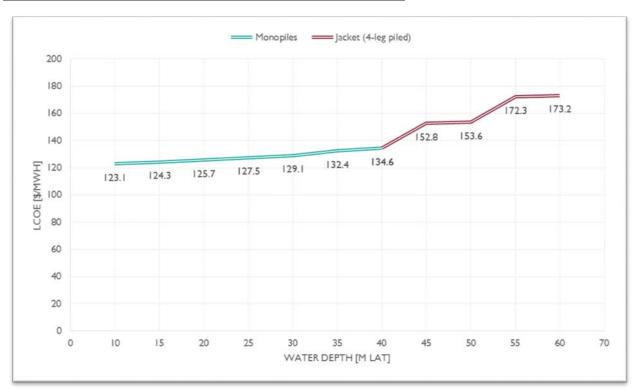
*Size of bubbles = project capacity (MW)



Global Portfolio by Water Depth (m)

Page 2 of 3

APPENDIX 2: COST OF OFFSHORE WIND SUB-STRUCTURES BY DEPTH



Illustrative cost scenario for fixed offshore wind farm sub-structures

- This assumes a 504MW wind farm with 8MW.
- This assumes a change from monopile foundations to jacket foundations (4-leg, pin-pile) at 40m depth.
- This assumes that 40m & 50m represent tipping points in water depths that require more expensive installation vessels.

APPENDIX D. REFERENCES

AVIATION AND RADAR

- Army (U.S. Department of the Army). 2016. 2015 Progress Report Army Net Zero Initiative. October 2016. http://www.asaie.army.mil/ Public/ES/doc/2015%20Net%20Zero%20Progress%20Report.pdf. Accessed July 7, 2017.
- Bock, Tom. 2017. Project Interview with Tom Bock, Port Authority of New York and New Jersey. June 28, 2017.
- BOEM. n.d. "Cape Wind." https://www.boem.gov/Massachusetts-Cape-Wind/
- Boatman, M. 2017. Project interview with Mary Boatman, Bureau of Ocean Energy Management, July 31, 2017.
- Coastal Observing Research and Development Center. 2017. http://cordc.uscd.edu/projects/mapping/maps. Accessed August 3. 2017.
- de la Vega, D., J. Matthews, L. Norin,, and I. Angulo, I. 2013. Mitigation Techniques to Reduce the Impact of Wind Turbines on Radar Services. Accessed May 29, 2013.
- DOD (U.S. Department of Defense), Navy (U.S. Department of the Navy), E.ON Climate and Renewables, and Petronila Wind Farm, LLC. 2012. Agreement Between the Department of Defense, the Department of the Navy, and E.ON Climate, Renewables, North America, and Petronila Wind Farm, LLC (Agreement). October 31, 2012. 2017.https://www.eenews.net/assets/2012/11/27/ document_gw_05.pdf. Accessed July 13.
- DOD Siting Clearinghouse. n.d. "The Impact of Energy development on National Defense Missions." Accessed July 7, 2017. http://www.acq.osd.mil/dodsc/contact/dod-review-process.html.
- DOJ (U.S. Department of Justice). 2015. Mid- and Low-Frequency Sonar. Accessed July 13, 2017. https://www.justice.gov/enrd/midand-low-frequency-sonar.
- Durkay, J., and J. Heibel. 2016. State Legislative Approaches to Wind Energy Facility Citing. National Conference of State Legislatures. November 1, 2016. http://www.ncsl.org/research/energy/state-wind-energy-siting.aspx#statutes. Accessed July 5, 2017.
- EDF Energies Nouvelles. 2016. The Ensemble Eolien Catalan Wind Farm. Accessed July 11, 2017. http://www.edf-energies-nouvelles. com/wp-contenu/uploads/2016/06/PK-EDF-EN_EEC-06242016.pdf.
- Enyo Renewable Energy. 2017. Enyo Renewable Energy. https://enyo-energy.com/. Accessed June 26, 2017.
- EPA (U.S. Environmental Protection Agency). 2017. Regulations for Greenhouse Gas Emissions from Aircraft. https://www.epa.gov/ regulations-emissions-vehicles-and-engines/regulations-greenhouse-gas-emissions-aircraft. Accessed July 8, 2017.
- FAA (U.S. Department of Transportation, Federal Aviation Administration). 2007. Environmental Impact Statement: New York/New Jersey/Philadelphia Metropolitan Area Airspace Redesign, Appendix A: National Airspace System Overview. https://www.faa.gov/air_traffic/nas/nynjphl_redesign/documentation/feis/media/Appendix_A-National_Airspace_System_Overview.pdf. Accessed July 9, 2017.

_____. 2009. Safety Alert for Operators (SAFO 090007). Night Vision Goggle (NVG) Advisory Pertaining to Certain Red Light Emitting Diodes (LED). March 6, 2009. https://www.faa.gov/other_visit/aviation_industry/airline_operators/airline_safety/safo/ all_safos/media/2009/SAFO09007.pdf. Accessed July 12, 2017.

- _. 2010. What We Do. Accessed July 6, 2017. https://www.faa.gov/about/mission/activities/.
- _____. 2016a. Airport Categories. Last revised 3 March 2016. https://www.faa.gov/airports/planning_capacity/passenger_allcargo_ stats/categories/. Accessed July 13, 2017.
- _____. 2016b. Pilot's Handbook of Aeronautical Knowledge. https://www.faa.gov/regulations_policies/handbooks_manuals/aviation/ phak/media/pilot_handbook.pdf. Accessed July 13, 2013.
- _____. 2016c. Specification for Obstruction Lighting Equipment. Advisory Circular 150/5345-43H.
- _____. 2016d. Chapter 14, Aircraft Detection Lighting Systems. Advisory Circular 70/7460-1L
- . 2017a. Obstruction Evaluation / Airport Airspace Analysis (OE/AAA). https://oeaaa.faa.gov/oeaaa/external/portal.jsp. Accessed June 30, 2017.

_____. 2017b. Notice Criteria Tool. https://oeaaa.faa.gov/oeaaa/external/gisTools/gisAction. jsp?action=showNoNoticeRequiredToolForm Accessed June 30, 2017.

_____. 2017c. Environment and Energy Research and Development. https://www.faa.gov/about/office_org/headquarters_offices/apl/ research/. Accessed July 10, 2017.

_____. 2017d. Notices to Airmen. Order7930.2R. Effective January 5, 2017. https://www.faa.gov/documentLibrary/media/ Order/7930.2R_basic_dtd_1_5_17_(2).pdf. Accessed August 14, 2017.

_____. 2017e. DOD Preliminary Screening Tool. https://oeaaa.faa.gov/oeaaa/external/gisTools/gisAction. jsp?action=showLongRangeRadarToolForm. Accessed June 30, 2017.

_____. 2017f. Terminal Services. Accessed July 1, 2017. https://www.faa.gov/about/office_org/headquarters_offices/ato/service_ units/terminal/.

GCR, Inc. n.d. Airport IQ 5010, Airport Master Records and Reports. Accessed July 12, 2017. http://www.gcr1.com/5010web/default.cfm.

- Gilman, P., L. Husser, B. Miller, and L. Peterson. 2016. Federal Interagency Wind Turbine Radar Interference Mitigation Strategy. Prepared for the U.S. Department of Energy.
- GTEDC (Greater Tehachapi Economic Development Council). 2017. Wind Capital of the West. Accessed July 11, 2017. http://www. tehachapiedc.com/about-tehachapi/tehachapi-wind-industry.
- Harlan, J., E. Terrill, L. Hazard, C. Keen, D. Barrick, C. Whelan, S. Howden, and J. Kohut. 2010. The Integrated Ocean Observing System High-Frequency Radar Network: Status and Local, Regional, and National Applications. In Marine Technology Society Journal November/December 2010(44):6.
- IOOS (Integrated Ocean Observing System). 2012. NOAA's Integrated Ocean Observing System High Frequency Radar Science Steering Team Freshwater Performance Evaluation Final Memorandum. August 12, 2012.

_. 2017. IOOS Program website: Accessed July 25, 2017. https://ioos.noaa.gov/project/hf-radar/#about.

Laufer Wind (Laufer Wind Group, LLC). 2015. MD-12 Pulse Doppler Radar. Accessed June 23, 2017. http://www.lauferradarsystems. com/technology/.

_____. 2016. Background. Accessed June 23, 2017. lauferwind.com/about.

. 2017. Laufer Wind Announces First Operational Aircraft Detection Lighting System on U.S. Wind Farm. Last Revised: January 30, 2017. Accessed June 23, 2017. http://lauferwind.com/press-media.

- Legal Information Institute. n.d. 32 CFR Part 211-1. "Purpose."
- Ling, H. et al. 2013. Final Report DE-EE0005380: Assessment of Offshore Wind Farm Effects on Sea Surface, Subsurface and Airborne Electronic System. Prepared for the U.S. Department of Energy. Austin, Texas: The University of Texas at Austin.
- Meyers, D. and P. Figg. 2015. "Don't Get Your Construction Project Grounded: Navigating the FAA's Hazard Determination Process." https://www.americanbar.org/content/dam/aba/publications/air_space_lawyer/Fall%202015/A&SL_v28n3_Sept2015_MeyersFigg. authcheckdam.pdf
- Naqvi, A. and H. Ling. 2013. A Study of Radar Features of Wind Turbines in the HF Band. Progress in Electromagnetics Research 143(2013):605-621. Department of Electrical and Computer Engineering, The University of Texas at Austin, Austin, TX. Navy (U.S. Department of the Navy). 2017a. Fact File: Air and Missile Defense Radar (AMDR). Accessed July 13, 2017.http://www.navy.mil/ navydata/fact_display.asp?cid=2100&tid=306&ct=2.

____. 2017b. New York, New York Eastern Standard Time, Duration of Daylight for 2017. http://aa.usno.navy.mil/cgi-bin/aa_ durtablew.pl?form=1&year=2017&task=-1&state=NY&place=New+York+City. Accessed August 7, 2017.

. n.d. Wind Energy. http://greenfleet.dodlive.mil/energy/shore/renewable/wind/. Accessed July 9, 2017

New York State. 2017a. Board on Electric Generation Siting and the Environment. http://www3.dps.ny.gov/W/PSCWeb.nsf/ All/1392EC6DD904BBC285257F4E005BE810?OpenDocument. Accessed July 5, 2017.

____. 2017b. Article 10 Regulations. http://www3.dps.ny.gov/W/PSCWeb.

nsf/96f0fec0b45a3c6485257688006a701a/143595fa3be36aea852579d00068b454/\$FILE/Article%2010%20Regulations.pdf. Accessed July 5, 2017.

- NJSDOT (New Jersey State Department of Transportation). 2017. Aviation Overview. http://www.state.nj.us/transportation/airwater/ aviation/. Accessed June 30, 2017.
- NOAA (National Oceanic and Atmospheric Administration). 2016a. NOAA NEXRAD Screening Tool. http://pikes.peakspatial.org/NOAA/ ScreeningTool/. Accessed July 1, 2017.

. 2016b. NEXRAD Wind Farm Impact Zone Maps and the ROC Evaluation Process. http://pikes.peakspatial.org/NOAA/ ScreeningTool/NEXRAD_WF_Impact_Zone_Interpretation_Apr2015.pdf. Accessed July 1, 2017.

_____. 2017. What is sonar? Last revised 6 July 2017. https://oceanservice.noaa.gov/facts/sonar.html. Accessed July 13, 2017.

- ______. n.d. Terminal Doppler Weather Radar Supplemental Product Generator (TDWR-SPG). https://www.ncdc.noaa.gov/dataaccess/radar-data/tdwr. Accessed July 10, 2017.
- NOAA ESRL (National Oceanic and Atmospheric Administration Earth System Research Laboratory). 2017. NOAA ESRL Sunrise/Sunset Calculator. Last Revised: August 7, 2017. https://www.esrl.noaa.gov/gmd/grad/solcalc/sunrise.html. Accessed August 7, 2017.
- NORAD (North American Aerospace Defense Command). 2017. About NORAD. http://www.norad.mil/About-NORAD/. Accessed July 14, 2017.
- NTIA (National Telecommunication Information Administration). 2017. Spectrum Management. https://www.ntia.doc.gov/page/ interdepartment-radio-advisory-committee-irac. Accessed July 31, 2017.
- NY State Senate (New York State Senate). 2017. Senate Bill S1755A 2017-2018 Legislative Session. https://www.nysenate.gov/ legislation/bills/2017/s1755/amendment/a. Accessed July 12, 2017.
- NYSDOT (New York State Department of Transportation). 2017. Aviation Bureau. https://www.dot.ny.gov/divisions/operating/opdm/ aviation. Accessed June 30, 2017.
- PANYNJ (Port Authority of New York and New Jersey). 2017. Overview of Facilities and Services. https://www.panynj.gov/about/ facilities-services.html. Accessed July 12, 2017.
- Patterson, Jr., J. 2016a. Performance Assessment of the Laufer Wind Aircraft Detection System as an Aircraft Detection Lighting System. DOT/FAA/TC-TN15/54. Prepared for the U.S. Department of Transportation Federal Aviation Administration.

_____. 2016b. Performance Assessment of the Terma Obstruction Light Control System as an Aircraft Detection Lighting System. DOT/FAA/TC-TN16/41. Prepared for the U.S. Department of Transportation Federal Aviation Administration.

_____. 2017a. E-mail from James Patterson Jr., Manager, Airport Safety R & D Section. Federal Aviation Administration William J Hughes Technical Center. Re: NYSERDA Offshore Wind Master Plan, follow up questions re: obstruction lighting. July 10, 2017.

. 2017b. Performance Assessment of the Vestas InteliLightTM System as an Aircraft Detection Lighting System. DOT/FAA/TC-17/30. Prepared for the U.S. Department of Transportation Federal Aviation Administration.

______. 2017c. Project Interview with James Patterson, Jr., Manager, Airport Safety R & D Section. Federal Aviation Administration William J Hughes Technical Center. June 28, 2017.

- Renewable Northwest. 2009. Location 42° 43' 41.0196" N, 105° 52' 39" W. http://www.rnp.org/node/pioneer-wind-park. Accessed July 12, 2017.
- Scanlon, B. 2015. The (Scientific) Flight of the Falcon. U.S. National Renewable Energy Laboratory. April 22, 2015. http://www.nrel.gov/ news/features/2015/16495. Accessed June 23, 2017.
- Sprayberry, J. 2013. Federal Radar and Impact Zones. https://marinecadastre.gov/news/load.php?url=posts/federal-radar-and-impactzones.html. Accessed June 28, 2017.
- Teague, C.C., and D.E. Barrick. 2012. Estimation of Wind Turbine Radar Signature at 13.5 MHz. IEEE OCEANS Conference, Hampton Roads, VA. October 2012.
- Technostrobe. 2017. LIDSTM Technology: Dim the Light. Accessed July 11, 2017. http://technostrobe.com/lids.
- Terma. 2012. Obstruction Light Control. https://www.terma.com/surveillance-mission-systems/wind-farm-solutions/obstruction-lightcontrol/. Accessed July 7, 2017.
- United Airlines, Inc. 2017. CarbonChoice Carbon Offset Program. https://www.united.com/web/en-US/content/company/globalcitizenship/environment/carbon-offset-program.aspx. Accessed July 10, 2017.
- Vaisala. 2017. Wind Turbine Obstruction Light Control Application. http://www.vaisala.com/en/events/webinarcentral/Pages/Wind-Turbine-Obstruction-Light-Control-Application.aspx. Accessed July 11, 2017.
- Vestas (Vestas Wind Systems A/S). 2017. Vestas InteliLightTM Active Aviation Light Management. Aarhus N., Denmark.
- Whitten, C. 2017. Project Team Interview with Cindy Whitten, Federal Aviation Administration. July 11, 2017.
- Wind Power (The Wind Power, Wind Energy Market Intelligence). 2015. Online Access > Wind Farms > Braderup (Germany). Last Revised: July 2, 2015. www.thewindpower.net/windfarm_en_11703_braderup.php. Accessed July 11, 2017.

ARCHAEOLOGY AND CULTURAL HERITAGE

- Advisory Council on Historic Preservation (ACHP). 2013. Section 106 Regulations Summary. http://www.achp.gov/106summary.html. Accessed July 17, 2017.
- Ball, David. R. Cordera, B. Edwards, V. Crussing, J. Ledford, R. McConnell. R. Monette, R. Steelquist, E. Thorsgard, and J. Townsend. 2015. A Guidance Document for Characterizing Tribal Cultural Landscapes. U.S. Department of Interior, Bureau of Ocean Energy Management, Pacific OCS Region, Camarillo, CA, OSC Study BOEM 2015-047.
- Bright, J., B. Carrier, D. Conlin, W. Danforth, W. Hoffman, J. King, B. Oakley, J. MacDonnell, D. Robinson, W. Schwab, and M. Zykov.
 2013. Collaborative Archaeological Investigations and Sound Source Verifications within the Massachusetts Wind Energy Area.
 Final Report to the U.S. Department of the Interior, Bureau of Ocean Energy Management, Office of Renewable Energy Programs.
 OCS Study BOEM 2013-221.
- Bureau of Ocean Energy Management (BOEM). 2015a. Renewable Energy Viewshed Analysis and Visualization Simulation New York Outer Continental Shelf Call Area: Compendium Report. U.S. Department of the Interior, BOEM, and the Office of Renewable Energy Programs.

_____. 2015b. Guidelines for Providing Geophysical, Geotechnical and Geohazard Information Pursuant to 30 CFR Part 585. https://www.boem.gov/Survey-Guidelines/. Accessed June 10, 2017.

2016. Programmatic Agreement Among the U.S. Department of the Interior, Bureau of Ocean Energy Management, the State Historic Preservation Officers of New Jersey and New York, the Shinnecock Indian Nation, and the Advisory Council on Historic Preservation Regarding Review of Outer Continental Shelf Renewable Energy Activities Offshore New Jersey and New York Under Section 106 Of the National Historic Preservation Act. https://www.boem.gov/NY-NJ-Programmatic-Agreement-Executed/. Accessed July 28, 2017.

_____. 2017. Guidelines for Providing Archaeological and Historic Property Information Pursuant to 30 CFR Part 585. https://www. boem.gov/Survey-Guidelines/. Updated March 2017. Accessed June 10, 2017.

_____. n.d. Renewable Energy Viewshed Analysis and Visualization Simulation for the New York Call Area. https://www.boem.gov/ New-York-Visual-Simulations/. Accessed June 17, 2017.

- Burns, Bill. 2016. History of the Atlantic Cable & Submarine Telegraphy. Telegraph Cable Web Ring. http://atlantic-cable.com//. Accessed June 13, 2017.
- Indian Nations of New York State. 2016. Indian Nation Areas of Interest Map. Prepared by the New York State Historic Preservation Office.
- Klein, Joel I., M.D. Harris, W.M. Tankersley, R. Meyer, G.C. Smith, and W.J. Chadwick. 2012a. Evaluation of visual impact on cultural resources/historic properties: North Atlantic, Mid-Atlantic, South Atlantic, and Florida Straits. Volume I: Technical report of findings.
 U.S. Dept. of the Interior, Bureau of Ocean Energy Management, Gulf of Mexico OCS Region, New Orleans, LA. OCS Study BOEM 2012-006. 24 pp. Accessed December 5, 2016.https://www.boem.gov/Renewable-Energy-Completed-Studies/.
- Klein, Joel I., M.D. Harris, W.M. Tankersley, R. Meyer, G.C. Smith, and W.J. Chadwick. 2012b. Evaluation of visual impact on cultural resources/historic properties: North Atlantic, Mid-Atlantic, South Atlantic, and Florida Straits. Volume II: Appendices. U.S. Dept. of the Interior, Bureau of Ocean Energy Management, Gulf of Mexico OCS Region, New Orleans, LA. OCS Study BOEM 2012-007. 10 appendices. Accessed December 5, 2016. https://www.boem.gov/Renewable-Energy-Completed-Studies/.
- Merwin, Daria. 2010. Submerged Evidence of Early Human Occupation in the New York Bight. Dissertation. Stony Brook University. August 2010.

. 2016a. Prehistoric Maritime Cultural Landscapes in the New York Bight. SAA's 81st Annual Meeting in Orlando, Florida, April 6-10, 2016 http://www.saa.org/AbouttheSociety/AnnualMeeting/ElectronicSymposia/tabid/204/Default.aspx. Accessed July 3, 2017.

____. 2016b. Maritime Archaeologist. New York State Parks, Albany, NY. Email to Owen Wright.

- National Oceanic and Atmospheric Administration (NOAA). 2016a. Electronic Navigation Charts US5NJ11M, US5NY18M, and US5NY19m (updated 7/20/2016). Electronic document, http://www.charts.noaa.gov/ENCs/ENCsIndv.shtml. (Accessed June 1, 2017).
- National Park Service. 1998. National Register Bulletin 38, Guidelines for Evaluating and Documenting Traditional Cultural Properties. http://www.nps.gov/history/nr/publications/bulletins/nrb38/. Accessed June 15, 2017.

. 2012. National Register of Historic Places. Traditional Cultural Properties (TCPs): A Quick Guide for Preserving Native American Cultural Resources. https://www.nps.gov/history/TRIBES/Documents/TCP.pdf. (Accessed June 13, 2017).

_____. n.d. National Register of Historic Places. https://www.nps.gov/nr/. (Accessed June 18, 2017).

- New York State Department of State. 2013. Offshore Atlantic Study. https://docs.dos.ny.gov/communitieswaterfronts/ocean_docs/ NYSDOS_Offshore_Atlantic_Ocean_Study.pdf. (Accessed September 12, 2017).
- New York State Office of Parks, Recreation, and Historic Preservation (NYSOPRHP). 2016. Indian Nation Areas of Interest Map. Prepared in consultation with the Indian Nations of New York State.

_____. 2017. Cultural Resources Information System (CRIS). Interactive electronic GIS reference accessible at https://cris.parks. ny.gov/Login.aspx?ReturnUrl=%2f. (Accessed June 11, 2017).

____. n.d. Traditional Prehistoric Chronology for the Long Island Region. New York State Prehistoric Archaeological Inventory Form.

TRC Environmental Corporation. 2012. Inventory and analysis of archaeological site occurrence on the Atlantic outer continental shelf. U.S. Dept. of the Interior, Bureau of Ocean Energy, Gulf of Mexico OCS Region, New Orleans, LA. OCS Study BOEM 2012-008.

United States Army Corps of Engineers (USACE). 2014. Deepwater Wind Block Island Environmental Assessment. http://www.nae. usace.army.mil/Portals/74/docs/Topics/DeepwaterWind/EA17Sep2014.pdf. (Accessed on June 11, 2017).

United States Department of the Interior Minerals Management Service (USDOI MMS). 2009. Cape Wind energy Project Environmental Impact Statement.

BENTHIC SURVEY

BOEM. 2013. Benthic Habitat Information (Atlantic OCS). Guidelines for Providing Benthic Habitat Survey Information for Renewable Energy Development on the Atlantic Outer Continental Shelf Pursuant to 30 CFR Part 585. Revised November 4, 2013. http:// www.boem.gov/uploadedFiles/BOEM/Renewable_Energy_Program/Regulatory_Information/Habitat%20Guidelines.pdf

____. 2016. Commercial Wind Lease Issuance and Site Assessment Activities on the Atlantic Outer Continental Shelf Offshore New York. Revised Environmental Assessment. OCS EIS/EA BOEM 2016-070.

- Brooks, R. A., S. S. Bell, C. N. Purdy, and K. J. Sulak. 2004. The benthic community of offshore sand banks: a literature synopsis of the benthic fauna resources in potential MMS OCS sand mining areas. USGS Outer Continental Shelf Studies Ecosystem Program Report USGSSIR-2004-5198 (CEC NEGOM Program Investigation Report No. 2004-01, February 2004); Minerals Management Service, OCS Study MMS-2004.
- Byrnes, M.R., R.M. Hammer, S.W. Kelley, J.L. Baker, D.B. Snyder, T.D. Thibaut, S.A Zichichi, L.M. Lagera, S.T. Viada, B.A. Vittor, J.S. Ramsey, and J.D. Germano, 2004. Environmental Surveys of Potential Borrow Areas Offshore Northern New Jersey and Southern New York and the Environmental Implications of Sand Removal for Coastal and Beach Restoration. U.S. Department of the Interior, Minerals Management Service, Leasing Division, Marine Minerals Branch, Herndon, VA. OCS Report MMS 2004-044, Volume I: Main Text 264 pp. + Volume II: Appendices 194 pp. https://www.boem.gov/Non-Energy-Minerals/2004-044.aspx
- Coastal Vision and Germano & Associates. 2010. Sediment Profile & Plan View Imaging Report: Evaluation of Sediment and Benthos Characteristics along Potential Cable Routes and Turbine Locations for the Proposed Block Island Wind Farm. Report prepared for Deepwater Wind, Providence, RI.
- Federal Geographic Data Committee (FGDC). 2012. FGDC-STD-018-2012. Coastal and Marine Ecological Classification Standard. Reston, VA.
- Germano, J. D.; Rhoads, D. C.; Valente, R. M.; Carey, D. A.; Solan, M. 2011. The use of sediment-profile imaging (SPI) for environmental impact assessments and monitoring studies: lessons learned from the past four decades. Oceanogr. Mar. Biol. Ann. Rev. 49:235– 285.
- Greene, J.K., M.G. Anderson, J. Odell, and N. Steinberg, eds. 2010. The Northwest Atlantic Marine Ecoregional Assessment: Species, Habitats and Ecosystems. Phase One. The Nature Conservancy, Eastern U.S. Division, Boston, MA. URL: http://www.nature.org/ ourinitiatives/regions/northamerica/areas/easternusmarine/explore/index.htm.
- Elith, J., S.J. Phillips, T. Hastie, M. Dudik, Y.E. Chee and C.J. Yates. 2011. A statistical explanation of MaxEnt for ecologists. Diversity and Distributions 17:43–57.
- INSPIRE Environmental. 2017. Project Execution Plan for Multibeam Echo Sounder and Sediment Profile and Plan View Imaging Survey in Support of the New York Offshore Wind Master Plan. Prepared for the New York State Energy Research and Development Authority (NYSERDA). Submitted by INSPIRE Environmental, June 19, 2017.

- Menza, C., Caldow, C., Herter, J., and Capobianco, G. 2012. Chapter 1: Introduction pp. 1-8. In: C. Menza, B.P. Kinlan, D.S. Dorfman,
 M. Poti and C. Caldow (eds.). A Biogeographic Assessment of Seabirds, Deep Sea Corals and Ocean Habitats of the New York
 Bight: Science to Support Offshore Spatial Planning. NOAA Technical Memorandum NOS NCCOS 141. Silver Spring, MD. 224 pp.
- Poti, M., Kinlan, B., and C. Menza. 2012a. Chapter 2: Bathymetry pp. 9-31. In: C. Menza, B.P. Kinlan, D.S. Dorfman, M. Poti and C. Caldow (eds.). A Biogeographic Assessment of Seabirds, Deep Sea Corals and Ocean Habitats of the New York Bight: Science to Support Offshore Spatial Planning. NOAA Technical Memorandum NOS NCCOS 141. Silver Spring, MD. 224 pp.

_____. 2012b. Chapter 3: Surficial Sediments pp. 33-58. In: C. Menza, B.P. Kinlan, D.S. Dorfman, M. Poti and C. Caldow (eds.). A Biogeographic Assessment of Seabirds, Deep Sea Corals and Ocean Habitats of the New York Bight: Science to Support Offshore Spatial Planning. NOAA Technical Memorandum NOS NCCOS 141. Silver Spring, MD. 224 pp.

BIRDS AND BATS

- Ahlén, I., H.J. Baagøe, and L. Bach. 2009. Behavior of Scandinavian bats during migration and foraging at sea. Journal of Mammalogy 90:1318–1323.
- Ahlén, I., L. Bach, H.J. Baagøe, and J. Pettersson. 2007. Bats and offshore wind turbines studied in southern Scandinavia. Report 5571. Naturvårdsverket. Swedish Environmental Protection Agency, Stockholm, Sweden.
- Ainley, D.G., D.N. Nettleship, H.R. Carter, and A.E. Storey. 2002. Common Murre (Uria aalge), The Birds of North America (P. G. Rodewald, Ed.). Ithaca: Cornell Lab of Ornithology. Accessed 29 June 2017 from: https://birdsna.org/Species-Account/bna/ species/commur.
- Alerstam, T., G.A. Gudmundsson, P.E. Jonsson, J. Karlsson, and A. Lindstrom. 1990. Orientation, Migration Routes and Flight Behaviour of Knots, Turnstones and Brant Geese Departing from Iceland in Spring. Arctic 43(3):201-214.
- Alerstam, T., J.W. Chapman, J. Bäckman, A.D. Smith, H. Karlsson, C. Nilsson, D.R. Reynolds, R.H.G. Klaassen, J.K. Hill. 2011. Convergent patterns of long-distance nocturnal migration in noctuid moths and passerine birds. Proceedings of the Royal Society of London B 278: 3074-3080.
- Allison, T.D., S. Perkins, and M. Perry. 2009. Determining night-time distribution of long-tailed ducks using satellite telemetry. U.S. Dept. of the Interior, Minerals Management Service, Herndon, VA. OCS Study MMS 2009-020. 22 pp.
- Anderson, E.M., R.D. Dickson, E.K. Lok, E.C. Palm, J-P.L. Savard, D. Bordage and A. Reed. 2015. Surf Scoter (Melanitta perspicillata), The Birds of North America (P. G. Rodewald, Ed.). Ithaca: Cornell Lab of Ornithology. Accessed 15 June 2017 from: https://birdsna. org/Species-Account/bna/species/sursco.
- Arnett, E.B., and E.F. Baerwald, 2013. Impacts of wind energy development on bats: implications for conservation. Bat Evolution, Ecology, and Conservation. Springer, New York: pp. 435–456 http://dx.doi.org/10.1007/978-1-4614-7397-8_21.
- Arnett, E.B., M.M.P. Huso, M.R. Schirmacher, and J.P. Hayes. 2011. Altering turbine speed reduces bat mortality at wind-energy facilities. Frontiers in Ecology 9(4): 209-2014. doi:10.1890/100103.
- Bailey, H., K.L. Brooks, and P.M. Thompson. 2014. Assessing environmental impacts of offshore wind farms: lessons learned and recommendations for the future. Aquatic Biosystems. 1-13. doi:http://www.aquaticbiosystems.org/content/10/1/8.
- Balderama, E., B. Gardner, B.J. Reich. 2015. Mapping the distribution, abundance and risk assessment of marine birds in the Northwest Atlantic. North Atlantic Landscape Conservation Cooperative. Accessed 7 December 2016 from: http://northatlanticlcc. org/projects/marine-bird-mapping-and-assessment.
- Band, W. 2011. Using a Collision Risk Model to Assess Bird Collision Risks for Offshore Windfarms. SOSS Report, The Crown Estate, London. Accessed 12 July 2017 from: http://www.bto.org/science/wetland-and-marine/soss/projects.
- Barr, J.F., C. Eberl, and J.W. McIntyre. 2000. Red-throated Loon (Gavia stellata), The Birds of North America (P.G. Rodewald, Ed.). Ithaca: Cornell Lab of Ornithology. Accessed 9 June 2017 from: https://birdsna.org/Species-Account/bna/species/retloo.
- Barrett, R.T., and V. Bakken. 1997. Movements of kittiwakes Rissa tridactyla ringed in Norway. Ringing & Migration, 18(1):25-32.
- Bayer, R.D. 1983. Black-legged kittiwake feeding flocks in Alaska: selfish/reciprocal altruistic flocks? Journal of Field Ornithology, 54(2):196-199.
- Belant, J.L. and R.A. Dolbeer. 1993. Migration and dispersal of Laughing Gulls in the United States. Journal of Field Ornithology, 64:557-557.
- BirdLife International. 2017a. Species factsheet: Pterodroma hasitata. Accessed 21 June 2017 from: http://datazone.birdlife.org/ species/factsheet/Black-capped-Petrel?action=SpcHTMDetails.asp&sid=3911&m=0.

_____. 2017b. Species factsheet: Calonectris borealis. Accessed 20 June 2017 from: http://datazone.birdlife.org/species/factsheet/ corys-shearwater-calonectris-borealis.

_____. 2017c. Species factsheet: Puffinus Iherminieri. Accessed 22 June 2017 from: http://datazone.birdlife.org/species/factsheet/ audubons-shearwater-puffinus-Iherminieri.

_____. 2017d. Species factsheet: Hydrobates leucorhous. Accessed 23 June 2017 from: http://datazone.birdlife.org/species/ factsheet/leachs-storm-petrel-hydrobates-leucorhous.

_____. 2017e. Species factsheet: Larus fuscus. Accessed 3 July 2017 from: http://datazone.birdlife.org/species/factsheet/lesserblack-backed-gull-larus-fuscus.

- Bordage, D. and J-P.L. Savard. 2011. Black Scoter (Melanitta americana), The Birds of North America (P.G. Rodewald, Ed.). Ithaca: Cornell Lab of Ornithology. Accessed 19 June 2017 from: https://birdsna.org/Species-Account/bna/species/blksco2.
- Boshamer, J.P. and J.P. Bekker. 2008. Nathusius' pipistrelles (Pipistrellus nathusii) and other species of bats on offshore platforms in the Dutch sector of the North Sea. Lutra 51:17-36.
- Brabant, R., N. Vanermen, W. Eric, M. Stienen, and S. Degraer. 2015. Towards a cumulative collision risk assessment of local and migrating birds in North Sea offshore wind farms. Hydrobiologia, 756(1):63.
- Braun, J. and M. Grace. 2008. Bats of New Jersey. The Conserve Wildlife Foundation of New Jersey. http://www.state.nj.us/dep/fgw/ ensp/pdf/bat_fact_sheet.pdf. Accessed July 14, 2017.
- Briggs, K.T., K.F. Dettman, D.B. Lewis, and W.B. Tyler. 1984. Phalarope feeding in relation to autumn upwelling off California. Marine Birds, Their Feeding Ecology and Commercial Fisheries Relationships. Canadian Wildlife Service Special Publication. Canadian Wildlife Service, Ottawa, 51-63.
- Broders, H.G., G.M. Quinn, and G.J. Forbes. 2003. Species status, and the spatial and temporal patterns of activity of bats in southwest Nova Scotia, Canada. Northeastern Naturalist 10:383-398.
- Brown, P.W. and L.H. Fredrickson. 1997. White-winged Scoter (Melanitta fusca), The Birds of North America (P.G. Rodewald, Ed.). Ithaca: Cornell Lab of Ornithology. https://birdsna.org/Species-Account/bna/species/whwsco. Accessed June 19, 2017.
- Brown, R.G. and D.E. Gaskin. 1988. The pelagic ecology of the Grey and Red necked Phalaropes Phalaropus fulicarius and P. lobatus in the Bay of Fundy, eastern Canada. Ibis, 130(2):234-250.
- Brown, R.G.B. 1988. Oceanographic factors as determinants of the winter range of the Dovekie (Alle alle) off Atlantic Canada. Colonial Waterbirds, 176-180.
- Bureau of Ocean Energy Management (BOEM). 2017a. Renewable Energy Research Ongoing Studies. Accessed 28 June 2017 from: https://www.boem.gov/Renewable-Energy-Ongoing-Studies/.

_____. 2017b. Guidelines for Providing Avian Survey Information for Renewable Energy Development on the Outer Continental Shelf Pursuant to 30 CFR Part 585. Accessed 12 July 2017 at: https://www.boem.gov/Avian-Survey-Guidelines/.

- Bureau of Ocean Energy Management (BOEM) and National Oceanic and Atmospheric Administration (NOAA). 2014. MarineCadastre. gov. Avian Average Annual Abundance (27 different bird species). Accessed from: http://marinecadastre.gov/data/ on 30 November 2016.
- Buresch, K. 1999. Seasonal pattern of abundance and habitat use by bats on Martha's Vineyard, Massachusetts. University of New Hampshire, Durham, New Hampshire, USA.
- Burger, J. 1988. Foraging behavior in gulls: differences in method, prey, and habitat. Colonial Waterbirds, 9-23.

____. 2015. Laughing Gull (Leucophaeus atricilla), The Birds of North America (P.G. Rodewald, Ed.). Ithaca: Cornell Lab of Ornithology. Accessed 30 June 2017 from: https://birdsna.org/Species-Account/bna/species/laugul.

- Burger, J. and M. Gochfeld. 2002. Bonaparte's Gull (Chroicocephalus philadelphia), The Birds of North America (P. G. Rodewald, Ed.). Ithaca: Cornell Lab of Ornithology. https://birdsna.org/Species-Account/bna/species/bongul. Accessed June 30, 2017.
- Burger, J., C. Gordon, J. Lawrence, J. Newman, G. Forcey, and L. Vlietstra. 2011. Risk evaluation for federally listed (roseate tern, piping plover) or candidate (red knot) bird species in offshore waters: A first step for managing the potential impacts of wind facility development on the Atlantic Outer Continental Shelf. Renewable Energy, 36(1):338-351.
- Burger. J, L.J. Niles, R.R. Porter, A.D. Dey, S. Koch, and C. Gordon. 2012. Migration and Over-Wintering of Red Knots (Calidris canutus rufa) along the Atlantic Coast of the United States. The Condor 114:302-313.
- Chernetsov, N. 2006. Habitat selection by nocturnal passerine migrants en route: mechanisms and results. Journal of Ornithology, 147(2), 185-191.

- Christensen, T.K., J.P. Hounisen, I.B. Clausager, I.K. Petersen. 2004. Visual and radar observations of birds in relation to collision risk at the Horns Rev offshore wind farm. Annual status report 2003: Report request. Commissioned by Elsam Engineering A/S. National Environmental Research Institute.
- Clarke, T.C.R. 2009. Offshore movements and behaviour of the Razorbill (Alca torda) in Atlantic Canada (Doctoral dissertation, University of New Brunswick, Department of Biology).
- Coleman, J.T., M.E. Richmond, L.G. Rudstam, and P.M. Mattison. 2005. Foraging location and site fidelity of the double-crested cormorant on Oneida Lake, New York. Waterbirds, 28(4):498-510.
- Conserve Wildlife Foundation of New Jersey. 2017. New Jersey EagleTrax. Available at http://www.conservewildlifenj.org/protecting/ eagle-trax/. Accessed September 11, 2017.
- Cook, A.S.C.P., A. Johnston, L.J. Wright, N.H.K. Burton. 2012. A Review of Flight Heights and Avoidance Rates of Birds in Relation to Offshore Wind Farms. Crown Estate Strategic Ornithological Support Services. Project SOSS-02. Available at http://www.bto.org/ science/wetland-and-marine/soss/projects. Assessed July 12, 2017.
- Cook, A.S.C.P., E.M. Humphreys, E.A. Masden, and N.H. Burton. 2014. The avoidance rates of collision between birds and offshore turbines. Scottish Marine and Freshwater Science 5(16). BTO Research Report No. 656 The British Trust for Ornithology, The Nunnery, Thetford, Norfolk.
- Craik, S., J. Pearce, and R.D. Titman. 2015. Red-breasted Merganser (Mergus serrator), The Birds of North America (P.G. Rodewald, Ed.). Ithaca: Cornell Lab of Ornithology. https://birdsna.org/Species-Account/bna/species/rebmer. Accessed June 15, 2017.
- Curtice, C., J. Cleary, E. Shumchenia., P.N. Halpin. 2016. Marine-life Data and Analysis Team (MDAT) Technical report on the methods and development of marine-life data to support regional ocean planning and management. Prepared on behalf of the Marine-life Data and Analysis Team (MDAT): http://seamap.env.duke.edu/models/MDAT/MDAT-Technical-Report-v1_1.pdf Accessed December 7, 2016.
- Custer, T.W. and C. Bunck. 1992. Feeding Flights of Breeding Double-Crested Cormorants at Two Wisconsin Colonies (Vuelos de Alimentación de Individuos Reproductivos de Phalacrocorax auritus de dos Colonias en Wisconsin). Journal of Field Ornithology, 203-211.
- Davenport, D.L. 1975. The spring passage of the Pomarine Skua on British and Irish coasts. British Birds 68:436-462.
- Desholm, M. 2009. Avian sensitivity to mortality: Prioritising migratory bird species for assessment at proposed wind farms. Journal of Environmental Management, 90:2672-2679.
- Desholm, M., A.D. Fox, P.D.L. Beasley, and J. Kahlert. 2006. Remote techniques for counting and estimating the number of bird–wind turbine collisions at sea: a review. Ibis, 148(s1):76-89.
- Desholm, M., and J. Kahlert, J. 2005. Avian collision risk at an offshore wind farm. Biology letters, 1(3):296-298.
- Desorbo C.R., R.B. Gray, J. Tash, C.E. Gray, K.A. Williams, and D. Riordan. 2015. Offshore migration of Peregrine Falcons (Falcon peregrinus) along the Atlantic Flyway. In: Wildlife Densities and Habitat Use Across Temporal and Spatial Scales on the Mid-Atlantic Outer Continental Shelf: Final Report to the Department of Energy EERE Wind & Water Power Technologies Office.
 Williams KA, Connelly EE, Johnson SM, Stenhouse IJ (eds.) Award Number: DE-EE0005362. Report BRI 2015-11, Biodiversity Research Institute, Portland, Maine. 31 pp.
- Dierschke, V, R. W. Furness, C. E. Gray, I. K. Petersen, J. Schmutz, R. Zydelis, and F. Daunt. 2017. Possible Behavioural, Energetic and Demographic Effects of Displacement of Red-throated Divers. JNCC Report No. 605. JNCC, Peterborough.
- Dierschke, V., R. W. Furness, S. Garthe. 2016. Seabirds and offshore wind farms in European waters: Avoidance and attraction. Biological Conservation, 202, 59-68.
- Dierschke, V., and S. Garthe. 2006. Literature review of offshore wind farms with regard to seabirds. Ecological Research on Offshore Wind Farms: International Exchange of Experiences, 131.
- Dirksen. A. 2017. Review of methods and technique for field validation of collision rates and avoidance amongst birds and bats at offshore wind turbines. Report SjDE 17-01. Accessed July 12, 2107 from: https://www.noordzeeloket.nl/en/Images/Review%20 of%20methods%20and%20techniques%20for%20field%20validation%20of%20collision%20rates%20and%20avoidance%20 amongst%20birds%20and%20bats%20af%20offshore%20wind%20turbines%20-%20WOZEP_5353.pdf.
- Dorr, B.S., J.J. Hatch, and D.V. Weseloh. 2014. Double-crested Cormorant (Phalacrocorax auritus), The Birds of North America (P.G. Rodewald, Ed.). Ithaca: Cornell Lab of Ornithology. Accessed June 28, 2017 from: https://birdsna.org/Species-Account/bna/ species/doccor.

- Dowling, Z., P. R. Sievert, E. Baldwin, L. Johnson, S. von Oettingen, and J. Reichard. 2017. Flight Activity and Offshore Movements of Nano-Tagged Bats on Martha's Vineyard, MA. U.S. Department of the Interior, BOEM, Office of Renewable Energy Programs, Sterling, Virginia. OCS Study BOEM 2017-054.
- Drewitt, A.L., and R.H.W. Langston. 2008. Collision effects of wind-power generators and other obstacles on birds. Annals of the New York Academy of Sciences. 1134:233-266. doi:10.1196/annals.1439.015.
- Drucker, J. 2013.Wilson's Storm-Petrel (Oceanites oceanicus), Neotropical Birds Online (T.S. Schulenberg, Editor). Ithaca: Cornell Lab of Ornithology. Accessed June 22, 2017 from: https://neotropical.birds.cornell.edu/Species-Account/nb/species/wispet.
- Duffy, D.C. 1986. Foraging at patches: interactions between Common Terns and Roseate Terns. Ornis Scandinavica 17:47-52.
- eBird. 2017. Bird Observations: New England/Mid-Atlantic Coast Bird Conservation Region. Accessed June 1, 2017 from: http://ebird. org/ebird/barchart?byr=1900&eyr=2017&bmo=1&emo=12&r=30.
- Erickson, W.P., G.D. Johnson, and D.P. Young, Jr. 2005. A summary and comparison of bird mortality from anthropogenic causes with an emphasis on collisions. U.S. Department of Agriculture Forest Service General Technical Report PSW-GTR-191.
- Everaert, J., and E.W. Stienen. 2007. Impact of wind turbines on birds in Zeebrugge (Belgium). Biodiversity and Conservation, 16: 3345-3359.
- Evers, David C., James D. Paruk, Judith W. McIntyre and Jack F. Barr. (2010). Common Loon (Gavia immer), The Birds of North America (P. G. Rodewald, Ed.). Ithaca: Cornell Lab of Ornithology; Retrieved from the Birds of North America: https://birdsna.org/Species-Account/bna/species/comloo.
- Farnsworth, A. 2010. Black-capped Petrel (Pterodroma hasitata), Neotropical Birds Online (T.S. Schulenberg, Editor). Ithaca: Cornell Lab of Ornithology. Accessed 21 June 2017 from: https://neotropical.birds.cornell.edu/Species-Account/nb/species/bkcpet.
- Farnsworth, A., S.A. Gauthreaux, Jr, and D.V. Blaricom. 2004. A comparison of nocturnal call counts of migrating birds and reflectivity measurements on Doppler radar. Journal of Avian Biology, 35(4):365-369.
- Flemming, S.P., and P.C. Smith. 1990. Environmental Influences on Osprey Foraging in Northeastern Nova Scotia. Journal of Raptor Research 24(3):64-67.
- Flowers, J.R. Albertani, T. Harrison, B. Polagye, and R. Suryan. (2014). Design and Initial Component Tests of an Integrated Avian and Bat Collision Detection System for Offshore Wind Turbines. Paper Presented at the Marine Energy Technology Symposium.
- Fox, A.D., M. Desholm, J. Kahlert, T.K. Christensen, and I.K. Petersen. 2006. Information needs to support environmental impact assessment of the effects of European offshore wind farms on birds. Ibis, 148: 129–144.
- Frick, W.F, E. F. Baerwald, J.F. Pollock, R.M.R. Barclay, J.A. Szymanski, T.J. Weller, A.L. Russel, S.C. Loeb, R.A. Medellin, and L.P. McGuire. Fatalities at wind turbines may threaten population viability of a migratory bat. Biological Conservation 209:172-177.
- Fritts, T.H. and R.P. Reynolds. 1981. Pilot study of the marine mammals, birds, and turtles in OCS areas of the Gulf of Mexico. Washington, D.C: U.S. Fish and Wildlife Service, Office of Biological Services.
- Furness, R., and H. Wade. 2012. Vulnerability of Scottish seabirds to offshore wind turbines Report to Marine Scotland. Glasgow: MacArthur Green Ltd.
- Furness, R.W., H.M. Wade, and E.A. Masden. 2013. Assessing vulnerability of marine bird populations to offshore wind farms. Journal of environmental management, 119, 56-66.
- Garthe, S., and O. Hüppop. 2004. Scaling possible adverse effects of marine wind farms on seabirds: developing and applying a vulnerability index. Journal of applied Ecology, 41(4):724-734.
- Gartman, V., L. Bulling, M. Dahmen, G. Geibler, and J. Koppel. 2016. Mitigation measures for wildlife in wind energy development, consolidating the state of knowledge Part 2: operation, decommissioning. Journal of Environmental Assessment Policy and Management 18:1-31 doi:10.1142/S1464333216500149.
- Gauthreaux, S.A. 1991. The Flight Behavior of Migrating Birds in Changing Wind Fields; Radar and Visual Analyses. American Zoologist 31:187-204.
- González-Solís, J., J.P. Croxall, D. Oro, and X. Ruiz. 2007. Trans equatorial migration and mixing in the wintering areas of a pelagic seabird. Frontiers in Ecology and the Environment, 5(6):297-301.
- Good, T.P. 1998. Great Black-backed Gull (Larus marinus), The Birds of North America (P.G. Rodewald, Ed.). Ithaca: Cornell Lab of Ornithology. Accessed July 3, 2017 from: https://birdsna.org/Species-Account/bna/species/gbbgul.
- Goodale, M. W., and I. J Stenhouse. 2016. A conceptual model to determine vulnerability of wildlife populations to offshore wind energy development. Human–Wildlife Interactions 10(1):53–61.

- Goodrich, L.J. and J.P. Smith. 2008. Raptor migration in North America. In Bildstein, K.L., J.P. Smith, I.E. Ruelas, and R.R. Veit. Status of North America's birds of prey. Series in Ornithology 3. Nuttall Ornithological Club. Cambridge, Massachusetts, and American Ornithologists' Union, Washington, D.C., USA. 37–149.
- Gordon, C.E., and C. Nations, 2016. Collision Risk Model for "rufa" Red Knots (Calidris canutus rufa) Interacting with a Proposed Offshore Wind Energy Facility in Nantucket Sound, Massachusetts. U.S. Department of the Interior, Bureau of Ocean Energy Management, Sterling, Virginia. OCS Study BOEM 2016-045.
- Goudie, R.I., G.J. Robertson, and A. Reed. 2000. Common Eider (Somateria mollissima), The Birds of North America (P.G. Rodewald, Ed.). Ithaca: Cornell Lab of Ornithology. Accessed 13 June 2017 from: https://birdsna.org/Species-Account/bna/species/comeid.
- Green, M. 2004. Flying with the Wind Spring Migration of Arctic-Breeding Waders and Geese over South Sweden. Ardea 92(2):145-160.
- Guillemette, M., J.H. Himmelman, C. Barette, and A. Reed. 1993. Habitat selection by common eiders in winter and its interaction with flock size. Canadian Journal of Zoology 71(6):1259-1266.
- Hagan, J.M., and J.R. Walters. 1990. Foraging Behavior, Reproductive Success, and Colonial Nesting in Ospreys. The Auk 107:506-521.
- Halley, D.J. and P. Hopshaug. 2007. Breeding and overland flight of red-throated divers Gavia stellata at Smøla, Norway, in relation to the Smøla wind farm. NINA Rapport, 297, 26.
- Hallgrimsson, G.T., N.D. van Swelm, H.V. Gunnarsson, T.B. Johnson, and C.L. Rutt. 2011. First two records of European-banded Lesser Black-backed Gulls Larus fuscus in America. Marine Ornithology, 39, 137-139.
- Haney, J.C. 1985. Band-rumped Storm-Petrel occurrences in relation to upwelling off the coast of the southeastern United States. The Wilson Bulletin, 97(4):543-547.
- ______.1990. Winter habitat of Common Loons on the continental shelf of the southeastern United States. The Wilson Bulletin, 253-263.
- Hatch S.K., E.E. Connelly, T.J. Divoll, I.J. Stenhouse, and K.A. Williams. 2013. Offshore Observations of Eastern Red Bats (Lasiurus borealis) in the Mid-Atlantic United States Using Multiple Survey Methods. PLoS ONE 8(12):e83803. doi:10.1371/journal. pone.0083803
- Hatch, S.A., G.J. Robertson, and P. Herron Baird. 2009. Black-legged Kittiwake (Rissa tridactyla), The Birds of North America (P. G. Rodewald, Ed.). Ithaca: Cornell Lab of Ornithology. https://birdsna.org/Species-Account/bna/species/bklkit. Accessed June 30, 2017.
- Hayes, M.A. 2013. Bats Killed in Large Numbers at United States Wind Energy Facilities. BioScience 63(12):975-979.
- Heath, S.R., E.H. Dunn, and D.J. Agro. 2009. Black Tern (Chlidonias niger), The Birds of North America (P.G. Rodewald, Ed.). Ithaca: Cornell Lab of Ornithology. Accessed 11 July 2017 from: https://birdsna.org/Species-Account/bna/species/blkter.
- Horton T.W., R.O. Bierregaard, P, Zawar-Reza, R.N. Holdaway, and P. Sagar. 2014. Juvenile Osprey Navigation during Trans-Oceanic Migration. PLoS ONE 9(12):e114557. doi:10.1371/journal.pone. 011455.
- Hull, C.L., E.M. Stark, S. Peruzzo, and C.C. Sims. 2013. Avian collisions at two wind farms in Tasmania, Australia: taxonomic and ecological characteristics of colliders versus non-colliders. New Zealand Journal of Zoology, 40(1):47-62.
- Huntington, C.E., R.G. Butler, and R. Mauck. 1996. Leach's Storm-Petrel (Oceanodroma leucorhoa), The Birds of North America (P. G. Rodewald, Ed.). Ithaca: Cornell Lab of Ornithology. Accessed 23 June 2017 from: https://birdsna.org/Species-Account/bna/ species/lcspet.
- Johnson, J. B., J. E. Gates, and N. P. Zerge. 2011. Monitoring seasonal bat activity on a coastal barrier island in Maryland, USA. Environmental Monitoring and Assessments. 173: 685-699.
- Johnston, A., A.S. Cook, L.J. Wright, E.M. Humphreys, and N.H. Burton. 2014. Modelling flight heights of marine birds to more accurately assess collision risk with offshore wind turbines. Journal of Applied Ecology, 51(1):31-41.
- Jones, P.H. 1979. Roosting behaviour of Long-tailed Ducks in relation to possible oil pollution. Wildfowl 30(30):155-158.
- Katzner, T.B.W., T.A. Smith, D. Miller, Brandes, J. Cooper, M. Lanzone, D. Brauning, C. Farmer, S. Harding, D.E. Kramar, C. Koppie, C. Maisonneuve, M. Martell, E.K. Mojica, C. Todd, J.A. Tremblay, M. Wheeler, D.F. Brinker, T.E. Chubbs, R. Gubler, K. O'Malley, S. Mehus, B. Porter, R.P. Brooks, B.D. Watts, and K.L. Bildstein. 2012. Status, biology and conservation priorities for North America's eastern golden eagle population (Aquila chrysaetos) population. The Auk 129 (1):168-176.
- Kaufman, K. 2001. Lives of North American Birds. New York, NY. Houghton Mifflin Harcourt.

- Kenow, K.P., D. Adams, N. Schoch, D.C. Evers, W. Hanson, D. Yates, L. Savoy, T.J. Fox, A. Major. R. Kratt, and J. Ozard. 2009. Migration patterns and wintering range of Common Loons breeding in the northeastern United States. Waterbirds, 32(2):234-247.
- Kerlinger, P. and F.R. Moore. 1989. Atmospheric structure and avian migration. In Current ornithology, Volume 6, edited by D.M. Power 109–141. New York: Plenum Press.
- Kerlinger, P., J.D. Cherry, and K.D. Powers. 1982. Records of Migrant Hawks from the North Atlantic Ocean. Auk 100:488-490.
- Kidwell, D.M. 2007. Habitat use of surf scoters wintering in the mesohaline region of the mainstem Chesapeake Bay, Maryland. University of Maryland, College Park.
- Kinlan, B.P., A.J. Winship, T.P. White, and J. Christensen. 2016. Modeling At-Sea Occurrence and Abundance of Marine Birds to Support Atlantic Marine Renewable Energy Planning: Phase I Report. U.S. Department of the Interior, Bureau of Ocean Energy Management, Office of Renewable Energy Programs, Sterling, VA. OCS Study BOEM 2016. Accessed 2 December 2016 from: https://www.data.boem.gov/PI/PDFImages/ESPIS/5/5512.pdf.
- Klaassen, R.H., B.J. Ens, J. Shamoun-Baranes, K.M. Exo, and F. Bairlein. 2011. Migration strategy of a flight generalist, the Lesser Blackbacked Gull Larus fuscus. Behavioral Ecology, 23(1):58-68.
- Klain, S., S. MacDonald, and N. Battista. 2015. Engaging communities in offshore wind: case studies and lessons learned from New England Islands. Island Institute. Accessed 12 July 2017 from: http://www.islandinstitute.org/sites/default/files/ EngagingCommunitiesOffshoreWind_2015_web.pdf.
- Krebs, C. 1989. Ecological Methodology. HarperCollins, New York.
- Kunz, T.H, E.B. Arnett, W.P. Erickson, A.R. Hoar, G.D. Johnson, R.P. Larkin, M.D. Strickland, R.W. Thresher, and M.D. Tuttle. 2007. Ecological impacts of wind energy development on bats: questions, research needs, and hypotheses. Frontiers in Ecology and the Environment 5(6):315–324.
- Ladin, Z.S. 2010. Bioenergetics and food use of wintering and staging Atlantic brant (Doctoral dissertation, University of Delaware).
- Larsen, J.K., and M. Guillemette. 2007. Effects of wind turbines on flight behaviour of wintering common eiders: implications for habitat use and collision risk. Journal of Applied Ecology, 44(3):516-522.
- Lavers, J., J.M. Hipfner, and G. Chapdelaine. 2009. Razorbill (Alca torda), The Birds of North America (P.G. Rodewald, Ed.). Ithaca: Cornell Lab of Ornithology. Accessed 29 June 2017 from: https://birdsna.org/Species-Account/bna/species/razorb.
- Lee, D.S. 1984. Petrels and storm-petrels in North Carolina's offshore waters: including species previously unrecorded for North America. American Birds 38(2):151-163.
- _____.1995. The pelagic ecology of Manx Shearwaters Puffinus off the southeastern United States of America. Marine Ornithology 23(2):107-119.
- Lee, D.S. and J.C. Haney. 1996. Manx Shearwater (Puffinus puffinus), The Birds of North America (P.G. Rodewald, Ed.). Ithaca: Cornell Lab of Ornithology. Accessed 22 June 2017 from: https://birdsna.org/Species-Account/bna/species/manshe.
- Leopold, M.F., R.S.A. van Bemmelen and A. Zuur. 2012. Responses of local birds to the offshore wind farms PAWP and OWEZ off the Dutch mainland coast (No. C151/12). IMARES.
- Levine, E. 1998. Bull's Birds of New York State. Cornell University Press.
- Lewis, T.L., D. Esler, W.S. Boyd, and R. Žydelis. 2005. Nocturnal foraging behavior of wintering Surf Scoters and White-winged Scoters. The Condor, 107(3)637-647.
- Lewis, T.L., D.H. Ward, J.S. Sedinger, A. Reed and D.V. Derksen. 2013. Brant (Branta bernicla), The Birds of North America (P.G. Rodewald, Ed.). Ithaca: Cornell Lab of Ornithology. Accessed 13 June 2017 from: https://birdsna.org/Species-Account/bna/ species/brant.
- Lindeboom, H.J., H.J. Kouwenhoven, M.J.N. Bergman, S. Bouma, S.M.J.M. Brasseur, R. Daan, R.C. Fijn, D. de Haan, S. Dirksen, R. van Hal, R. Hille Ris Lambers, R. ter Hofstede, K.L. Krijgsveld, M. Leopold, and M. Scheidat. 2011. Short-term ecological effects of an offshore wind farm in the Dutch coastal zone; a compilation. Environmental Research Letters 6(3):035101.
- Livingston, S.A., C.S. Todd, W.B. Krohn and R.B. Owen, Jr. 1990. Habitat models for nesting bald eagles in Maine. Journal of Wildlife Management. 54(4):644-653.
- Loring, P.H., P.W. Paton, J.E. Osenkowski, S.G. Gilliland, J.P. L. Savard, and S.R. Mcwilliams. 2014. Habitat use and selection of black scoters in southern New England and siting of offshore wind energy facilities. The Journal of Wildlife Management, 78(4):645-656.
- Loring, P.H., P.W. Paton, S.R. McWilliams, R.A. McKinney, and C.A. Oviatt. 2013. Densities of wintering scoters in relation to benthic prey assemblages in a North Atlantic estuary. Waterbirds 36(2):144-155.

- Loss, S. R., T. Will, S. S. Loss, P. P. Marra. 2014a. Bird–building collisions in the United States: Estimates of annual mortality and species vulnerability. The Condor, 116(1), 8-23.
- Loss, S. R., T. Will, P. P. Marra. 2014b. Estimation of bird vehicle collision mortality on US roads. The Journal of Wildlife Management, 78(5), 763-771.

... 2013a. The impact of free-ranging domestic cats on wildlife of the United States. Nature communications, 4, 1396.

- _____. 2013b. Estimates of bird collision mortality at wind facilities in the contiguous United States. Biological Conservation, 168, 201-209.
- Lowther, P.E., A.W. Diamond, S.W. Kress, G.J. Robertson, and K. Russell. 2002. Atlantic Puffin (Fratercula arctica), The Birds of North America (P.G. Rodewald, Ed.). Ithaca: Cornell Lab of Ornithology. Accessed 29 June 2017 from: https://birdsna.org/Species-Account/bna/species/atlpuf.
- Macleod-Nolan, C. 2017. Annual Roseate Tern Newsletter 2016. RSPB, Nature Recovery Unit. Accessed 30 June 2017 from: http://roseatetern.org/uploads/3/8/5/8/3858829/roseate_tern_newsletter_2016_issue_10.pdf.
- Mallory, M.L., J.A. Akearok, D.B. Edwards, K. O'Donovan, and C.D. Gilbert. 2008. Autumn migration and wintering of northern fulmars (Fulmarus glacialis) from the Canadian high Arctic. Polar Biology, 31(6):745-750.
- Mallory, M.L., S.A. Hatch, and D.N. Nettleship. 2012. Northern Fulmar (Fulmarus glacialis), The Birds of North America (P. G. Rodewald, Ed.). Ithaca: Cornell Lab of Ornithology. Accessed 20 June 2017 from: https://birdsna.org/Species-Account/bna/species/norful.
- Marques, A.T., H. Batalha, S. Rodrigues, H. Costa, M.J.R. Pereira, C. Fonseca, M. Mascarenhas, M., and J. Bernardino. 2014. Understanding bird collisions at wind farms: an updated review on the causes and possible mitigation strategies. Biological Conservation 179:40–52.
- Martell, M.S., C.J. Henny, P.E. Nye, and M.J. Solensky. 2001. Fall migration routes, timing, and wintering sites of North American Ospreys as determined by satellite telemetry. Condor 103:715–724
- Martell, M.S., R.O. Bierregaard, Jr., B.E. Washburn, J.E. Elliott, C.J. Henry, R.S. Kennedy, and I. MacLeod. 2014. The Spring Migration of Adult North American Osprey. USDA National Wildlife Research Center Staff Publications. Paper 1526. http://digitalcommons.unl. edu/icwdm_usdanwrc/1526
- Masden, E.A., D.T. Haydon, A.D. Fox, and R.W. Furness. 2010. Barriers to movement: modelling energetic costs of avoiding marine wind farms amongst breeding seabirds. Marine Pollution Bulletin, 60(7):1085-1091.
- Massachusetts Audubon Society (Mass Audubon). 2017. Breeding Bird Atlas 2 Species Accounts: Leach's Storm-Petrel, Oceanodroma leucorhoa. Accessed 22 June 2017 from: http://www.massaudubon.org/our-conservation-work/wildlife-research-conservation/ statewide-bird-monitoring/breeding-bird-atlases/bba2/find-a-bird/(id)/780.
- McCafferty, D.J. 2013. Applications of thermal imaging in avian science. Ibis, 155(1):4-15.
- McCann, J. 2012. Developing Environmental Protocols and Modeling Tools to Support Ocean Renewable Energy and Stewardship. U.S. Department of the Interior, Bureau of Ocean Energy Management, Office of Renewable Energy, Herndon, VA., OCS Study BOEM 2012- 082. 626 pp.
- McClintock C.P., T.C. Williams, and J.M. Teal. 1978. Autumnal Bird Migration Observed from Ships in the Western North Atlantic Ocean. Bird-Banding 49(3):262-277.
- McFarlane Tranquilla, L.A., W.A. Montevecchi, A. Hedd, D.A. Fifield, C.M. Burke, P.A. Smith, P.M. Regular, G.J. Robertson, A.J. Gaston, and R.A. Phillips. 2013. Multiple-colony winter habitat use by murres Uria spp. in the Northwest Atlantic Ocean: implications for marine risk assessment. Marine Ecology Progress Series 472:287-303.
- McKnight, A., D.B. Irons, A.J. Allyn, K.M. Sullivan, and R.M. Suryan. 2011. Winter dispersal and activity patterns of post-breeding blacklegged kittiwakes Rissa tridactyla from Prince William Sound, Alaska. Marine Ecology Progress Series 442:241-253.
- Menza, C., B.P. Kinlan, D.S. Dorfman, M. Poti and C. Caldow (eds.). 2012. A Biogeographic Assessment of Seabirds, Deep Sea Corals and Ocean Habitats of the New York Bight: Science to Support Offshore Spatial Planning. NOAA Technical Memorandum NOS NCCOS 141. Silver Spring, MD. 224 pp.
- Moilanen, A. 2012. Planning impact avoidance and biodiversity offsetting using software for spatial conservation prioritization. Wildlife Research 40:153–162.
- Mojica, E.K., B.D. Watts, and C.L. Turrin. 2016. Utilization porobability map for migrating bald eagles in northeastern North American: a tool for siting wind energy facilities and other flight hazards. PLoS ONE 11(6):e0157807. doi:10.1371/journal.pone.0157807.
- Mojica, E.K., J.M. Meyers, B.A. Millsap, and K.L. Haley. 2008. Migration of Florida subadult Bald Eagles. Wilson Journal of Ornithology 120(2):304–310.

Montevecchi, W.A. and I.J. Stenhouse. 2002. Dovekie (Alle alle), The Birds of North America (P. G. Rodewald, Ed.). Ithaca: Cornell Lab of Ornithology. Accessed 29 June 2017 from: https://birdsna.org/Species-Account/bna/species/doveki.

Mowbray, T.B. 2002. Northern Gannet (Morus bassanus), The Birds of North America (P. G. Rodewald, Ed.). Ithaca: Cornell Lab of Ornithology. Accessed 23 June 2017 from: https://birdsna.org/Species-Account/bna/species/norgan.

Mudge, G.P., and D.S. Allen. 1980. Winter seaducks in the Moray and Dornoch Firths, Scotland. Wildfowl 31(31):123-130.

National Audubon Society. 2015. Audubon's Birds and Climate Change Report: A Primer for Practitioners. National Audubon Society, New York. Contributors: Gary Langham, Justin Schuetz, Candan Soykan, Chad Wilsey, Tom Auer, Geoff LeBaron, Connie Sanchez, Trish Distler. Version 1.3.

___. 2017. Guide to North American Birds. Accessed 1 June 2017 from: http://www.audubon.org/bird-guide.

National Park Service. 2015a. Protecting Migrating Shorebirds at Cape Cod National Seashore. Available at Accessed July 5, 2017 from: https://www.nps.gov/caco/learn/news/protecting-migrating-shorebirds-at-cape-cod-national-seashore.htm.

- New York Department of Environmental Conservation (NYSDEC). 2017. Black Tern Fact Sheet. Accessed 4 July 2017 from: http://www. dec.ny.gov/animals/60683.html.
- New York Department of State. 2013. Offshore Atlantic Ocean Study. Accessed 28 June 2017 from: https://docs.dos.ny.gov/ communitieswaterfronts/ocean_docs/NYSDOS_Offshore_Atlantic_Ocean_Study.pdf.
- New York State Energy Research and Development Authority (NYSERDA). 2015. Advancing the Environmentally Responsible Development of Offshore Wind Energy in New York State: A Regulatory Review and Stakeholder Perceptions, NYSERDA Report 15-16. Prepared by Wing Goodale and Kate Williams (Biodiversity Research Institute, Portland, ME). Accessed 17 July 2017 from: www.nyserda.ny.gov/publications.
- Niles, L.J., J. Burger, R.R. Porter, A.D. Dey, C.D. T. Minton, P.M. Gonzalez, A.J. Baker, J.W. Fox, AND C. Gordan. 2010. First results using light level geolocators to track Red Knots in the Western Hemisphere show rapid and long intercontinental flights and new details of migration paths. Wader Study Group Bulletin 117:1–8.
- Nisbet, I., M. Gochfeld, and J. Burger. 2014. Roseate Tern (Sterna dougallii), The Birds of North America Online (A. Poole, Ed.). Ithaca: Cornell Lab of Ornithology; Retrieved from the Birds of North America Online: http://bna.birds.cornell.edu/bna/species/370 doi:10.2173/bna.370.
- Nisbet, I.C. 2002.Common Tern (Sterna hirundo), The Birds of North America (P.G. Rodewald, Ed.). Ithaca: Cornell Lab of Ornithology. Accessed 5 July 2017 from: https://birdsna.org/Species-Account/bna/species/comter.
- Nisbet, I.C.T. 1984. Migration and winter quarters of North American roseate terns as shown by banding recoveries. Journal of Field Ornithology 55:1-17.
- Nisbet, I.C., D.V. Weseloh, C.E. Hebert, M.L. Mallory, A.F. Poole, J.C. Ellis, P. Pyle, and M.A. Patten. 2017. Herring Gull (Larus argentatus), The Birds of North America (P. G. Rodewald, Ed.). Ithaca: Cornell Lab of Ornithology. Accessed 3 July 2017 from: https://birdsna. org/Species-Account/bna/species/hergul.
- Normandeau Associates, Inc. (Normandeau). 2017. Digital Aerial Baseline Survey of Marine Wildlife in Support of Offshore Wind Energy. Accessed 10 June 2017 from: https://remote.normandeau.com/nys_overview.php.
- Nye, P. 2010. New York State Bald Eagle Report 2010. New York State Department of Environmental Conservation. Albany, NY. Accessed 30 June 2017 from: http://www.dec.ny.gov/docs/wildlife_pdf/baea2010.pdf.
- O'Connell, A.F., B. Gardner, A.T. Gilbert, and K. Laurent, 2009, Compendium of Avian Occurrence Information for the Continental Shelf Waters along the Atlantic Coast of the United States, Final Report (Database Section - Seabirds). Prepared by the USGS Patuxent Wildlife Research Center, Beltsville, MD. U.S. Department of the Interior, Geological Survey, and Bureau of Ocean Energy Management Headquarters, OCS Study BOEM 2012-076.
- Orr, T., Herz, S., and Oakley, D. 2013. Evaluation of Lighting Schemes for Offshore Wind Facilities and Impacts to Local Environments. U.S. Dept. of the Interior, Bureau of Ocean Energy Management, Office of Renewable Energy Programs, Herndon, VA. OCS Study BOEM 2013-0116.
- Pelletier, S.K., K. Omland, K.S. Watrous, T.S. Peterson. 2013. Information Synthesis on the Potential for Bat Interactions with Offshore Wind Facilities – Final Report. U.S. Department of the Interior, Bureau of Ocean Energy Management, Headquarters, Herndon, VA. OCS Study BOEM 2013-01163. 119 pp.

- Petersen, I.B., T.K. Christensen, J. Kahlert, M. Desholm, and A.D. Fox. 2006. Final Results of Bird Studies at the Offshore Wind Farms at Nysted and Horns Rev, Denmark. National Environmental Research Institute, Ministry of the Environment, Denmark.
- Petersen, I.K., M.L. MacKenzie, E. Rexstad, M.S. Wisz, and A.D. Fox. 2011. Comparing pre-and post-construction distributions of longtailed ducks Clangula hyemalis in and around the Nysted offshore wind farm, Denmark: a quasi-designed experiment accounting for imperfect detection, local surface features and autocorrelation. CREEM Technical Report 2011-1.
- Phillips, R.A., M.K. Petersen, K. Lilliendahl, J. Solmundsson, K.C. Hamer, C.J. Camphuysen, B. Zonfrillo. 1999. Diet of the northern fulmar Fulmarus glacialis: reliance on commercial fisheries? Marine Biology 135(1):159-170.
- Piersma, T. and J. Jukema. 1990. Budgeting the Flight of a Long-Distance Migrant: Changes in Nutrient Reserve Levels of Bar-Tailed Godwits at Successive Spring Staging Sites. Ardea 78:315-337.
- Plonczkier, P. and I.C. Simms. 2012. Radar monitoring of migrating pink footed geese: behavioural responses to offshore wind farm development. Journal of Applied Ecology 49(5):1187-1194.
- Pollet, I.L., D. Shutler, J.W. Chardine, and J.P. Ryder. 2012. Ring-billed Gull (Larus delawarensis), The Birds of North America (P. G. Rodewald, Ed.). Ithaca: Cornell Lab of Ornithology. Accessed 30 June 2017 from: https://birdsna.org/Species-Account/bna/ species/ribgul.
- Pollet, I. L., R. A. Ronconi, I. Jonsen, M. L. Leonard, P. D. Taylor, and D. Shutler. 2014. Foraging movements of Leach's storm petrels Oceanodroma leucorhoa during incubation. Journal of Avian Biology, 45(4), 305-314.
- Powers, K.D. 1984. Pelagic distributions of marine birds off the northeastern United States. U.S. Department of Commerce, National Oceanic and Atmospheric Administration, National Marine Fisheries Service, Northeast Fisheries Center.
- Prevost, Y. 1979. Osprey-bald eagle interactions at a common foraging site. Auk 96:413-414.
- Richardson, W.J. and S.R. Johnson. 1981. Waterbird migration near the Yukon and Alaskan coast of the Beaufort Sea: I. Timing, routes and numbers in spring. Arctic 108-121.
- Robertson, Gregory J. and J-P.L. Savard. 2002. Long-tailed Duck (Clangula hyemalis), The Birds of North America (P. G. Rodewald, Ed.). Ithaca: Cornell Lab of Ornithology. Accessed 14 June 2017 from: https://birdsna.org/Species-Account/bna/species/lotduc.
- Robinson Willmott, J.C., G. Forcey, and A. Kent. 2013. The Relative Vulnerability of Migratory Bird Species to Offshore Wind Energy Projects on the Atlantic Outer Continental Shelf: An Assessment Method and Database. Final Report to the U.S. Department of the Interior, Bureau of Ocean Energy Management, Office of Renewable Energy Programs. OCS Study BOEM 2013-207. 275 pp.
- Rodewald, P. (Editor). 2015. The Birds of North America: https://birdsna.org. Cornell Laboratory of Ornithology, Ithaca, NY.
- Ronconi, R.A., K.A. Allard, and P. D. Taylor. 2015. Bird interactions with offshore oil and gas platforms: review of impacts and monitoring techniques. Journal of Environmental Management 147:34-45.
- Rowlett, R.A. 1980. Observations of marine birds and mammals in the northern Chesapeake bight (No. 80/04). U.S. Fish and Wildlife Service.
- Rubega, M.A., D. Schamel, and D.M. Tracy. 2000. Red-necked Phalarope (Phalaropus lobatus), The Birds of North America (P. G. Rodewald, Ed.). Ithaca: Cornell Lab of Ornithology. Accessed 28 June 2017 from: https://birdsna.org/Species-Account/bna/ species/renpha.
- Sanger, G.A. and R.D. Jones Jr. 1981. The winter feeding ecology and trophic relationships of marine birds in Kachemak Bay, Alaska. Anchorage, AK: U.S. Fish and Wildlife Service.
- Schmaljohann, H., F. Liechti, E. Bächler, T. Steuri, and B. Bruderer, B. 2008. Quantification of bird migration by radar–a detection probability problem. Ibis, 150(2):342-355.
- Sea Duck Joint Venture. 2016. Sea Duck Information Series: Black Scoter (Melanitta Americana). Accessed 19 June 2017 from: http:// seaduckjv.org/wp-content/uploads/2014/08/BLSC_SppFactSheet_July2016.pdf.
- Shealer, D.A., and S.W. Kress. 1994. Post-breeding movements and prey selection of Roseate Terns at Stratton Island, Maine. Journal of Field Ornithology 65:349-362.
- Sherwin, H.A., W.I. Montgomery, and M.G. Lundy. 2012. The impact and implications of climate change for bats. Mammal Review 43(3):171-182.
- Shuford, W.D. 1999. Status assessment and conservation plan for the black tern (Chlidonias niger surinamensis) in North America. U.S. Department of Interior, U.S. Fish and Wildlife Service, Denver, CO.
- Silverman, E.D., D.T. Saalfeld, J.B. Leirness, and M.D. Koneff. 2013. Wintering sea duck distribution along the Atlantic Coast of the United States. Journal of Fish and Wildlife Management, 4(1):178-198.

- Singh, K., E. D. Baker, and M. A. Lackner. 2015. Curtailing wind turbine operations to reduce avian mortality. Renewable Energy, 78, 351–356.
- Sittler, B., A. Aebischer, and O. Gilg. 2011. Post-breeding migration of four Long-tailed Skuas (Stercorarius longicaudus) from North and East Greenland to West Africa. Journal of Ornithology, 152(2):375-381.
- Sjollema, A.L., J.E. Gates, R.H. Hilderbrand, and J. Sherwell. 2014. Offshore Activity of Bats along the Mid-Atlantic Coast. Northeastern Naturalist 21(2):154-163.
- Slotterback, J.W. 2002. Band-rumped Storm-Petrel (Oceanodroma castro), The Birds of North America (P. G. Rodewald, Ed.). Ithaca: Cornell Lab of Ornithology. Accessed 23 June 2017 from: https://birdsna.org/Species-Account/bna/species/barpet.
- Smith, L., and K.E. Clark. 2016. New Jersey Bald Eagle Project, 2016. New Jersey Department of Environmental Protection Division of Fish and Wildlife. Accessed 5 July 2017 from: http://www.njfishandwildlife.com/ensp/pdf/eglrpt16.pdf.
- Snell, R.R. 2002. Iceland Gull (Larus glaucoides), The Birds of North America (P. G. Rodewald, Ed.). Ithaca: Cornell Lab of Ornithology. Accessed 3 July 2017 from: https://birdsna.org/Species-Account/bna/species/icegul. doi:10.2173/bna.699a.
- Stantec Consulting Services, Inc. (Stantec). 2016. Long-term Bat Monitoring on Islands, Offshore Structures, and Coastal Sites in the Gulf of Maine, Mid-Atlantic, and Great Lakes Final Report. Prepared for the U.S. Department of Energy. January 15, 2016. 171 pp.
- Stapanian, M.A., M.T. Bur, J.T. Tyson, T.W. Seamans, and B.F. Blackwell. 2002. Foraging locations of double-crested cormorants on western Lake Erie: site characteristics and spatial associations with prey fish densities. Journal of Great Lakes Research, 28(2):155-171.
- Stegemann, E. and A. Hicks. n.d. Bats of New York. New York State Department of Environmental Conservation.
- Stott, R.S., and D.P. Olson. 1973. Food Habitat Relationship of Sea Ducks on the New Hampshire Coastline. Ecology, 54(5):996-1007.
- Thompson, B.C., J.A. Jackson, J. Burger, L.A. Hill, E.M. Kirsch, and J.L. Atwood.1997. Least Tern (Sternula antillarum), The Birds of North America (P. G. Rodewald, Ed.). Ithaca: Cornell Lab of Ornithology. Accessed July 11, 2017 from: https://birdsna.org/Species-Account/bna/species/leater1.
- Tracy, D.M., D. Schamel, and J. Dale. 2002. Red Phalarope (Phalaropus fulicarius), The Birds of North America (P. G. Rodewald, Ed.). Ithaca: Cornell Lab of Ornithology. Accessed June 28, 2017 from: https://birdsna.org/Species-Account/bna/species/redpha1.
- Trull, P., S. Hecker, M.J. Watson, and I.C.T. Nisbet. 1999. Staging of Roseate Terns (Sterna dougallii) in the post-breeding period around Cape Cod, Massachusetts, USA. Atlantic Seabirds 1:145-158.
- U.S. Fish and Wildlife Service (USFWS). 1996. Piping Plover (Charadrius melodus), Atlantic Coast Population, Revised Recovery Plan. Hadley, Massachusetts, 258 pp.
 - _____.1997. Significant habitats and habitat complexes of the New York Bight Watershed. USFWS Southern New England, New York Bight Coastal Ecosystems Program. Charlestown, Rhode Island. Accessed July 1, 2107 from: https://nctc.fws.gov/pubs5/web_link/text/toc.htm.
 - _____. 2008. Birds of Conservation Concern 2008. United States Department of Interior, Fish and Wildlife Service, Division of Migratory Bird Management, Arlington, Virginia. 85 pp. Accessed June 7, 2017 from: https://www.fws.gov/migratorybirds/pdf/grants/BirdsofConservationConcern2008.pdf.
 - ____. 2013a. ESA Basics. Accessed June 7, 2017 from: http://www.fws.gov/endangered/esa-library/pdf/ESA_basics.pdf.
 - ___. 2013b. General Provisions; Revised List of Migratory Birds. 78FR 65844-65864.
 - . 2013c. CD-B53: Enforcement of the Migratory Bird Treaty Act as it Relates to Industry and Agriculture. Accessed June 7, 2017 from: http://katubim.s3.amazonaws.com/OLE%20Memo%20Re%20MBTA%20Enf%20Discretion%2010-2012.pdf.
 - _____. 2014. Digest of Federal Resource Laws of Interest to the U.S. Fish and Wildlife Service: Migratory Bird Treaty Act of 1918. Accessed June 7, 2017 from: http://www.fws.gov/laws/lawsdigest/migtrea.html.
 - _____. 2016. The Bald and Golden Eagle Protection Act. Accessed June 7, 2017 from: http://www.fws.gov/midwest/midwestbird/ eaglepermits/bagepa.html.
 - ____. 2017. Information for Planning and Conservation (IPaC). Accessed at https://ecos.fws.gov/ipac/ on 1 June 2017
 - ____.n.d. North American Shorebird Taxonomy An Aid to Identification. Accessed June 28, 2017 from: https://www.fws.gov/ alaska/external/education/pdf/shorebird%20morphology%20and%20taxonomy.pdf.
- U.S. Geological Survey (USGS). 2013. Atlantic Offshore Seabird Dataset Catalog. Patuxent Wildlife Research Center. Accessed June 1, 2017 from: https://marinecadastre.gov/dataregistry/search/dataset/7701E1D1-8C12-4F82-A06A-3E64A0A0F893.

- Vanermen, N., T. Onkelinx, W. Courtens, H. Verstraete, W. Eric, M. Stienen. 2015. Seabird avoidance and attraction at an offshore wind farm in the Belgian part of the North Sea. Hydrobiologia, 756(1):51.
- Viet, R., and W. Petersen. 1993. Birds of Massachusetts. Massachusetts Audubon Society, Lincoln, Massachusetts.
- Viet, R.R, H.F. Goyert, T.P. White, M.C. Martin, L.L. Manne, and A. Gilbert. 2015. Pelagic Seabirds off the East Coast of the United States 2008-2013. US Dept. of the Interior, Bureau of Ocean Energy Management, Office of Renewable Energy Programs, Sterling, VA. OCS Study BOEM 2015-024. 186 pp.
- Wickliffe, L.C. and P.G. Jodice. 2010. Seabird attendance at shrimp trawlers in nearshore waters of South Carolina. Marine Ornithology, 38, 31-39
- Wiley, R.H. and D.S. Lee. 1998. Long-tailed Jaeger (Stercorarius longicaudus), The Birds of North America (P. G. Rodewald, Ed.). Ithaca: Cornell Lab of Ornithology. https://birdsna.org/Species-Account/bna/species/lotjae. Accessed June 27, 2017.

_____. 1999. Parasitic Jaeger (Stercorarius parasiticus), The Birds of North America (P. G. Rodewald, Ed.). Ithaca: Cornell Lab of Ornithology. https://birdsna.org/Species-Account/bna/species/parjae. Accessed June 27, 2017.

_____. 2000. Pomarine Jaeger (Stercorarius pomarinus), The Birds of North America (P. G. Rodewald, Ed.). Ithaca: Cornell Lab of Ornithology. https://birdsna.org/Species-Account/bna/species/pomjae. Accessed June 27, 2017.

- Winiarski, K.J., D.L. Miller, P.W. C. Paton, and S.R. McWilliams. 2014. A spatial conservation prioritization approach for protecting marine birds given proposed offshore wind energy development. Biological Conservation 169:79-88.
- Wood, P.B., M.W. Collopy, and C.M. Sekerak. 1998. Postfledging nest dependence period for Bald Eagles in Florida. Journal of Wildlife Management 62:333–339.
- Wright, L.J., V.H. Ross-Smith, D. Massimino, D. Dadam, A.S. C.P. Cook, and N. H.K. Burton. 2012. Assessing the risk of offshore wind farm development to migratory birds designated as features of UK Special Protection Areas (and other Annex 1 species). British Trust for Ornithology.

Zimmerman, G.S. 1998. Inventory and habitat use of bats along the central coast of Maine. Thesis, University of Maine, USA.

COST STUDY

ADEME. 2017. Assessment, strategy and prospects of wind power. ADEME.

- BVG Associates. 2010. Offshore wind cost of energy model. Energy Technologies Institute.
- BVG Associates. 2011. Offshore wind Forecasts of future costs and benefits.RenewableUK.
- BVG Associates. 2011. Technology roadmapping to highlight investment opportunities. International energy company.
- BVG Associates. 2012. POWERS fund due diligence. Scottish Enterprise.
- BVG Associates. 2012. Cost analysis of offshore wind projects.Renewables Advisory Board.
- BVG Associates. 2012. Offshore wind cost reduction pathways study technology and supply chain work streams. The Crown Estate.
- BVG Associates. 2012. Identification of innovations for the serial fabrication of steel foundations and assessment of associated cost benefit. The Carbon Trust.
- BVG Associates. 2013. Sharing best practice assessment of the impact on LCOE. The Crown Estate.
- BVG Associates. 2013. Cost Reduction Study Comparison. The Crown Estate.
- BVG Associates. 2013. Array cable connector solution cost model and workshop. Cable connector manufacturer.
- BVG Associates. 2014. LCOE Forecast for wind farms. Energy Technologies Institute.
- BVG Associates. 2014. Future renewable energy costs: onshore wind. KIC InnoEnergy.
- BVG Associates. 2014. Long term cost potential floating offshore wind. International energy company.
- BVG Associates. 2015. Outlook for LCOE for European offshore wind farms with fixed and floating foundations with FIDs in 2015, 2025, and 2035.Project developer.
- BVG Associates. 2015. Approaches to cost reduction in offshore wind. Committee on Climate Change.
- BVG Associates. 2015. Cost of energy model.DECC.

BVG Associates. 2015. Offshore wind technology Innovation outlook for its deployment in the next three decades..International Renewable Energy Agency.

BVG Associates. 2015. Impact on LCOE of the Boom Lock tool. High Wind.

BVG Associates. 2015. Cost benefit of innovative export cable repair technology. Power Cable Services Ltd via DECC.

BVG Associates. 2016. Future renewable energy costs: offshore wind (update). KIC InnoEnergy.

BVG Associates. 2016. Offshore wind technology: Innovation outlook for its deployment to 2045. IRENA.

Carbon Trust. 2012. Technology Innovation Needs Assessment (TINA): Offshore Wind Power Summary Report. LCICG.

Deutsches Institut für Entwicklungspolitik. 2014. Innovation in wind power paths. - Insights from Denmark and Germany. Deutsches Institut für Entwicklungspolitik.

DNV GL. 2015. Cost Reduction Monitoring Framework – Summary Report (Qualitative Track). DNV GL.

EC Harris. 2012. Offshore Wind Cost Reduction Pathways Study: Supply chain work stream. The Crown Estate.

EC JRC. 2014. 2014 Status Report wind. EC JRC.

EC JRC. 2016. Technological Evolution of onshore wind turbines - A market-based analysis. EC JRC.

IEA (BVG Associates contributed to design and review of study).2016.Forecasting Wind Energy Costs and cost Drivers.IEA.

ORE Catapult. 2016. Cost Reduction Monitoring Framework Qualitative Summary Report.ORE Catapult.

Prognos & Fichtner. 2013. Cost Reduction Potentials of Offshore Wind Power in Germany.Stiftung OWE.

PwC, DNV GL/Ecofys. 2015. Cost reduction options for offshore wind in the Netherlands FID 2010-2020 .TKI Wind op Zee.

Roland Berger. 2013. Offshore wind Toward 2020. Roland Berger.

TP Wind / European Technology Platform.Various outputs. Wind Energy.

DISTANCE TO SHORE AND VISUAL IMPACTS

Department of Defense, Department of the Navy, Nautical Almanac Office. 2017. The Air Almanac 2017. Government Printing Office. Washington, D.C.

Ecology and Environment, 2017. Wind Farm Obstruction Lighting 2017.

- FAA (Federal Aviation Administration). 2017. Code of Federal Regulations, Aeronautics and Space Definitions and Abbreviations, Title 14, Subchapter A, Part 1.1.
- NCDC (National Climatic Data Center). 2015. Federal Climate Complex Data Documentation for Integrated Surface Data. Asheville, NC.
- NCDC (National Climatic Data Center). 2017. Interactive Map. Available at: http://gis.ncdc.noaa.gov/map/ viewer/#app=cdo&cfg=cdo&theme=hourly&layers=1 (Accessed August, 2017).
- NOAA (National Oceanic and Atmospheric Administration), Department of Defense, Federal Aviation Administration, and United States Navy. 1998. Automated Surface Observing System (ASOS) User's Guide. March.
- NOAA (National Oceanic and Atmospheric Administration), National Centers for Environmental Information. 2017. Automated Surface Observing System (ASOS). Available at: https://www.ncdc.noaa.gov/data-access/land-basedstation-data/land-based-datasets/ automated-surface-observing-system-asos (Accessed August, 2017).

_____. 2017. Meteorological Versus Astronomical Seasons. Available at: https://www.ncdc.noaa.gov/news/meteorologicalversusastronomical-seasons (Accessed August, 2017).

- URS Group, Inc. and Truescape. 2015. Renewable Energy Viewshed Analysis and Visualization Simulation for the New York Outer Continental Shelf Call Area: Compendium Report. Prepared for U.S. Department of the Interior, Bureau of Ocean Energy Management.
- The United States Naval Observatory (USNO), Astronomical Applications Department, 2017 http://aa.usno.navy.mil/faq/docs/RST_defs. php. Accessed 8/28/2017

ENVIRONMENTAL SENSITIVITY MAPPING

- Bergström, L., L. Kautsky, T. Malm, R. Rosenberg, M. Wahlberg, N.A. Capetillo, and D. Wilhelmsson. 2014. Effects of offshore wind farms on marine wildlife a generalized impact assessment. Environmental Research Letters. 9: 034012.
- BOEM Office of Renewable Energy Programs. 2013. Commercial Wind Lease Issuance and Site Assessment Activities on the Atlantic Outer Continental Shelf Offshore Rhode Island and Massachusetts. Revised Environmental Assessment. OCS EIS/EA BOEM 2013-1131.

. 2016a. Commercial Wind Lease Issuance and Site Assessment Activities on the Atlantic Outer Continental Shelf Offshore New York. Environmental Assessment. OCS EIS/EA BOEM 2016-042.

_____. 2016b. Guidelines for Information Requirements for a Renewable Energy Site Assessment Plan (SAP).

. 2017a. "High-Resolution Geophysical Surveys" presented at the Best Management Practices Workshop for Atlantic Offshore Wind Facilities and Marine Protected Species held March 7-9, 2017 at NOAA Fisheries in Silver Spring, MD.

_____. 2017b. "Identifying Effects to Protected Species (Continued)" presented at the Best Management Practices Workshop for Atlantic Offshore Wind Facilities and Marine Protected Species held March 7-9, 2017 at NOAA Fisheries in Silver Spring, MD.

. 2017c. "Vessel Traffic" presented at the Best Management Practices Workshop for Atlantic Offshore Wind Facilities and Marine Protected Species held March 7-9, 2017 at NOAA Fisheries in Silver Spring, MD.

_____. 2017d. "Pile Driving" presented at the Best Management Practices Workshop for Atlantic Offshore Wind Facilities and Marine Protected Species held March 7-9, 2017 at NOAA Fisheries in Silver Spring, MD.

- Clarke, D.G., and D.H. Wilbur. 2000. Assessment of potential impacts of dredging operations due to sediment resuspension. DOER Technical Notes Collection. U.S. Army Engineer Research and Development Center, Vicksburg, Mississippi.
- Crocker, S.E. and F.D. Fratantonio. 2016. Characteristics of Sounds Emitted During High-Resolution Marine Geophysical Surveys. Naval Undersea Warfare Center, Division Newport, United States.
- Cook, A.S.C.P., E.M. Humphreys, E.A. Masden, and N.H.K. Burton. 2014. The avoidance rates of collision between birds and offshore turbines. British Trust for Ornithology Research Report No. 656. Scottish Marine and Freshwater Science 5(16).
- Crocker, S.E. and F.D. Fratantonio. 2016. Characteristics of Sounds Emitted During High-Resolution Marine Geophysical Surveys. Naval Undersea Warfare Center, Division Newport, United States.
- Culloch, R.M., P. Aderwald, A. Brandecker, D. Haberlin, B. McGovern, R. Pinfield, F. Visser, M. Jessopp, and M. Cronin. 2016. Effect of construction-related activities and vessel traffic on marine mammals. Marine Ecology Progress Series 549: 231-424.
- Curtice, C., J. Cleary, E. Shumchenia, and P.N. Halpin. 2016. Marine-life Data and Analysis Team (MDAT) technical report on the methods and development of marine-life data to support regional ocean planning and management. Prepared on behalf of the Marine-life Data Analysis Team (MDAT). Accessed at: http://seamap.env.duke.edu/models/MDAT/MDAT-Technical-Reportv1_1.pdf.
- Daan, R., M. Mulder, and M.J.N. Bergman. 2009. Impact of windfarm OWEZ on the local macrobenthos community. Report OWEZ_R_261_T1_20091216.
- Dähne, M., A. Gilles, K. Lucke, V. Peschko, S. Adler, K. Krugel, J. Sundermeyer, and U. Siebert. 2013. Effect of pile-driving on harbor porpoises (Phocoena phocoena) at first offshore wind farm in Germany. Environmental Research Letters 8:025002.
- de Smith, M.J., Goodchild, M.F., and Longley, P.A. 2015. Geospatial Analysis, A Comprehensive Guide to Principles, Techniques and Software Tools. Fifth Edition. The Winchelsea Press, Winchelsea, U.K.
- Desholm, M. and J. Kahlert. 2005. Avian collision risk at an offshore wind farm. Biology letters 1(3):296-298.
- Dierschke, V., R.W. Furness, and S. Garthe. 2016. Seabirds and offshore wind farms in European waters: Avoidance and attraction. Biological Conservation 202:59-68.
- Drewitt, A.L., and R.H. Langston. 2006. Assessing the impacts of wind farms on birds. Ibis 148(s1):29-42.
- Edren, S., S. Andersen, J. Teilmann, J. Carstensen, P. Harders, R. Dietz, and L. Miller. 2010. The effect of a large Danish Offshore wind farm on harbor and gray seal haul-out behavior. Marine Mammal Science 26:614-634.
- English, P.A., T.I. Mason, J.T. Backstrom, B.J. Tibbles, A.A. Mackay, M.J. Smith, and T. Mitchell. 2017. Improving Efficiencies of National Environmental Policy Act Documentation for Offshore Wind Facilities Case Studies Report. U.S. Department of the Interior, Bureau of Ocean Energy Management, Office of Renewable Energy Programs, Herndon. OCS Study BOEM 2017 - 026. 217pp.
- ESRI. 2017. Understanding overlay analysis. ArcMap 10.3. Help, ArcGIS for Desktop. Available at: http://desktop.arcgis.com/en/ arcmap/10.3/tools/spatial-analyst-toolbox/understanding-overlay-analysis.htm. Accessed August 21, 2017.

- European Commission. 2016. MaRVN- Environmental Impacts of Noise, Vibrations and Electromagnetic Emissions from Marine Renewable Energy. European Union, Final study report RTD- KI-NA-27-738-EN-N.
- Fogarty, M. and C. Perretti. 2016. Distribution and biomass data for fish species along the U.S. east coast from about Cape Hatteras north to Canadian waters, created by the Northeast Fisheries Science Center for the Northeast Regional Ocean Council. Accessed from: http://www.northeastoceandata.org/data-explorer/?fish.
- Gill, A.B., Y. Huang, I. Gloyne-Philips, J. Metcalf, V. Quayle, J. Spencer, and V. Wearmouth. 2009. COWRIE 2.0 Electromagnetic Fields (EMF) Phase 2: EMF-sensitive fish response to EM emissions from sub-sea electricity cable of the type use by the offshore renewable energy industry. Commissioned by CORIE Ltd (project reference COWRIE-EMF-1-06).
- Gill, A.B. 2005. Offshore renewable energy: ecological implications of generating electricity in the coastal zone. Journal of Applied Ecology 42.4(2005):605-615.
- Hammar L., S. Andersson, and R. Rosenberg. 2008. Adapting offshore wind power foundations to local environment. Swedish Environmental Protection Agency. Report 6367:87.
- Heery, E.C., M.J. Bishop, L.P. Critchley, A.B. Bugnot, L. Airoldi, M. Mayer-Pinto, E.V. Sheehan, R.A. Coleman, L.H.L. Loke, E.L. Johnston, V. Komyakova, R.L. Morris, E.M.A. Strain, L.A. Naylor, and K.A. Dafforn. 2017. Identifying the consequences of ocean sprawl for sedimentary habitats. Journal of Experimental Marine Biology and Ecology. [In press].
- Hiscock, K., H. Tyler-Walters, and H. Jones. 2002. High Level Environmental Screening Study for Offshore Wind Farm Developments

 Marine Habitats and Species Project. Report from the Marine Biological Association to the Department of Trade and Industry
 New and Renewable Energy Programme.
- Hopkins, Lewis D. 1977. Methods for Generating Land Suitability Maps: A Comparative Evaluation. Journal of the American Institute of Planners, 43:4, 386-400, DOI: 10.1080/01944367708977903. Available at: http://dx.doi.org/10.1080/01944367708977903. Accessed August 21, 2017.
- Kavet, R., M.T. Wyman, A.P. Klimley, and Z. Vergara. 2016. Assessment of Potential Impact of Electromagnetic Fields from Undersea Cable on Migratory Fish Behavior. U.S. Department of the Interior, Bureau of Ocean Energy Management, Environmental Studies Program, Washington, D.C. OCS Study 2016-041:89. Accessed from: https://www.boem.gov/2016-041/.
- Love, M.S., M.M. Nishimoto, S. Clark, and A.S. Bull. 2016. Renewable Energy in situ Power Cable Observation. U.S. Department of the Interior, Bureau of Ocean Energy Management, Pacific OCS Region, Camarillo, CA. OCS Study 2016-008. 86 pp. Accessed from: https://www.boem.gov/2016-008/.
- MacDonald, Joseph A. 2006. A Decision-Support Model of Land Suitability Analysis for the Ohio Lake Erie Balanced Growth Program. EcoCity Cleveland, Cleveland, OH.
- Marine Management Organization (MMO). 2013. Evaluation of the current state of knowledge on potential cumulative effects from offshore wind farms (OWF) to inform marine planning and marine licensing. Prepared by Centre for Environment, Fisheries and Aquaculture Science and PMSS. MMO Project No. 1009.
- McCann, J. 2010. Rhode Island Ocean Special Area Management Plan. University of Rhode Island Coastal Resources Center/Rhode Island Sea Grant College Program.
- Minerals Management Service (MMS). 2007. Final Programmatic Environmental Impact Statement for Alternative Energy Development and Production and Alternate Use Facilities on the Outer Continental Shelf. Chapters 3 and 5. Materials Management Service Environmental Impact Statement MMS-2007-046. October 2007.
 - . 2009. Cape Wind Energy Project. Final Environmental Impact Statement. MMS EIS-EA OCS Publication No.2008-040.
- New Jersey State Department of Environmental Protection (NJSDEP). 2010. Ocean/Wind Power Ecological Baseline Studies. Volume I: Overview, Summary, and Application.
- New York State Department of State (NYSDOS). 2013. New York Department of State Offshore Atlantic Ocean Study.
- National Oceanic and Atmospheric Administration (NOAA). 2016. Technical Guidance for Assessing the Effects of Anthropogenic Sound on Marine Mammal Hearing: Underwater Acoustic Thresholds for Onset of Permanent and Temporary Threshold Shifts. NOAA Technical Memorandum NMFS-OPR-55. July 2016.
- NOAA Office for Coastal Management (OCM). 2014. Deep sea Corals (Marine Cadastre). Available at ftp://ftp.coast.noaa.gov/pub/MSP/ DeepSeaCorals.zip. Accessed August 21, 2017.
- Normandeau Associates Inc., Exponent Inc., T. Tricas, and A. Gill. 2011. Effects of EMFs from Undersea Power Cables on Elasmobranchs and Other Marine Species. U.S. Department of the Interior, Bureau of Ocean Energy Management, Regulation, and Enforcement, Pacific OCS Region, Camarillo, CA. OCS Study BOEMRE 2011-09.

- New York State Energy Research and Development Authority (NYSERDA). 2015. Advancing the Environmentally Responsible Development of Offshore Wind Energy in New York State: A Regulatory Review and Stakeholder Perceptions. Final Report. Prepared by Biodiversity Research Institute. NYSERDA Report 15-16, NYSERDA Contract 29516.
- Palmquist, K. and N. Gard. 2017. Ecological Effects of Offshore Wind Development. Accessed from: http://www.exponent.com/~/ media/news-events-alerts/alerts/2017/06/ecological-effect-of-offshore-wind-development/ecological-effects-of-offshore-winddevelopment.pdf.
- Roberts J.J., B.D. Best, L. Mannocci, E. Fujioka, P.N. Halpin, D.L. Palka, L.P. Garrison, K.D. Mullin, T.V.N. Cole, C.B. Khan, W.A. McLellan, D.A. Pabst, and G.G. Lockhart. 2016. Habitat-based cetacean density models for the U.S. Atlantic and Gulf of Mexico. Scientific Reports 6:22615. doi:10.1038/srep22615. Accessed from: http://www.nature.com/articles/srep22615.
- Ronconi, R.A., K.A. Allard, and P.D. Taylor. 2014. Bird interactions with offshore oil and gas platforms: Review of impacts and monitoring techniques.
- Small, R., B. Brost, M. Hotten, M. Castellote, and J. Mondragon. 2017. Potential for spatial displacement of Cook Inlet beluga whales by anthropogenic noise in critical habitat. Endangered Species Research 32: 43-57.
- Southall, B., A. Bowles, W. Ellison, J. Finnerman, R. Gentry, C. Greene, Jr., D. Katsak, D. Ketten, J. Miller, P. Nachtigall, W. Richardson, J. Thomas, and P. Tyack. 2007. Marine Mammal Noise Exposure Criteria: Initial Scientific Recommendations. Aquatic Mammals 33(4):411-509.
- The Nature Conservancy (TNC) and National Oceanic and Atmospheric Administration (NOAA). 2015. EFH Overlay for multiple species. Accessed from: http://portal.midatlanticocean.org/static/data_manager/metadata/html/efh_overlay_update.htm.
- U.S. Department of Energy and U.S. Department of the Interior. 2016. National Offshore Wind Strategy. Accessed from: https://www. boem.gov/National-Offshore-Wind-Strategy/
- Walsh, H.J., and V.G. Guida. 2017. Spring occurrence of fish and macro-invertebrate assemblages near designated wind energy areas on the northeast U.S. continental shelf. Fisheries Bulletin 115:437-450.

FISHERIES

- Andersson, M.H. 2011. Offshore wind farms ecological effects of noise and habitat alteration on fish. Department of Zoology, Stockholm University, Doctoral Dissertation.
- Andersson, M.H., and M.C. Öhman. 2010. Fish and sessile assemblages associated with wind-turbine constructions in the Baltic Sea. Marine and Freshwater Research 61:642–650.
- Andersson, M.H., B. Berggren, D. Wilhelmsson, and M.C. Öhman. 2009. Epibenthic colonization of concrete and steel pilings in a cold-temperate embayment: a field experiment. Helgoland Marine Research 63:249–260.
- Animal Diversity Web. 2014. Mytilus edulis. Accessed June 21, 2017 from: http://animaldiversity.org/accounts/Mytilus_edulis/.

Atlantic States Marine Fisheries Commission (ASMFC). 2010. Atlantic Croaker 2010 Benchmark Stock Assessment. Accessed August 8, 2017 from: http://www.asmfc.org/uploads/file//5282798aatlanticCroaker2010BenchmarkStockAssessment.pdf.

_____. 2015. American Lobster Benchmark Stock Assessment and peer Review Report. Accessed July 25, 2017from: http://www. asmfc.org/uploads/file//55d61d73AmLobsterStockAssmt_PeerReviewReport_Aug2015_red2.pdf

_____. 2016. 2016 Atlantic Striped Bass Stock Assessment Update. Memorandum. Accessed August 8, 2017 from: http://www.asmfc. org/uploads/file/581ba8f5AtlStripedBassTC_Report2016AssmtUpdate_Oct2016.pdf.

_____. 2017. 2016 Annual Report of the Atlantic States Marine Fisheries Commission. Accessed July 25, 2017 from: https://www. asmfc.org/files/pub/2016AnnualReport.pdf.

- _____. 2017. About Us. Accessed July 20, 2017 from: http://www.asmfc.org/about-us/program-overview.
- ______. 2017a. Shad & River Herring. Accessed June 1, 2017 from: http://www.asmfc.org/species/shad-river-herring.
- ______. 2017b. American Eel. Accessed June 1, 2017 from: http://www.asmfc.org/species/american-eel.
- Bain, M., K. Arend, N. Haley, S. Hayes, J. Knight, S. Nack, D. Peterson, and M. Walsh. 1998. Sturgeon of the Hudson River. May 1998. Accessed June 21, 2017 from: https://www.greateratlantic.fisheries.noaa.gov/protected/atlsturgeon/references/bain_et_al_1998. pdf.
- Bass, A.H., and F. Ladich. 2008. Vocal Acoustic communication: From neurons to behavior. Fish bioacoustics. Webb, J.F., R.R. Fay, and A.N. Popper (eds.). Springer-Verlag, New York. pp. 253-278.

- Becerra-Muñoz S., L. Harold, and J.R. Schramm. 2007. On the influence of substrate morphology and surface area on phytofauna. Hydrobiologia 575:117-128.
- Bedore C.N., S.M. Kajiura. 2013. Bioelectric fields of marine organisms: voltage and frequency contributions to detectability by electroreceptive predators. Physiological and Biochemical Zoology: PBZ 86:298-311:doi 10.1086/669973.
- Bergstrom, L., F. Sundqvist, and U. Bergstrom. 2013. Effects of an offshore windfarm on temporal and spatial patterns in the demersal fish community. Marine Ecology Progress Series 485:199–210.
- Bergstrom, L., L. Kautsky, T. Malm, R. Rosenberg, M. Wahlberg, N. Åstrand Capetillo, and D. Wilhelmsson. 2014. Effects of offshore windfarms on marine wildlife—a generalized impact assessment. Environmental Research Letters 9:034012.
- Betke, K., M. Schultz-von Glahn, and R. Matuschek. 2004. Underwater noise emissions from offshore wind turbines. Proceedings of the CFA/DAGA 2004, Strasbourg. Accessed August 14, 2017 from: http://www.conforg.fr/cfadaga2004/master_cd/cd1/articles/000516.pdf.
- Bigelow, H.B., and W.C. Schroeder. 1953. Fishes of the Gulf of Maine. Fisheries Bulletin 53:557.
- Blanchard, J.L., S. Jennings, R. Holmes, J. Harle, G. Merino, J. I. Allen, J. Holt, N.K. Dulvy, and M. Barange. 2012. Potential consequences of climate change for primary production and fish production in large marine ecosystems. Philosophical Transactions of the Royal Society B 367:2979-2989.
- Brander, K.M. 2007. Global fish production and climate change. PNAS 104(50):19709-19714.
- Brodin, Y., and M.H. Andersson. 2009. The marine splash midge Telmatogon japonicus (Diptera; Chironomidae) extreme and alien? Biological Invasions 11:1311-1317.
- Brostrom, G. 2008. On the influence of large wind farms on the upper ocean circulation. Journal of Marine Systems 74(1-2):585-591.
- Buckley, R., and G. Hueckel. 1985. Biological processes and ecological development on an artificial reef in Puget Sound, Washington. Bulletin of Marine Science 37:50-69.
- Buehler, P.E., R. Oestman, J. Reyff, K. Pommerenck, and B. Mitchell. 2015. Technical Guidance for Assessment and Mitigation of the Hydroacoustic Effects of Pile Driving on Fish. November 2015. California Department of Transportation, Division of Environmental Analysis. CTHWANP-RT-15-306.01.01. Accessed July 3, 2017 from: http://www.dot.ca.gov/hq/env/bio/fisheries_bioacoustics.htm.
- Bureau of Ocean Energy Management (BOEM). 2013. Guidelines for Submission of Spatial Data for Atlantic Offshore Renewable Energy Development Site Characterization Surveys. Accessed August 3, 2017 from: https://www.boem.gov/uploadedFiles/BOEM/ Renewable_Energy_Program/Regulatory_Information/Spatial_Data_Guidelines.pdf.

_____. 2014. Fishing Frequently Asked Questions (FAQ) Related to Wind Energy on the Outer Continental Shelf (OCS). U.S. Department of the Interior, Office of Renewable Energy Programs.

_____. 2015. Guidelines for Providing Information on Fisheries Social and Economic Conditions for Renewable Energy Development on the Atlantic Outer Continental Shelf Pursuant to 30 CFR Part 585. Accessed July 27, 2017 from: https://www.boem.gov/Socialand-Economic-Conditions-Fishery-Communication-Guidelines/.

_____. 2017. Intergovernmental task force meetings. Accessed August 11, 2017 from: https://www.boem.gov/Renewable-Energy-State-Activities/.

. 2017a. Endangered Atlantic Sturgeon Habitat Use in Mid-Atlantic Wind Energy Area. Accessed August 16, 2017 from: https:// www.boem.gov/Endangered-Atlantic-Sturgeon-Habitat-Use-in-Mid-A-Wind-Energy-Areas/.

. 2017a. Understanding and Mitigating the Effects of Marine Renewable Energy Technologies on the Coastal and Marine Environment in the Pacific OCS Region (PC-14-05). Accessed August 15, 2017 from: https://www.boem.gov/pc-14-05/.

_____. 2017b. Atlantic Fish Telemetry: Monitoring Endangered Atlantic Sturgeon and Commercial Finfish Habitat Use Offshore New York. Accessed August 16, 2017 from: https://www.boem.gov/Atlantic-Fish-Telemetry-Monitoring/.

. 2017b. Potential Impacts of Submarine Power Cables on Crab Harvest (PC-14-02). Available Online: Accessed August 15, 2017 from: https://www.boem.gov/pc-14-02/.

2017c. Occurrence of Commercially Important and Endangered Fishes in Delaware Wind Energy Area using Acoustic Telemetry. Accessed August 16, 2017 from: https://www.boem.gov/Occurrence-of-Commercially-Important-Endangered-Fishes-in-Delaware-Wind-Energy-Area-using-Acoustic-Telemetry/.

_____. 2017c. Regional Importance of OCS Oil and Gas Platforms as Rockfish Nurseries (PC-10-01). Available Online: Accessed August 15, 2017 from: https://www.boem.gov/pc-10-01/.

_____. n.d.(a). Previously Identified Offshore Wind Development Concerns. Accessed July 26, 2017 from: https://www.boem.gov/ uploadedFiles/Fishing%20Concerns.pdf. . n.d.(b). Possible Best Management Practices and Mitigation Measures to Reduce Conflicts Between Fishing and Wind Industries. Accessed July 26, 2017 from: https://www.boem.gov/uploadedFiles/Fishing%20BMPs.pdf.

- Cape Wind Energy Project. 2009. Final Environmental Impact Statement. U.S. Department of the Interior Minerals Management Service.
- Carlton, J.T., and R. Mann, 1996. Transfers and worldwide distributions. As cited in: Kennedy, V.S., R.I.E. Newell, and A.F. Eble (eds). The Eastern Oyster, Crassostrea virginica. MD Sea Grant Publication. pp. 691-706.
- Celestino, M., L. Barry, J. Pyle, and G. Hinks. 2011. NJ Fisheries Surveys: Signals from our Research. New Jersey Marine Digest. Accessed August 9, 2017 from: http://www.state.nj.us/dep/fgw/pdf/2014/digmar6-11.pdf.
- Chang, S. 1990. Seasonal distribution patterns of commercial landings of 45 species off the northeastern United States during 1977-88. NOAA Technical Memorandum NMFS-F/NEC-78:130.
- Chesapeake Bay Program. 2012a. Hard Clam. Accessed June 22, 2017 from: http://www.chesapeakebay.net/fieldguide/critter/hard_clam.

. 2012b. Soft Shell Clam. Accessed June 22, 2017 from: http://www.chesapeakebay.net/fieldguide/critter/soft_shell_clam.

- Claisse, J.T., D.J. Pondella, C.M. Williams, L.A. Zahn, and J.P. Williams. 2015. Final Technical Report, Current ability to assess impacts of electromagnetic fields associated with marine and hydrokinetic technologies on marine fishes in Hawaii. DE-EE0006390.0000, OCS Study BOEM 2015-042.
- Clark, S.H. 1998. Status of Fishery Resources off the Northeastern United States for 1998. NOAA Technical Memorandum NMFS-NE-115.
- Clarke, D.G., and D.H. Wilbur. 2000. Assessment of potential impacts of dredging operations due to sediment resuspension. DOER Technical Notes Collection. U.S. Army Engineer Research and Development Center, Vicksburg, Mississippi.
- Collette, B.B., and G. Klein-MacPhee. 2002. Fishes of the Gulf of Maine. Smithsonian Institution Press. Washington. 748 p.
- Commonwealth of Massachusetts. 2017. Species Profiles Striped Bass. Accessed June 1, 2017 from: http://www.mass.gov/eea/ agencies/dfg/dmf/recreational-fishing/species-profiles-striped-bass.html.
- Connell, S.D. 2001. Urban structures as marine habitats: an experimental comparison of the composition and abundance of subtidal epibliota among pilings, pontoons and rocky reefs. Marine Environmental Research 52:115-125.
- Copping, A., L. Hanna, J. Whiting, S. Geerlofs, M. Grear, K. Blake, A. Coffey, M. Massaua, J. Brown-Saracino, and H. Battey. 2013. Environmental Effects of Marine Energy Development around the World: Annex IV Final Report. Report prepared by Pacific Northwest National Laboratory (PNNL) for Ocean Energy Systems (OES). Accessed August 14, 2017 from: http://tethys.pnnl.gov/ publications/environmental-effects-marine-energy-development-around-world-annex-iv-final-report.
- Copping, A., N. Sather, L. Hanna, J. Whiting, G. Zydlewski, G. Staines, A. Gill, I. Hutchison, A. O'Hagan, T. Simas, J. Bald, C. Sparling, J. Wood, and E. Masden. 2016. Annex IV 2016 State of the Science Report: Environmental Effects of Marine Renewable Energy Development Around the World.
- Curtice, C., J. Cleary, E. Shumchenia, and P.N. Halpin. 2016. Marine-life Data and Analysis Team (MDAT) technical report on the methods and development of marine-life data to support regional ocean planning and management. Accessed August 7, 2017 from: http://seamap.env.duke.edu/models/MDAT/MDAT-Technical-Report-v1_1.pdf.
- Daan, R., M. Mulder, and M. J. N. Bergman. 2009. Impact of windfarm OWEZ on the local macrobenthos community. Report OWEZ_R_261_T1_20091216.
- Dean, W.D. 2007. Wind Turbine Mechanical Vibrations: Potential Environmental Threat. Accessed August 9, 2017 from: https://docs. wind-watch.org/Dixie-Dean-2008_Soil-vibration.pdf.
- Deepwater Wind. 2012. Block Island Wind Farm and Block Island Transmission System Environmental Report / Construction and Operations Plan. September 2012. Accessed from: http://dwwind.com/wp-content/uploads/2014/07/Environmental-Report.pdf.
- Derraik, J.G.B. 2002. The pollution of the marine environment by plastic debris: a review. Marine Pollution Bulletin 44:842–852.
- Dill, L.W.F., and A.H.G. Fraser. 1996. The worm returns: hiding behavior of a tube-dwelling marine polychaete, Serpula vermicularis. Behavioral Ecology 8:186-193.
- Doney, S.C., V.J. Fabry, R.A. Feely, and J.A. Kleypas. 2009. Ocean acidification: the other CO2 problems. Annual Review of Marine Science 1:169-92.
- Dong Energy, Vattenfall, Danish Energy Authority, The Danish Forest and Nature Agency 2006. Danish offshore wind key environmental issues. ISBN:87-7844-625-0.

- Dunlop, E.S., S.M. Reid, and M. Murrant. 2016. Limited influence of a wind power project submarine cable on a Laurentian Great Lakes fish community. Journal of Applied Ichthyology 32:18031.
- Dunton, K.J. 2014. Population Dynamics of Juvenile Atlantic Sturgeon, Acipenser oxyrinchus, within the Northwest Atlantic Ocean. Doctoral dissertation. May 2014. Stony Brook University, Stony Brook, NY.
- Dunton, K.J., A. Jordaan, D.O. Conover, K.A. McKown, L.A. Bonacci, and M.G. Frisk. 2015. Marine Distribution and Habitat Use of Atlantic Sturgeon in New York Lead to Fisheries Interactions and Bycatch. Marine and Coastal Fisheries 7:18-32.
- Durif, C.M.F., H.I. Browman, J.B. Phillips, A.B. Skiftesvik, L.A. Vollestad, and H.H. Stockhausen. 2014. Magnetic compass orientation in the European Eel. PLoS ONE 8:7.
- Ecological Research and Development Group. 2009. Habitat Considerations. Accessed June 22, 2017 accessed: http://www. horseshoecrab.org/nh/habitat.html.
- Ecology and Environment, Inc. (E & E). 2009. Summer 2009 Offshore Environmental Sampling Report for the Rockaway Delivery Lateral Project Queens, New York. Prepared for Transcontinental Gas Pipe Line Company, LLC. September 2009.

_____. 2011. Fall 2010 Offshore Environmental Sampling Report for the Rockaway Delivery Lateral Project – Queens, New York. Prepared for Transcontinental Gas Pipe Line Company, LLC. November 2011.

______. 2014. Development of Mitigation Measures to Address Potential Use Conflicts between Commercial Wind Energy Lessees/ Grantees and Commercial Fishermen on the Atlantic Outer Continental Shelf Report on Best Management Practices and Mitigation Measures. A final report for the United States Department of the Interior, Bureau of Ocean Energy Management, Office of Renewal Energy Programs, Herndon, VA. OCS Study BOEM 2014-654. 98 p.

_____. 2016. First Year Post-Construction Benthic Sampling and Hydrographic Monitoring Survey – Rockaway Delivery Lateral. March 2016.

- Electric Power Research Institute. 2013. EPRI Workshop on EMF and Aquatic Life. Palo Alto, California. Accessed from: http://tethys. pnnl.gov/publications/epri-workshop-emf-and-aquatic-life.
- Elliot, J., K. Smith, D.R. Gallien, and A. Khan. 2017. Observing Cable Laying and Particle Settlement During the Construction of the Block Island Wind Farm. Final Report to the U.S. Department of the Interior, Bureau of Ocean Energy Management, Office of Renewable Energy Programs. OCS Study BOEM 2017-027. 225 pp.
- Elliott, M., and C.J. Wilson. 2009. The Habitat-creation potential of offshore wind farms. Wind Energy 12:203-212.
- Emeana, C.J., T.J. Hughes, J.K. Dix, T.M. Gernon, T.J. Henstock, C.E.L. Thompson, and J.A. Pilgrim. 2016. The thermal regime around buried submarine high voltage cables.
- Enger, P.S. 1981. Frequency Discrimination in Teleosts Central or Peripheral. Hearing and Sound Communication in Fishes, pp 243-255. Tavolga, W.N. and A.N. Popper (eds.). New York: Springer-Verlag.
- ESS Group, Inc. 2016. The identification of port modifications and the environmental and socioeconomic consequences. U.S. Department of the Interior, Bureau of Ocean Energy Management, Washington, DC. OCS Study BOEM 2016-034. 99 pp.
- European Commission. 2016. MaRVN- Environmental Impacts of Noise, Vibrations and Electromagnetic Emissions from Marine Renewable Energy. European Union, Final study report RTD- KI-NA-27-738-EN-N.
- Fay, C.W., R.J. Neves, and G.B. Pardue. 1983. Species Profiles: Life histories and environmental requirements of coastal fishes and invertebrates (Mid-Atlantic). FWC/OBS-82/11.9.25 pp.
- Fay, R.R., and A.N. Popper. 2002. Evolution of hearing in vertebrates: the inner ears and processing. Hear Res 149: 1-10.
- Feeley, R.A., C.L. Sabine, K. Lee, W. Berelson, J. Kleypas, V.J. Fabry, and F.J. Millero. 2004. Impact of Anthropogenic CO2 on the CaCO3 System in the Oceans. Science 305(5682):362-366.
- Feist, B.E., J.J. Anderson, and R. Miyamoto. 1992. Potential Impacts of Pile Driving on Juvenile Pink (Oncorhynchus gorbuscha) and Chum (O. keta) Salmon Behavior and Distribution. Seattle, Washington: Fisheries Research Institute, School of Fisheries, and Applied Physics Laboratory, University of Washington.
- FishBase. 2017. FishBase [web application]. Accessed August 14, 2017 from: http://www.fishbase.org/.
- Fishing Liaison with Offshore Wind and Wet Renewables Group (FLOWW). 2014. Best Practice Guidance for Offshore Renewables Developments: Recommendations for Fisheries Liaison. Accessed August 11, 2017 from: https://www.thecrownestate.co.uk/ media/5693/floww-best-practice-guidance-for-offshore-renewables-developments-recommendations-for-fisheries-liaison.pdf.

_____. 2015. Best Practice Guidance for Offshore Renewables Developments: Recommendations for Fisheries Disruption Settlements and Community Funds. Accessed July 26, 2017 from: https://www.thecrownestate.co.uk/media/501902/floww-best-practice-guidance-disruption-settlements-and-community-funds.pdf.

- Fogarty, M., and C. Perretti. 2016. Distribution and biomass data for fish species along the U.S. east coast from about Cape Hatteras north to Canadian waters, created by the Northeast Fisheries Science Center for the Northeast Regional Ocean Council. Accessed from: http://www.northeastoceandata.org/data-explorer/?fish.
- Germano, J.D., and D. Cary. 2005. Rates and effects of sedimentation in the context of dredging and dredged material placement. DOER Technical Notes Collection (ERDC TN-DOER-E19), U.S. Army Engineer Research and Development Center, Vicksburg, MS.
- Gerristen, J., and J.R. Strickler. 1977. Encounter Probabilities and Community Structure in Zooplankton: a Mathematical Model. Journal of the Fisheries Research Board of Canada 34(1):73-82.
- Gill, A.B., I. Gloyne-Phillips, K.J. Neal, J.A. Kimber. 2005. Electromagnetic fields review. The potential effects of electromagnetic fields generated by sub-sea power cables associated with offshore wind farm developments on electrically and magnetically sensitive marine organisms a review. Cranfield University; Centre for Marine and Coastal Studies, Ltd. Sea Life: Cowrie 2005:1-89.
- Gill, A.B., M. Bartlett, and F. Thomsen. 2012. Potential interactions between diadromous fishes of the U.K. conservation importance and the electromagnetic fields and subsea noise from marine renewable energy developments. Journal of Fish Biology 81:664-695.
- Glasby, T.M. 1999. Interactive eVects of shading and proximity to the sea floor on the development of subtidal epibiotic assemblages. Marine Ecology Progress Series 190: 113–124.
- ______. 2000. Surface composition and orientation interact to affect subtidal epibiota. Journal of Experimental Marine Biology and Ecology 248:177-190.
- Golani, D., and A. Diamant. 1999. Fish colonization of an artificial reef in the Gulf of Elat, northern Red Sea. Environmental Biology of Fishes 54:275-82.
- Gray, M., P.L. Stromberg, and D. Rodmell. 2016. Changes to fishing practices around the UK as a result of the development of offshore windfarms Phase 1. Marine Research Report. The Crown Estate. 121 pages. ISBN:978-1-906410-64-3.
- Grecay, P.A., and T.E. Targett. 1996. Effects of turbidity, light level and prey concentration on feeding of juvenile weakfish Cynoscion regalis. Marine Ecology Progress Series 131:11-16.
- Gregory, M.R. 2009. Environmental implications of plastic debris in marine settings entanglement, ingestion, smothering, hangerson, hitch-hiking and alien invasions. Philosophical Transactions of the Royal Society Bulletin 364:2013–2025.
- Guichard F., E. Bourget, and J. Robert. 2001. Scaling the influence of topographic heterogeneity on intertidal benthic communities: alternate trajectories mediated by hydrodynamics and shading. Marine Ecology Progress Series 217:27-41.
- Guthrie, D.M., and W.R.A. Muntz. 1993. Role of vision in fish behavior. Pitcher, T.P. (ed.). 1993. Behaviour of teleost fishes. 2nd Edition. pp 89-121. London, U.K.: Chapman and Hall.
- Hart, D.R., and A.S. Chute. 2004. Essential Fish Habitat Source Document: Sea Scallop, Placopecten magellanicus, Life History and Habitat Characteristics, Second Edition. NOAA Technical Memorandum NMFS-NE-189.
- Hastings, M., A.N. Popper, J.J. Finneran, and P.J. Lanford. 1996. Effects of underwater sound on hair cells of the inner ear and lateral line of the Oscar (Astronotus ocellatus). Journal of the Acoustical Society of America 99:2576-2603.
- Hastings, M.C., and A.N. Popper. 2005. Effects of Sound on Fish. California Department of Transportation Contract No. 43A0139.
- Hawkins, A.D., L. Roberts, and S. Cheesman. 2014. Responses of free-living coastal pelagic fish to impulsive sounds. Journal of the Acoustical Society of America 135: 3101-3116.
- Helvey, M. 2002. Are southern Californian oil and gas platforms essential fish habitat? ICES Journal of Marine Science 59:266–271.
- Hennen, D.R., R. Mann, N. Charriere, and V.A. Nordahl. 2016. Testing the performance of a hydraulic clam dredge modified to capture small animals. NOAA Technical Memorandum NMFS-NE-237. Accessed August 3, 2017 from: https://www.nefsc.noaa.gov/ publications/tm/tm237/tm237.pdf.
- Henningsson, M., S. Jonsson, J. B. Ryberg, G. Bluhm, K. Bolin, B. Boden, K. Ek, K. Hammarlund, I.L. Hannukka, C. Johansson, S. Mels, T. Mels, M. Nilsson, E. Skarback, P. Soderholm, A. Waldo, I. Winderstrom, and N. Akerman. 2013. The Effects of Wind Power on Human Interests, A Synthesis Report. The Swedish Environmental Protection Agency. ISBN 978-91-620-6545-4, ISSN 0282-7298.
- Hille Ris Lambers, R., and R. ter Hofstede. 2009. Refugium Effects of the MEP NSW Windpark on Fish: Progress Report 2007. Sea Life: Interim report demersal fish: IMARES Institute for Marine Resources & Ecosystem Studies, 2009.
- Hiscock, K., H. Tyler-Walters, and H. Jones. 2002. High Level Environmental Screening Study for Offshore Wind Farm Developments

 Marine Habitats and Species Project. Report from the Marine Biological Association to the Department of Trade and Industry
 New and Renewable Energy Programme.

- Hoffmann, E., J. Astrup, F. Larsen, and S. Munch-Petersen. 2000. Effects of marine windfarms on the distribution of fish, shellfish, and marine mammals in the Horns Rev area. ELSAMPROJEKT A/S Baggrundsrapp 24:1-42.
- Holbrook, S.J., M.J. Kingsford, R.J. Schmitt, and J.S. Stephens. 1994. Spatial and temporal patterns in assemblages of temperate reef fish. American Zoology 34:463-475.
- Hooker, B. 2014. Bureau of Ocean Energy Management Fishing and Offshore Energy Best Management Practices. Presentation. Accessed July 25, 2017 from: https://www.boem.gov/Fishing-and-Offshore-Energy-Best-Practices/.
- Huijbers, C.M., I. Nagelkerken, A.P.C. Lossbroek, I.E. Schulten, A. Siegenthaler, M.W. Holderied, and S.D. Simpson. 2012. A test of the senses: Fish select novel habitats by responding to multiple cues. Ecology 93(1):46-55.
- Iafrate, J.D., S.L. Watwood, E.A. Reyier, D.M. Scheidt, G.A. Dossot, and S.E. Crocker. 2016. Effects of Pile Driving on the Residency and Movement of Tagged Reef Fish. Accessed July 3, 2017 from: https://tethys.pnnl.gov/sites/default/files/publications/lafrate-etal-2016_0.pdf.
- ICF Incorporated, LLC. 2012. Atlantic region wind energy development: recreation and tourism economic baseline development. U.S. Department of Interior, Bureau of Ocean Energy Management, Office of Renewable Energy Programs, Herndon, VA. OCS Study BOEM 2012-085, 35 pp.
- Industrial Economics, Inc. 2012. Identification of Outer Continental Shelf renewable energy space-use conflicts and analysis of potential mitigation measures. U.S. Department of the Interior, Bureau of Ocean Energy Management, Herndon, VA. OCS Study BOEM 2012-083. 414 pp.
- Inger, R., M.J. Attrill, S. Bearhop, A.C. Broderick, W.J. Grecian, D.J. Hodgson, C. Mills, E. Sheehan, S.C. Votier, M.J. Witt, and B.J. Godley. 2009. Marine renewable energy: potential benefits to biodiversity? An urgent call for research. Journal of Applied Ecology 46:1145-1153.
- Jansson, B.O., G. Aneer, and S. Nellbring. 1985. Spatial and temporal distribution of the demersal fish fauna in a Baltic archipelago as estimated by SCUBA census. Marine Ecology Progress Series 23(1):31-43.
- Jenkins, J.B., A. Morrison, and C.L. MacKenzie, Jr. 1997. The molluscan fisheries of the Canadian Maritimes. As cited in: MacKenzie et al. (eds.)The History, Present Condition, and Future of the Molluscan Fisheries of North and Central America and Europe, Vol. 1. Atlantic and Gulf Coasts. U.S. Department of Commerce, NOAA Technical Report NMFS. pp 15-44.
- Jensen, K.R. 2010. NOBANIS Invasive Alien Species Fact Sheet Mya arenaria. Derived from: Marine Identification Key. Identification key to marine invasive species in Nordic waters – NOBANIS. Accessed June 22, 2017 from: https://www.nobanis. org/marine-identification-key/introduction-to-bivalves/.
- Johnston, Jr., S.A. 1981. Estuarine Dredge and Fill Activities: A Review of Impacts. Environmental Management 5(5):427-440.
- Kahnle, A., and K. Hattala. 2010. Hudson River American Shad An Eco-System Based Plan for Recovery. New York State Department of Environmental Conservation (NYSDEC) Hudson River Fisheries Unit.
- Karlsen, H.E. 1992. Infrasound sensitivity in the plaice (Pleuronectes platessa). Journal of Experimental Biology 171:173–187.
- Kasumyan, A.O. 2008. Sounds and sound production in fishes. Journal of Ichthyology 48(11):981–1030.
- Kavet, R., M.T. Wyman, and A.P. Klimley. 2016. Assessment of Potential Impact of Electromagnetic Fields from Undersea Cable on Migratory Fish Behavior. Accessed August 15, 2017 from: https://www.boem.gov/2016-041/.
- Kempster, R.M., I.D. McCarthy, and S.P. Collin. 2012. Phylogenetic and ecological factors influencing the number and distribution of electroreceptors in elasmobranchs. Journal of Fisheries Biology 80:2055–2088.
- Kilduff, P., J. Carmichael, and R. Latour. 2009. Guide to Fisheries Science and Stock Assessments. Atlantic States Marine Fisheries Commission. Accessed August 2, 2017 from: http://www.asmfc.org/files/Science/GuideToFisheriesScienceAndStockAssessments. pdf.
- Kimber, J., D.W. Simms, P.H. Bellamy, and A.B. Gill. 2011. The ability of a benthic elasmobranch to discriminate between biological and artificial electric fields. Marine Biology 158:1-8 doi:10.1007/s00227-010-1537-y.
- King, J. 2017. Electromagnetic Field Impacts on Elasmobranch and American Lobster Movement and Migration from Direct Current Cables. Accessed July 25, 2017 from: https://tethys.pnnl.gov/tethys-stories/electromagnetic-field-impacts-elasmobranch-andamerican-lobster-movement.
- Kirkpatrick, A.J., S. Benjamin, G.S. DePiper, T. Murphy, S. Steinback, and C. Demarest. 2017. Socio-Economic Impact of Outer Continental Shelf Wind Energy Development on Fisheries in the U.S. Atlantic. Volume I—Report Narrative. U.S Dept. of the Interior, Bureau of Ocean Energy Management, Atlantic OCS Region, Washington, D.C. OCS Study BOEM 2017-012. 150 pp. Accessed March 30, 2017 from: https://www.boem.gov/ESPIS/5/5580.pdf.

- Klags, M., S. Muyakshin, T. Soltwedel, and W. Arntz. 2002. Mechanoreception, a possible mechanism for food fall detection in deepsea scavengers. Deep Sea Research Part 1 49:143-155.
- Knott, N.A., A.J. Underwood, M.G. Chapman, and T.M. Glasby. 2004. Epibiota on vertical and horizontal surfaces on natural reefs and on artificial structures. Journal of the Marine Biological Association of the United Kingdom 84:1117-1130.
- Ladich, F., and A.A. Myrberg. 2006. Agonistic behavior and acoustic communication. As cited in: Ladich, F., Collin, S.P., Moller, P., Kapoor, B.G. (eds.). Communication in Fishes 1: 121–148.
- Langhamer, O. 2012. Artificial reef effect in relation to offshore renewable energy conversion: state of the art. The Scientific World Journal 2012(386713):8.
- Langhamer, O., and D. Wilhelmsson. 2009. Colonization of fish and crabs of wave energy foundations and the effects of manufactured holes A field experiment. Marine Environmental Research Letters 2009(68)151-157.
- Lee, W., and K.L. Yang. 2014. Using medaka embryos as a model system to study biological effects of the electromagnetic fields on development and behavior. Ecotoxicology and Environmental Safety 108:187-194 doi:10.1016/j.ecoenv.2014.06.035.
- Leonhard, S., C. Stenberg, and J. Støttrup. 2011. Effect of the Horns Rev 1 Offshore Wind Farm on Fish Communities Follow-up Seven Years after Construction. DTU Aqua Report pp. 99.
- Leppäkoski, E., and S. Olenin. 2002. Non-native species and rates of spread: lessons from the brackish Baltic Sea. Biological Invasions 2:151–163.
- Lindeboom, H.J., H.J. Kouwenhoven, M.J.N. Bergman, S. Bouma, S. Brasseur, R. Daan, R.C. Fijn, D. de Haan, S. Dirksen, R. van Hal, R. Hille Ris Lambers, R. ter Hofstede, K.L. Krijgsveld, M. Leopold, and M. Scheidat. 2011. Short-term ecological effects of an offshore windfarm in the Dutch coastal zone: a compilation. Environmental Research Letters 6(035101):1-13.
- Lindell, H. 2003. Utgrunden off-shore wind farm– Measurements of underwater noise. Ingemansson Technology AB, report 11– 00329-03012700-eng.
- Lipsky, A., S. Moura, A. Kenney, and R. Bellavance. 2016. Addressing Interactions between Fisheries and Offshore Wind Development: the Block Island Wind Farm. Accessed July 25, 2017 from: https://www.openchannels.org/sites/default/files/literature/ Addressing%20Interactions%20between%20Fisheries%20and%20Offshore%20Wind%20Development%20-%20The%20 Block%20Island%20Wind%20Farm.pdf.
- Løkkeborg, S., O.B. Humborstad, T. Jørgensen, and A.V. Soldal. 2002. Spatio-temporal variations in gillnet catch rates in the vicinity of North Sea oil platforms. ICES Journal of Marine Science 59:294-299.
- Love, M.S., J.E. Caselle, and L. Snook. 1999. Fish assemblages on mussel mounds surrounding seven oil platforms in the Santa Barbara Channel and Santa Maria Basin. Bulletin of Marine Science 65:497–513.
- Lozano-Minguez, E., A.J. Kolios, and F.P. Brennan. 2011. Multi-criteria assessment of offshore wind turbine support structures. Renewable Energy 36(1):2831-2837.
- Maar, M., K. Bolding, J.K. Petersen, J.L.S. Hansen, and K. Timmermann. 2009. Local effects of blue mussels around turbine foundations in an ecosystem model of Nysted off-shore wind farm, Denmark. Journal of Sea Research 62:159–174.
- MacKenzie, B.R., and F. Köster. 2004. Fish production and climate: sprat in the Baltic Sea. Ecology 85(3):784-794.
- MacKenzie, C.L. 1996. History of oystering in the United States and Canada, featuring North America's greatest oyster estuaries. Marine Fisheries Review 58(4):1-78.
- Mackinson, S., H. Curtis, R. Brown, K. McTaggart, N. Taylor, S. Neville, and S. Rogers. 2006. A report on the perceptions of the fishing industry into the potential socio-economic impacts of offshore wind energy developments on their work patterns and income. Science Series Technical Report. Cefas Lowestoft 133:99pp.
- Maguire, J.J., N. Cadigan, M. Cryer, J.H Volstad, and B. Wise. 2015. Summary Report of the Review of Sea Scallop Survey Methodologies and their Integration for Stock Assessment and Fishery Management. Prepared for NOAA Northeast Fisheries Science Center. Accessed July 25, 2017 from: https://www.nefsc.noaa.gov/saw/scallop-2015/pdfs/scallop-surveys-reviewsummary-report-april-9.pdf.
- Maniscalco, J. 2017. Personal Communication, Email, to Lyndie Hice-Dunton, Ecology and Environment, Inc. from J. Maniscalco, Bureau Chief of Marine Fisheries. New York State Department of Environmental Conservation, East Setauket, NY.
- Marine Biodiversity. n.d. Thorny skate (Amblyraja radiate). Accessed June 22, 2017 from: http://www.marinebiodiversity.ca/ skatesandrays/SKATES%20and%20RAYS%20(profiles)/thorny%20skate.htm.

- Matlock, G.C., W.R. Nelson, R.S. Jones, A.W. Green, T.J. Cody, E. Gutherz, and J. Doerzbacher. 1991. Comparison of two techniques for estimating tilefish, yellowedge grouper and other deepwater fish populations. Fisheries Bulletin 89:91-99.
- McCann, J. 2012. Developing Environmental Protocols and Modeling Tools to Support Ocean Renewable Energy and Stewardship. Created for the National Oceanographic Partnership Program (NOPP), Project # M10PC00097, September 2012. Accessed from: http://www.data.boem.gov/PI/PDFImages/ESPIS/5/5208.pdf.

McCauley, R.D., J. Fewtrell, and A.N. Popper. 2003. High intensity anthropogenic sound damages fish ears. The Journal of the Acoustical Society of America 113:638-642.

Meißner, K. 2006. Impacts of submarine cables on the marine environment – a literature review.

Mid-Atlantic Fisheries Management Council (MAFMC). 2014. Offshore wind best management practices workshop. Accessed August 9, 2017 from: https://www.boem.gov/MAFMC-Offshore-Wind-Workshop/.

____. 2015. A Summary of State & Regional Fishery-Independent Bottom Trawl Surveys Rhode Island to Cape Hatteras, North Carolina. Northeast Trawl Advisory Panel Meeting Material. Accessed August 9, 2017 from: https://static1.squarespace.com/static/511cdc7fe4b00307a2628ac6/t/566ee0fc69492ec626caac36/1450107132974/State+Trawl+Surveys_Rl+to+NC_Dec15.pdf.

Mid-Atlantic Regional Council on the Ocean (MARCO) Mid-Atlantic Ocean Data Portal. n.d.(a). Commercial Fishing-VTR. Accessed August 14, 2017 from: http://portal.midatlanticocean.org/static/data_manager/metadata/html/CASMetadata.html.

_____. n.d.(b). Marine Planner. Accessed August 14, 2017 from: http://portal.midatlanticocean.org.

_____. n.d.(c). Human Use Data Synthesis- Data Presence Summary. Accessed August 14, 2017 from: http://portal.midatlanticocean. org/static/data_manager/metadata/html/HUDS_Summary_Data_Presence.html.

_____. n.d.(d). Fishing- NY, Atlantic Ocean (Recreational_Fishing_NYSDOS). Accessed August 14, 2017 from: http://opdgig.dos. ny.gov/geoportal/catalog/search/resource/detailsnoheader.page?uuid={3B5083DA-2060-4F5D-8416-201A0A2B962B}.

_____. n.d.(e). NJDEP Sport Ocean Fishing Grounds. Accessed August 14, 2017 from: http://portal.midatlanticocean.org/static/data_ manager/metadata/html/NJ_sportfishing.htm.

- Mikkelsen, L., K.N. Mouritsen, K. Dahl, J. Teilmann, and J. Tougaard. 2013. Re-established stony reef attracts harbour porpoises Phocoena. Marine Ecology Progress Series 481:239-48.
- Minerals Management Service (MMS). 2009. Cape Wind Energy Project. Final Environmental Impact Statement. OCS Publication No. 2008-040.
- Monteclaro, H.M., K. Anraku, and T. Matsuoka. 2010. Response properties of crayfish antennules to hydrodynamic stimuli: functional differences in the lateral and medial flagella. Journal of Experimental Biology 213:3683-3691.
- Moreau S., C. Péroni, K.A. Pitt, R.M. Connolly, S.Y. Lee, and T. Meziane. 2008. Opportunistic predation by small fish on epibiota of jetty pilings in urban waterways. Journal of Fisheries Biology 72:205-217.
- Morgan II, R.P., S.B. Block, N.I. Ulanowicz, and C. Buys. 1978. Genetic variation in the soft-shelled clam, Mya arenaria. Estuaries 1(4):255-258.
- Moura, S., A. Lipsky, and M. Morse. 2015. Options for Cooperation between Commercial Fishing and Offshore Wind Energy Industries: a review of relevant Tools and Best Practices. Accessed July 25, 2017 from: https://www.openchannels.org/sites/default/ files/literature/Options%20for%20Cooperation%20between%20Commercial%20Fishing%20and%20Offshore%20Wind%20 Energy%20Industries%20-%20A%20Review%20of%20Relevant%20Tools%20and%20Best%20Practices.pdf.
- Mueller-Blenkle, C., P.K. McGregor, A.B. Gill, M.H. Andersson, J. Metcalfe, V. Bendall, P. Sigray, D.T. Wood, and F. Thomsen. 2010. Effects of pile-driving noise on the behaviour of marine fish. COWRIE Ref: Fish 06-08, Technical Report 31st March 2010.
- Musial, W., and B. Ram. 2010. Large-scale offshore wind energy for the United States: assessment of opportunities and barriers. National Renewable Energy Laboratory.
- National Marine Fisheries Service (NMFS) Northeast Regional Office. 2010. 2010 Northeast Region Vessel Permit Data. Last revised: 2012. Accessed August 14, 2017 from: https://www.greateratlantic.fisheries.noaa.gov/permits/data/2010/.
- National Marine Fisheries Service (NMFS). 2015a. Total Landings by Species: All Species. Accessed August 8, 2017 from: https://www.st.nmfs.noaa.gov/commercial-fisheries/commercial-landings/annual-landings/index.

_____. 2015b. 2015 Commercial Fishery Landings by Port Ranked by Dollars. Accessed August 7, 2017 from: https://www.st.nmfs. noaa.gov/pls/webpls/MF_LPORT_YEARD.RESULTS.

_____. 2015c. Marine Recreational Information Program National Query. Accessed August 8, 2017 from: https://www.st.nmfs.noaa. gov/SASStoredProcess/do?

National Oceanic and Atmospheric Administration (NOAA) Fisheries Service. 1999. Essential Fish Habitat Source Document: Fishery-Independent Surveys, Data Sources, and Methods. NOAA Technical Memorandum NMFS-NE-122. Accessed July 25, 2017 from: https://www.nefsc.noaa.gov/publications/tm/tm122/tm122.pdf.

_____. 2007a. Status Review of the Eastern Oyster (Crassostrea virginica), Report to the National Marine Fisheries Service, Northeast Regional Office, February 16, 2007. Accessed June 22, 2017 from: http://www.nmfs.noaa.gov/pr/species/Status%20 Reviews/eastern_oyster_sr_2007.pdf.

_____. 2007b. Species of Concern, Rainbow smelt. Accessed June 22, 2017 from: http://www.nmfs.noaa.gov/pr/pdfs/species/ rainbowsmelt_detailed.pdf.

_____. 2009a. River herring (Alewife & Blueback herring) Alosa pseudoharengus and A. aestivalis. Accessed June 1, 2017 from: http://www.nmfs.noaa.gov/pr/pdfs/species/riverherring_detailed.pdf.

_____. 2009b. Species of Concern, Atlantic wolfish. Accessed June 22, 2017 from: http://www.nmfs.noaa.gov/pr/pdfs/species/ atlanticwolffish_detailed.pdf.

_____. 2009c. Status Review of Atlantic Wolfish (Anarhichas lupus). Accessed June 22, 2017 from: https://www.greateratlantic. fisheries.noaa.gov/prot_res/CandidateSpeciesProgram/093009WolffishBRTDoc_FINAL.pdf.

. 2015a. Endangered and Threatened Species; Determination on the Designation of Critical Habitat for Three Scalloped Hammerhead Shark Distinct Population Segments. Federal Register 80(221):150904820-5820-01. Accessed August 14, 2017 from: https://www.gpo.gov/fdsys/pkg/FR-2015-11-17/pdf/2015-29262.pdf.

. 2015a. 2016-2018 Atlantic Herring Research Set Aside. Announcement of Federal Funding Opportunity. Accessed August 4, 2017 from: https://www.nefsc.noaa.gov/coopresearch/pdfs/NOAA-NMFS-NEFSC-2016-2004548-FFO-Published-Report.pdf.

_____. 2015b. Cusk (Brosme brosme). Accessed June 21, 2017 from: http://www.fisheries.noaa.gov/pr/species/fish/cusk.html.

______. 2015b. 2016 Monkfish Research Set Aside Federal Funding Opportunity. Announcement of Federal Funding Opportunity. Accessed August 4, 2017 from: https://www.nefsc.noaa.gov/coopresearch/pdfs/noaa-nmfs-nefsc-2016-2004598-ffo-report-published.pdf.

. 2016. 2017/2018 Seas Scallop Research Set-Aside. Announcement of Federal Funding Opportunity. Accessed July 25, 2017 from: https://www.nefsc.noaa.gov/coopresearch/pdfs/noaa-nmfs-nefsc-2017-2004963-ffo-report-published.pdf.

_____. 2016a. Porbeagle shark (Lamna nasus). Accessed June 21, 2017 from: http://www.fisheries.noaa.gov/pr/species/fish/ porbeagle-shark.html.

_____. 2016b. Atlantic Sturgeon (Acipenser oxyrinchus oxyrinchus). Accessed June 21, 2017 from: http://www.fisheries.noaa.gov/pr/ species/fish/atlantic-sturgeon.html.

_____. 2016c. Oceanic Whitetip Shark (Carcharhinus longimanus). Accessed June 21, 2017 from: http://www.fisheries.noaa.gov/pr/ species/fish/oceanic-whitetip-shark.html.

_____. 2016d. National Marine Fisheries Service Northeast Regional Office Habitat Conservation Division Strategic Plan 2013-2016, Revised January 7, 2015 / May 2, 2016. Accessed May 22, 2017 from: https://www.greateratlantic.fisheries.noaa.gov/habitat/garfohcdstrategicplan.pdf.

_____. 2017. Greater Atlantic Region Vessel Trip Report (VTR) Reporting Instructions. Accessed August 14, 2017 from: https://www. greateratlantic.fisheries.noaa.gov/aps/evtr/vtr_inst.pdf.

. 2017a. EFH Mapper Tool. Accessed August 18, 2017 from: http://www.habitat.noaa.gov/protection/efh/efhmapper/.

_____. 2017b. Endangered and Threatened Marine Species under NMFS' Jurisdiction. Accessed May 26, 2017 from: http://www. nmfs.noaa.gov/pr/species/esa/listed.htm.

_____. 2017c. Candidate and Proposed Species Under the Endangered Species Act (ESA). Accessed May 26, 2017 from: http:// www.nmfs.noaa.gov/pr/species/esa/candidate.htm.

_____. 2017d. Striped Bass. Accessed June 1, 2017 from: https://chesapeakebay.noaa.gov/fish-facts/striped-bass.

. 2017e. Endangered and Threatened Wildlife and Plants; Notice of 12-Month Finding on a Petition to List Thorny Skate as Threatened or Endangered Under the Endangered Species Act (ESA). Docket No. 150901797-7177-02. Accessed June 22, 2017 from: https://s3.amazonaws.com/public-inspection.federalregister.gov/2017-03644.pdf.

_____.n.d.(a). NOAA Trust Resources Excerpt from Federal Register Notice seeking partnerships. Accessed June 1, 2017 from: http:// www.gulfmex.org/wp-content/uploads/2011/08/NOAATrustResources.pdf. _____. n.d.(a). Vessel Monitoring System Program. Accessed August 14, 2017 from: http://www.nmfs.noaa.gov/ole/about/our_ programs/vessel_monitoring.html.

______. n.d.(b). Golden Tilefish. Accessed June 1, 2017 from: https://www.greateratlantic.fisheries.noaa.gov/sustainable/species/ tilefish/index.html.

____. n.d.(b). Vessel Reporting. Accessed August 14, 2017 from: https://www.greateratlantic.fisheries.noaa.gov/aps/evtr/index.html.

_____. n.d.(c). Atlantic Deep-Sea Red Crab. Accessed June 22, 2017 from: https://www.greateratlantic.fisheries.noaa.gov/ sustainable/species/redcrab/.

______. n.d.(c). Northeast Fisheries Observer Program (NEFOP). Accessed August 14, 2017 from: https://www.nefsc.noaa.gov/fsb/ program/NEFOP_Fact_Sheet.pdf.

______. n.d.(d). American Lobster. Accessed June 22, 2017 from: https://www.greateratlantic.fisheries.noaa.gov/sustainable/species/ lobster/.

_____. n.d.(e). Species of Concern in the Greater Atlantic Region. Accessed June 22, 2017 from: https://www.greateratlantic. fisheries.noaa.gov/protected/pcp/soc/.

National Oceanic and Atmospheric Administration (NOAA) Greater Atlantic Fisheries Office (GARFO). n.d.(a). Guide to Essential Fish Habitat Designations in the Northeastern United States. Accessed May 26, 2017 from: https://www.greateratlantic.fisheries.noaa.gov/hcd/index2a.htm.

______. n.d.(b). Essential Fish Habitat Designations for New England Skate Complex. Accessed May 26, 2017 from: https://www.greateratlantic.fisheries.noaa.gov/hcd/skateefhmaps.htm.

______. n.d.(c). Cusk. Accessed June 21, 2017 from: https://www.greateratlantic.fisheries.noaa.gov/protected/pcp/soc/cusk.html.

_____. n.d.(d). Atlantic Sea Scallop. Accessed June 21, 2017 from: https://www.greateratlantic.fisheries.noaa.gov/sustainable/species/ scallop/.

_____. n.d.(e). Essential Fish Habitat Description Atlantic sea scallops (Placopecten magellanicus). Accessed June 21, 2017 from: https://www.greateratlantic.fisheries.noaa.gov/hcd/scallops.pdf.

______. n.d.(f). Thorny Skate. Accessed June 22, 2017 from: https://www.greateratlantic.fisheries.noaa.gov/protected/pcp/soc/thorny_skate.html.

National Oceanic and Atmospheric Administration (NOAA) Northeast Fisheries Science Center (NEFSC). 1988. An evaluation of the bottom trawl survey program of the Northeast Fisheries Center. NOAA Tech. Memo. NMFS-F/NEC-52. Accessed August 2, 2017 from: https://www.nefsc.noaa.gov/publications/tm/pdfs/tmfnec52.pdf.

_____. 2006. 42nd Northeast Regional Stock Assessment Workshop (42nd SAW) Assessment Report. U.S. Department of Commerce, Northeast Fisheries Science Center. Reference Document 06-01. Woods Hole, MA. Accessed August 8, 2017 from: https://www.nefsc.noaa.gov/publications/crd/crd0601/crd0601.pdf.

_____. 2007. 44th Northeast Regional Stock Assessment Workshop (44th SAW) Assessment Report. U.S. Department of Commerce, Northeast Fisheries Science Center. Reference Document 07-03. Woods Hole, MA. Accessed August 8, 2017 from: https://www.nefsc. noaa.gov/publications/crd/crd0703/crd0703.pdf.

_____. 2010. 50th Northeast Regional Stock Assessment Workshop (50th SAW) Assessment Report. U.S. Department of Commerce, Northeast Fisheries Science Center. Reference Document 10-09. Woods Hole, MA. Accessed August 8, 2017 from: https://www.nefsc. noaa.gov/publications/crd/crd1009/crd1009.pdf.

_____. 2011a. 51st Northeast Regional Stock Assessment Workshop (51st SAW) Assessment Summary Report. 2nd Edition. U.S. Department of Commerce, Northeast Fisheries Science Center. Reference Document 11-01. Woods Hole, MA. Accessed August 8, 2017 from: https://www.nefsc.noaa.gov/publications/crd/1101/crd1101.pdf.

_____. 2011b. 52nd Northeast Regional Stock Assessment Workshop (52nd SAW) Assessment Summary Report. 2nd Edition. U.S. Department of Commerce, Northeast Fisheries Science Center. Reference Document 11-11. Woods Hole, MA. Accessed August 8, 2017 from: https://www.nefsc.noaa.gov/publications/crd/crd1111/crd1111.pdf.

_____. 2012a. 54th Northeast Regional Stock Assessment Workshop (54th SAW) Assessment Summary Report. U.S. Department of Commerce, Northeast Fisheries Science Center. Reference Document 12-14. Woods Hole, MA. Accessed August 8, 2017 from: https://www.nefsc.noaa.gov/publications/crd/crd1214/crd1214.pdf.

_____. 2012b. Why NEFSC Conducts Surveys. Last Revised: April 9, 2012. Accessed August 4, 2017 from: https://www.nefsc.noaa. gov/femad/ecosurvey/mainpage/why_surveys.htm.

_____. 2013a. 57th Northeast Regional Stock Assessment Workshop (57th SAW) Assessment Summary Report. U.S. Department of Commerce, Northeast Fisheries Science Center. Reference Document 13-14. Woods Hole, MA. Accessed August 8, 2017 from: https://www.nefsc.noaa.gov/publications/crd/crd1314/crd1314.pdf.

_____. 2013b. 56th Northeast Regional Stock Assessment Workshop (56th SAW) Assessment Summary Report. U.S. Department of Commerce, Northeast Fisheries Science Center. Reference Document 13-04. Woods Hole, MA Accessed August 8, 2017 from: https://www.nefsc.noaa.gov/publications/crd/crd1304/crd1304.pdf.

_____. 2013c. 55th Northeast Regional Stock Assessment Workshop (55th SAW) Assessment Summary Report. U.S. Department of Commerce, Northeast Fisheries Science Center. Reference Document 13-01. Woods Hole, MA. Accessed August 8, 2017 from: https://www.nefsc.noaa.gov/saw/5aw55/crd1301.pdf.

_____. 2014a. 58th Northeast Regional Stock Assessment Workshop (58th SAW) Assessment Summary Report. U.S. Department of Commerce, Northeast Fisheries Science Center. Reference Document 14-03. Woods Hole, MA. Accessed August 8, 2017 from: https://www.nefsc.noaa.gov/publications/crd1403/crd1403.pdf.

_____. 2014b. 59th Northeast Regional Stock Assessment Workshop (59th SAW) Assessment Summary Report. U.S. Department of Commerce, Northeast Fisheries Science Center. Reference Document 14-07. Woods Hole, MA. Accessed August 2, 2017 from: https://www.nefsc.noaa.gov/publications/crd/crd1407/crd1407.pdf.

_____. 2015. 60th Northeast Regional Stock Assessment Workshop (60th SAW) Assessment Summary Report. U.S. Department of Commerce, Northeast Fisheries Science Center. Reference Document 15-07. Woods Hole, MA. Accessed August 8, 2017 from: https://www.nefsc.noaa.gov/publications/crd/crd1507/crd1507.pdf.

_____. 2016a. Resource Survey Report Sea Scallop Survey. Woods Hole, MA. Accessed July 25, 2017 from: https://www.nefsc.noaa.gov/esb/mainpage/rsr/scallop/scallop_2016/large_file.pdf.

_____. 2017a. Resource Survey Report Bottom Trawl Survey. Spring Bottom Trawl Survey. Woods Hole, MA. Accessed July 25, 2017 from: https://www.nefsc.noaa.gov/esb/mainpage/rsr/sbts/sbts_2017/large_file.pdf.

_____. 2017b. 61st Northeast Regional Stock Assessment Workshop (63rd SAW) Assessment Summary Report. U.S. Department of Commerce, Northeast Fisheries Science Center. Reference Document 17-05. Woods Hole, MA. Accessed August 2, 2017 from: https://www.nefsc.noaa.gov/publications/crd/crd1613/crd1613.pdf.

_____. 2017c. 62nd Northeast Regional Stock Assessment Workshop (62nd SAW) Assessment Summary Report. U.S. Department of Commerce, Northeast Fisheries Science Center. Reference Document 17-01. Woods Hole, MA. Accessed August 8, 2017 from: https://www.nefsc.noaa.gov/publications/crd/rcd1701/crd1701.pdf.

_____. 2017d. 63rd Northeast Regional Stock Assessment Workshop (63rd SAW) Assessment Summary Report. U.S. Department of Commerce, Northeast Fisheries Science Center. Reference Document 17-09. Woods Hole, MA. Accessed August 2, 2017 from: https://www.nefsc.noaa.gov/publications/crd/rcd1709/crd1709.pdf.

_____. 2017e. Cruise Results NOAA Research Vessel Henry Bigelow Cruise No. HB 17-01 Winter Northeast Ecosystem Monitoring Survey. Access on August 2, 2017 from: https://www.nefsc.noaa.gov/HydroAtlas/2017/FEB_ECOMON_HB1701/CRUISE_ REPORT_2017001HB.pdf.

_____. 2017f. Narragansett Lab: Ecosystem Monitoring Group. Last revised: March 22, 2017. Accessed August 2, 2017 from: https://www.nefsc.noaa.gov/nefsc/Narragansett/ecosystem.html.

_____. 2017g. Research Set-Aside Program – Frequently Asked Questions. Last revised: January 11, 2017. Accessed August 3, 2017 from: https://www.nefsc.noaa.gov/coopresearch/rsa_faq.html.

_____. 2017h. Research Set-Aside Programs. Last revised: June 2, 2017. Accessed July 25, 2017 from: https://www.nefsc.noaa.gov/ coopresearch/rsa_program.html.

National Oceanic and Atmospheric Administration (NOAA) Office for Coastal Management. 2013. Coastal State Snapshots. Last revised: 2013. Accessed August 22, 2016 from: https://coast.noaa.gov/quickreport/#/ENOW/ENOW/00000/2013,2012,2011,2010,2 009,2008,2007,2006,2005.

National Oceanic and Atmospheric Administration (NOAA) Office of General Counsel. 1997. A Guide to the Sustainable Fisheries Act: Public Law 104-297. February 1997. Accessed August 7, 2017 from: http://www.nmfs.noaa.gov/sfa/sfaguide/102.htm.

National Wildlife Federation (NWF). 2017a. Horseshoe Crab. Accessed June 22, 2017 from: https://www.nwf.org/Wildlife/Wildlife-Library/Invertebrates/Horseshoe-Crab.aspx.

_. 2017b. Blue Crab. Accessed June 22, 2017 from: https://www.nwf.org/Wildlife/Wildlife-Library/Invertebrates/Blue-Crab.aspx.

- Navigant Consulting, Inc. 2013. U.S. Offshore Wind Manufacturing and Supply Chain Development. U.S. Department of Energy, Burlington, MA.
- Nedwell, J., J. Langworthy, and D. Howell. 2003. Assessment of sub-sea acoustic noise and vibration from offshore wind turbines and its impact on marine wildlife; initial measurements of underwater noise during construction of offshore windfarms, and comparison with background noise. COWRIE Report Number 544 R 0424.
- Neira, F.J. 2005. Summer and winter plankton fish assemblages around offshore oil and gas platforms in south-eastern Australia Estuarine, Coastal and Shelf Science 63: 589–604.
- New England Fishery Management Council (NEMFC). 2017. About NEFMC. Accessed July 20, 2017 from: http://www.nefmc.org/about.
- New Jersey Department of Environmental Protection (NJDEP). 1978. State of New Jersey Coastal Management Program, Bay and Ocean Shore Segment. Draft Environmental Impact Statement.
- New Jersey Division of Fish and Wildlife (NJDFW). 2015. Marine Fisheries Council. Accessed July 20, 2017 from: http://www.state.nj.us/ dep/fgw/marcncl.htm.
- New Jersey Seagrant Consortium. n.d.(a). American shad and Alewife, Alosa sapidissima and Alosa pseudoharengus. Accessed June 1, 2017 from: http://njseagrant.org/wp-content/uploads/2014/03/shad-alewife.pdf.
- ______. n.d.(c). Blue Mussels (Mytilus edulis). Accessed June 21, 2017 from: http://njseagrant.org/wp-content/uploads/2014/03/bluemussels.pdf.
- New York Energy Policy Institute (NYEPI). 2014. Offshore wind energy and potential economic impacts in Long Island. Accessed August 6, 2017 from: http://www.aertc.org/docs/SBU%20OSW%20Eco%20Dev%20Final%2011-25.pdf.
- New York State (NYS) Office of the Governor. 2016. Governor Cuomo announces establishment of clean energy standard that mandates 50 percent renewables by 2030. Press release. Accessed August 7, 2017 from: https://www.governor.ny.gov/news/governor-cuomo-announces-establishment-clean-energy-standard-mandates-50-percent-renewables.
- New York State Department of Environmental Conservation (NYSDEC). 2013. 2012 Atlantic Ocean Surfclam Population Assessment. April 2013. Division of Fish, Wildlife and Marine Resources. Bureau of Marine Fisheries. East Setauket, New York.

_____. 2017. New York Ocean Action Plan 2017-2027. Accessed August 7, 2017 from: http://www.dec.ny.gov/docs/fish_marine_pdf/ nyoceanactionplan.pdf. Updated January 23, 2017.

___. n.d. Marine Resources Councils and Boards. Accessed July 20, 2017 from: http://www.dec.ny.gov/about/568.html.

- New York State Department of State (NYSDOS). 1982. New York state coastal management program and final environmental impact statement.
- New York State Energy Research and Development Authority (NYSERDA). 2015. Advancing the Environmentally Responsible Development of Offshore Wind Energy in New York State: A Regulatory Review and Stakeholder Perceptions. Prepared by Biodiversity Research Institute, Portland, ME. 228 pp.
- Normandeau Associates, Inc. 2012. Effects of Noise on Fish, Fisheries, and Invertebrates in the U.S. Atlantic and Arctic from Energy Industry Sound-Generating Activities. A Workshop Report for the U.S. Department of the Interior, Bureau of Ocean Energy Management. Contract # M11PC00031. Accessed July 3, 2017 from: https://www.boem.gov/ESPIS/5/5361.pdf.
 - _____. 2016. Digital Aerial Baseline Survey of Marine Wildlife in Support of Offshore Wind Energy, Summer 2016 Taxonomic Analysis Summary Report.
 - _____. n.d. ReMOTe, Remote Marine and Offshore Technology, NYSERDA. Accessed August 12, 2017 from: https://remote. normandeau.com/nys_overview.php.
- Normandeau Associates, Inc. and APEM, Inc. 2016. Digital aerial baseline survey of marine wildlife in support of offshore wind energy summer 2016 taxonomic analysis summary report. Prepared for New York State Energy Research and Development Authority. Accessed August 12, 2017 from: https://remote.normandeau.com/docs/NYSERDA%20Summer%202016_Taxonomic%20 Analysis%20Summary%20Report_final%20Updated.pdf.

_____. 2017. Digital aerial baseline survey of marine wildlife in support of offshore wind energy fall 2016 taxonomic analysis summary report. Prepared for New York State Energy Research and Development Authority. Accessed August 12, 2017 from: https://remote.normandeau.com/docs/NYSERDA%20Fall%202016_Taxonomic%20Analysis%20Summary%20Report.pdf.

Normandeau Associates, Inc., Exponent, T. Tricas, and A. Gill. 2011. Effects of EMFs from Undersea Power Cables on Elasmobranchs and Other Marine Species. U.S. Department of the Interior, Bureau of Ocean Energy Management, Regulation, and Enforcement, Pacific OCS Region, Camarillo, CA. OCS Study BOEMRE 2011-09.

- Nye, J.A., J.S. Link, J.A. Hare, and W.J. Overholtz. 2009. Changing spatial distribution of fish stocks in relation to climate and population size on the Northeast United States continental shelf. Marine Ecology Progress Series 393:111-129
- Online Lawyer Source. 2017. Jones Act Vessels. Accessed August 7, 2017 from: http://www.onlinelawyersource.com/jones-act/vessels.
- Oviatt, C.A. 2004. The changing ecology of temperate coastal waters during a warming trend. Estuaries 27(6):895-904.
- Page, L.M., H. Espinosa-Perez, L.T. Findley, C.R. Gilbert, R.N. Lea, N.E. Mandrak, R.L. Mayden, and J.S. Nelson. 2013. Common and Scientific Names of Fishes from the United States, Canada, and Mexico. 7th Edition, Part 1.
- Pearson, W.H., J.R. Skalski, and C.I. Malme. 1992. Effects of sound from a geophysical survey device on behavior of captive rockfish (Sebaste spp.). Canadian Journal of Fisheries and Aquatic Sciences 49:1343-1356.
- Petersen, J.K., T. Malm. 2006. Offshore windmill farms: threats to or possibilities for the marine environment. Ambio 35:75–80.
- Petruny-Parker, M., A. Malek, M. Long, D. Spencer, F. Mattera, E. Hasbrouck, J. Scotti, K. Gerbino, and J. Wilson. 2015. Identifying Information Needs and Approaches for Assessing Potential Impacts of Offshore Wind Farm Development on Fisheries Resources in the Northeast Region. US Dept. of the Interior, Bureau of Ocean Energy Management, Office of Renewable Energy Programs, Herndon, VA. OCS Study BOEM 2015-037. 79 pp.
- Picciulin, M., L. Sebastianutto, A. Codarin, A. Farina, and E.A. Ferrero. 2010. In situ behavioural responses to boat noise exposure of Gobius cruentatus (Gmelin, 1789; fam. Gobiidae) and Chromis chromis (Linnaeus, 1758; fam. Pomacentridae) living in a Marine Protected Area. Journal of Experimental Marine Biology and Ecology 386:125-132.
- Pomeroy, R., and F. Douvere. 2008. The engagement of stakeholders in the marine spatial planning process. Marine Policy. 32. p. 816-822.
- Popper, A.N., and R.R. Fay. 1993. Sound detection and processing by fish: critical review and major research questions. Brain Behavioral Evolution 41:14-38.
- Popper, A.N., M. Salmon, and K. Horch. 2001. Acoustic detection and communication by decapod crustaceans. Journal of Comparative Physiology 187:83-89.
- Putman, N.F., E.S. Jenkins, C.G.J. Michielsens, and D.L.G. Noakes. 2014a. Geomagnetic imprinting predicts spatio-temporal variation in homing migration of pink and sockeye salmon. Journal of the Royal Society Interface 11:10.
- Putman, N.F., M.M. Scanlan, E.J. Billman, J.P. O'Neil, R.B. Couture, T.P. Quinn, K.J. Lohmann, D.L.G. Noakes. 2014b. An inherited magnetic map guides ocean navigation in juvenile Pacific salmon. Current Biology 24:446–450.
- Qvarfordt, S., H. Kautsky, and T. Malm. 2006. Development of fouling communities on vertical structures in the Baltic Sea. Estuarine, Coastal, and Shelf Science 67:618-628.
- Rago, P.J., and K.A. Sosebee. 2010. Biological Reference Points for Spiny Dogfish. Northeast Fisheries Science Center. Reference Document 10-06. Accessed August 8, 2017 from: http://www.asmfc.org/uploads/file/nmfs_DogfishBiologicalRefPts2010.pdf.
- Raoux, A., S. Tecchio, J.P. Pezy, G. Lassalle, S. Degraer, D. Wilhelmsson, M. Cachera, B. Ernade, C. Le Guen, M. Haraldsson, K. Grangere, F. Le Loc'h, J.C. Dauvin, and N. Niquil. 2017. Benthic and fish aggregation inside an offshore wind farm: Which effects on the trophic web functioning? Ecological Indicators 72:33-46.
- Rasmussen, E., and R.W. Heard. 1995. Observations on extant populations of the softshell clam, Mya arenaria Linné, 1758 (Bivalvia: Myidae), from Georgia (USA) estuarine habitats. Gulf Research Reports 9:85-96.
- Reilly, K., A.M. O'Hagan, and G. Dalton. 2016. Developing benefit schemes and financial compensation measures for fishermen impacted by marine renewable energy projects. Energy Policy 97:161-170.
- Relini, G., N. Zamboni, F. Tixi, and G. Torchia. 1994. Patterns of sessile macrobenthos community development on an artificial reef in the Gulf of Genoa (northwestern Mediterranean). Bulletin of Marine Science 55(2-3):745-771.
- Reubens, J.T., S. Degraer, and M. Vincx. 2011. Aggregation and feeding behaviour of pouting (Trisopterus luscus) at wind turbines in the Belgian part of the North Sea. Fisheries Research Letters 108:223–227.
- Reubens, J.T., U. Braeckman, J. Vanaverbeke, C. Van Colen, S. Degraer and M. Vincx. 2013. Aggregation at windmill artificial reefs: CPUE of Atlantic cod (Gadus morhua) and pouting (Trisopterus luscus) at different habitats in the Belgian part of the North Sea Fisheries Research 139:28-34.
- Rhode Island Department of Environmental Management (RIDEM). 2016. Rhode Island stakeholder concerns regarding the New York Wind Energy Area. Prepared by the RIDEM Division of Fish and Wildlife, Marine Fisheries Section.
- Rhode Island Ocean Special Area Management Plan (RI Ocean SAMP). 2010. Ocean SAMP. Volume 1 Chapter 8 Section 850.
- Rieser, A., D.R. Christie, J.J. Kalo, and R.G. Hildreth. 2013. Ocean and coastal law: cases and materials. St. Paul, MN: West.

- Roberts, D.A. 2012. Causes and ecological effects of re-suspended contaminated sediments (RCS) in marine environments. Environment International 40:230-243.
- Roberts, L., and M. Elliott. 2017. Good or bad vibrations? Impacts of anthropogenic vibration on the marine epibenthos. Science of the Total Environment 595:255-268.
- Roberts, L., and T. Breithaupt. 2015. Sensitivity of crustaceans to substrate borne vibration. Accessed July 17, 2017 from: https://www. researchgate.net/profile/Thomas_Breithaupt/publication/284888462_Sensitivity_of_Crustaceans_to_Substrate-Borne_Vibration/ links/5671a57708aecc73dc0947f9.pdf.
- Roberts, L., H.R. Harding, I. Voellmy, R. Bruintjes, S.D. Simpson, A.B. Radford, T. Breithaupt, and M. Elliott. 2017. Exposure of benthic invertebrates to sediment vibration: from laboratory experiments to outdoor simulated pile-driving. Proceedings of Meetings on Acoustics 27.
- Roberts, L., S. Cheesman, T. Breithaupt, and M. Elliott. 2015. Sensitivity of the mussel Mytilus edulis to substrate-borne vibration in relation to anthropogenically generated noise. Marine Ecological Progress Series 538:185-195.

_____. 2016. Sensitivity of Pagurus bernhardus (L.) to substrate-born vibration and anthropogenic noise. Journal of Experimental Marine Biology and Ecology 474:185-194.

- Rutgers University. 2017. Regional data ocean adapt. Accessed August 7, 2017 from: http://oceanadapt.rutgers.edu/regional_data/ northeast-us-fall/american-lobster/.
- Scotti, J., J. Stent, and K. Gerbino. n.d. New York Commercial Fisherman Ocean Use Mapping: Final Report. Cornell Cooperative Extension Marine Program. Accessed August 7, 2017 from: https://docs.dos.ny.gov/communitieswaterfronts/ocean_docs/Cornell_ Report_NYS_Commercial_Fishing.pdf. Updated April 2, 2013.
- Shmookler, R. 2015. Vessel monitoring systems (VMS) commercial fishing density; northeast and mid-Atlantic regions. Prepared for: Northeast Regional Ocean Council (NROC); Northeast ocean data. Accessed August 14, 2017 from: http://www.northeastoceandata.org/files/metadata/Themes/CommercialFishing/VMSCommercialFishingDensity.pdf.
- Sigray, P., and M.H. Andersson. 2011. Particle motion measured at an operational wind turbine in relation to hearing sensitivity in fish. The Journal of the Acoustical Society of America 130(2011):200 doi:http://dx.doi.org/10.1121/1.3596464.
- Simpson, S.D., A.N. Radford, S.L. Nedelec, M.C.O. Ferrari, D.P. Chivers, M.I. McCormick, and M.G. Meekan. 2015. Anthropogenic noise increases fish mortality by predation. Nature Communications 7:10544 doi:10.1038.
- Small, R., B. Brost, M. Hotten, M. Castellote, and J. Mondragon. 2017. Potential for spatial displacement of Cook Inlet beluga whales by anthropogenic noise in critical habitat. Endangered Species Research 32:43-57.
- Smithsonian Marine Station at Fort Pierce. 2017. Indian River Lagoon Species Inventory. Accessed June 22, 2017 from: https://www.sms.si.edu/IRLSpec/Mercen_mercen.htm.
- Steimle, F.W., and P.A. Shaheen. 1999. Tautog (Tautoga onitis) Life History and Habitat Requirements. NOAA Technical Memorandum NMFS-NE-118. Accessed June 1, 2017 from: https://www.nefsc.noaa.gov/publications/tm/tm118/tm118.pdf.
- Steimle, F.W., C.A. Zetlin, P.L. Berrien, D.L. Johnson, and S. Chang. 1999. Essential Fish Habitat Source Document: Tilefish, Lopholatilus chamaeleonticeps, Life History and Habitat Characteristics. NOAA Technical Memorandum NMFS-NE-152.
- Stenberg, C., M. Deurs, J.G. Stottrup, H. Mosegaard, T. Grome, G.E. Dinesen, A. Christensen, H. Jensen, M. Kaspersen, C.W. Berg, S.B. Leohard, H. Skov, J. Pedersen, C.B. Hvidt, M. Klaustrup, S.B. Leonhard, C. Stenberg, and J.G. Stottrup. 2011. Effects of the Horns Rev 1 Offshore Wind Farm on Fish Communities. Follow-up Seven Years after Construction. Charlottenlund: DTU Aqua. Institute for Akvatiske Ressourcer. DTU Aqua Report; No. 246-2011.
- Study Fleet and National Oceanic and Atmospheric Administration (NOAA) Fisheries. n.d. Commercial Fishery Species Guide. A Photo Guide to Commercially Encountered Marine Fishes of the Northwest Atlantic. Accessed August 14, 2017 from: https://www.nefsc. noaa.gov/read/popdy/studyfleet/reference.html.
- Svane, I., and Petersen, J. K. 2001. On the problems of epibioses, fouling and artificial reefs, a review. Marine Ecology 22: 169-188.
- Svinkin, M. 2004. Minimizing construction vibration effects. Practical Periodical on Structural Design and Construction 9:108-115.
- Tanski, J., H. Bokunieqicz, and C. Shlenk. 2014. Dredging Windows Workshop Summary. Accessed January 25, 2017 from: http://www.seagrant.sunysb.edu/cprocesses/pdfs/DredgingReport.pdf Accessed 1/15/2017.
- Tasker, M.L. (ed.). 2008. The effect of climate change on the distribution and abundance of marine species in the OSPAR Maritime Area. ICES Cooperative Research Report No. 293. 45 pp.

- Tasker, M.L., M. Amundin, M. Andre, A. Hawkins, W. Lang, T. Merck, A. Scholik-Schlomer, J. Teilmann, F. Thomsen, S. Werner, and M. Zakharia. 2010. Marine strategy framework directive, Task Group 11 Report Underwater noise and other forms of energy April 2010, EUR:24341 EN:2010.
- Tetra Tech, Inc. 2010. Port and Infrastructure Analysis for Offshore Wind Energy Development. Prepared for Massachusetts Clean Energy Center. Accessed August 2, 2017 from: http://files.masscec.com/research/OffshoreWindPortInfrastructureAnalysis.pdf.
- The International Union for Conservation of Nature and Natural Resources (IUCN). 2017. Homarus americanus. Accessed June 22, 2017 from: http://www.iucnredlist.org/details/170009/0.
- Thomsen, F., K. Ludemann, R. Kafemann, and W. Piper. 2006. Effects of off shore wind farm noise on marine mammals and fish. Accessed July 3, 2017 from: http://users.ece.utexas.edu/~ling/2A_EU3.pdf.
- U.S. Army Corps of Engineers (USACE). 2014a. Deepwater Wind Block Island Environmental Assessment and Statement of Findings for Above Numbered Permit Application. Application Numbers: NAE-2009-789 and NAE-2012-2724. Accessed August 14, 2017 from: http://www.nae.usace.army.mil/Portals/74/docs/Topics/DeepwaterWind/EA17Sep2014.pdf.
 - _. 2014b. Finding of No Significant Impact, Block Island Wind Farm and Block Island Transmission System.
- U.S. Department of Energy (DOE) and U.S. Department of the Interior (DOI). 2015. Workshop to inform 2016 National Offshore Wind Strategy. Accessed August 11, 2017 from: https://www.boem.gov/National-Offshore-Wind-Strategy-Workshop-Summary/.
 - _____. 2016. National Offshore Wind Strategy. Accessed August 11, 2017 from: https://www.boem.gov/National-Offshore-Wind-Strategy/.
- U.S. Fish and Wildlife Service (USFWS). 2001. River Herring Habitat Model. Accessed June 1, 2017 from: https://www.fws.gov/r5gomp/ gom/habitatstudy/metadata/river_herring_model.htm.
- Utne-Palm, A.C. 2001. Visual feeding of fish in a turbid environment: physical and behavioural aspects. Marine Freshwater Behavior Physiology 35(1-2):111-128.
- Vaselli, S., I. Bertocci, E. Maggi, and L. Benedetti-Cecchi. 2008. Effects of mean intensity and temporal variance of sediment scouring events on assemblages of rocky shores. Marine Ecology Progress Series 364:57-66.
- Vigliotti, M. 2016. Offshore Wind Power in New York State: Stakeholder Survey and Review.
- Virginia Coastal Zone Management Program (VCMP). 2016. Collaborative Fisheries Planning for Virginia's Offshore Wind Energy Area. U.S. Department of the Interior, Bureau of Ocean Energy Management, Office of Renewable Energy Programs, Herndon. OCS Study BOEM 2016-040. 129 pp.
- Votier, S., B. Hatchwell, A. Beckerman, R. McCleery, F. Hunter, J. Pellatt, M. Trinder, and T. Birkhead. 2005. Oil Pollution and Climate have Wide-Scale Impacts on Seabird Demographics. Ecology Letters 8(11):1157 1164. http://tethys.pnnl.gov/publications/ oil-pollution-and-climate-have-wide-scale-impacts-seabird-demographics.
- Wahlberg, M., and H. Westerberg. 2005. Hearing in fish and their reactions to sounds from offshore wind farms. Marine Ecology Progress Series 288:295-309. http://www.int-res.com/articles/meps2005/288/m288p295.pdf. Accessed July 3, 2017.
- Walsh, H.J. and V.G. Guida. 2017. Spring occurrence of fish and macro-invertebrate assemblages near designated wind energy areas on the northeast U.S. continental shelf. Fisheries Bulletin. 115: 437-450.
- Westerberg, H., and I. Lagenfelt. 2008. Sub-sea power cables and the migration behaviour of the European eel. Fisheries Management and Ecology 15:369–375.
- White House. 2009. North American leader's declaration on climate change and clean energy. Press release. Accessed August 7, 2017 from: https://obamawhitehouse.archives.gov/the-press-office/north-american-leaders-declaration-climate-change-and-clean-energy.
- ______. 2016. Leaders' statement on a North American climate, clean energy, and environmental partnership. Press release. Accessed August 7, 2017 from: https://obamawhitehouse.archives.gov/the-press-office/2016/06/29/leaders-statement-north-american-climate-clean-energy-and-environment.
- Wilhelmsson D., T. Malm and M.C. Öhman. 2006. The influence of offshore windpower on demersal fish. ICES Journal of Marine Science, 63: 775-784.
- Wilhelmsson, D., and O. Langhamer. 2014. The influence of fisheries exclusion and addition of hard substrata on fish and crustaceans. Marine Renewable Energy Technology and Environmental Interactions. Shields, M.A., and A.I.L. Payne (eds.). Berlin: Springer. pp 49–60.
- Wilhelmsson, D., and T. Malm. 2008. Fouling assemblages on offshore wind power plants and adjacent substrata. Estuarine, Coastal, and Shelf Science 79(3):459-466.

- Wilhelmsson, D., S.A.S. Yahya, and M.C. Öhman. 2006b. Effects of high structures on cold temperate fish assemblage: a field experiment. Marine Biology Research 2:136–147.
- Wilhelmsson, D., T. Malm, and M.C. Ohman. 2006a. The influence of offshore windpower on demersal fish. ICES Journal of Marine Science 63(5):775-784. Accessed July 3, 2017 from: https://academic.oup.com/icesjms/article/63/5/775/661096.
- Wilhelmsson, D., T. Malm, R. Thompons, J. Tchou, G. Sarantakos, N. McCormick, S. Luitjens, M. Gullstrom, J. Patterson Edwards, O. Amir, and A. Dubi. 2010. Greening Blue Energy: Identifying and Managing the Biodiversity Risks and Opportunities of offshore Renewable Energy. IUCN, Gland, Switzerland, pp.102.
- WindEurope. 2017. The European offshore wind industry: key trends and statistics 2016. Available online: https://windeurope.org/wpcontent/uploads/files/about-wind/statistics/WindEurope-Annual-Offshore-Statistics-2016.pdf. Accessed August 23, 2017
- Woodruff, D.L., I.R. Schultz, K.E. Marshall, J.A. Ward, and V.I. Cullinan. 2012. Effects of Electromagnetic Fields on Fish and Invertebrates - Task 2.1.3: Effects on Aquatic Organisms Fiscal Year 2011 Progress Report, Richland, WA.
- World Wildlife Fund (WWF). 2014. Norway, Environmental Impacts of Offshore Wind Power Production in the North Sea, A Literature Overview. Accessed June 15, 2017 from: http://awsassets.wwf.no/downloads/wwf_a4_report___havvindrapport.pdf.
- Wysocki, L.E., J.P. Dittami, and F. Ladich. 2006. Ship Noise and Cortisol Secretion in European Freshwater Fishes. Biological Conservation 128(4):501-508.
- Yang, Z., T. Wang, A. Copping, and S. Geerlofs. 2014. Modeling of In-Stream Tidal Energy Development and Its Potential Effects in Tacoma Narrows, Washington USA. Ocean and Coastal Management 99:52 62.
- Zentech. 2017. First U.S. offshore wind installation vessel to be built with oil and gas expertise. Press Release. Accessed August 11, 2017 from: http://zentech-usa.com/first-us-offshore-wind-installation-vessel-to-be-built-with-oil-and-gas-expertise/.
- Zettler, M.L., and F. Pollehne. 2006. The impact of wind engine constructions on benthic growth patterns in the western Baltic. Offshore Wind Energy. Research on Environmental Impacts Köller, J., J. Köppel, and W. Peters (eds.). Springer, Berlin. pp 201-222.

MARINE MAMMALS AND SEA TURTLES

Army Corps of Engineers. 1997. Sea turtle research program summary report. Technical Report CHL-97-31.

- Bailey, H., B. Senior, D. Simmons, J. Rusin, G. Picken, and P.M. Thompson. 2010. Assessing underwater noise levels during pile-driving at an offshore windfarm and its potential effects on marine mammals. Marine Pollution Bulletin 60(2010):888-897.
- Barkaszi, M.J. 2012. Seismic survey mitigation measures and marine mammal observer reports. U.S. Department of the Interior, Bureau of Ocean Energy Management, Gulf of Mexico OCS Region.
- Bergstrom, L., F. Sundqvist, U. Bergstrom. 2013. Effects of an offshore wind farm on temporal and spatial patterns in the demersal fish community. Marine Ecology Progress Series 485:199-210.
- Bergstrom, L., L. Kautsky, T. Malm, R. Rosenberg, M. Wahlberg, N. A. Capetillo, D. Wilhelmsson. 2014. Effects of offshore wind farms on marine wildlife a generalized impact assessment. Environmental Research Letters 9(2014): 3.
- Berman-Kowalski, M., F.M.D. Gulland, S. Wilkin, J. Calambokidis, B. Mate, J. Cordaro, D. Rotstein, J. St. Leger, P. Collins, K. Fahy, S. Dover. 2010. Association between blue whale (Balaenoptera musculus) mortality and ship strikes along the California coast. Aquatic Mammals Journal 36:59-66.
- Bowers-Altman, J. 2009. Species status review of marine mammals. Final report, including review by the NJ Endangered and Nongame Species Advisory Committee conducted on 21 January 2009.
- Brandt, M.J., A-C Dragon, A. Diederichs, A. Schubert, V. Kosarev, G. Nehls, V. Wahl, A. Michalik, A. Braasch, C. Hinz, C. Ketzer, D. Todeskino, M. Gauger, M. Laczny, and W. Piper. 2016. Effects of offshore pile driving on harbor porpoise abundance in the German Bight. Prepared for Offshore Forum Windernergie.
- Brandt, M.J., A. Diederichs, K. Betke, and G. Nehls. 2011. Responses of harbour porpoises to pile driving at the Horns Rev II offshore wind farm in the Danish North Sea. Marine Ecology Progress Series 421:205-216.
- Bureau of Ocean Energy Management (BOEM). 2014. Programmatic Environmental Impact Statement (PEIS) for Atlantic OCS Proposed Geological and Geophysical Activities in the Mid-Atlantic and South Atlantic Planning Areas.
 - ______. 2017. Monitoring for Change. Presented at the BOEM Workshop on Best Management Practices for Atlantic Offshore Wind Facilities, March 7-9, 2017.

California Department of Transportation (Caltrans). 2004. Fisheries and Hydroacoustic Monitoring Program Compliance Report for the San Francisco-Oakland Bay Bridge East Span Seismic Safety Project. Technical report prepared by Strategic Environmental Consulting, Inc. and Illingworth & Rodkin, Inc., for the California Department of Transportation, Sacramento.

. 2009. Technical Guidance for Assessment and Mitigation of the Hydroacoustic Effects of Pile Driving on Fish. Technical report prepared by ICF Jones & Stokes and Illingworth and Rodkin, Inc., for the California Department of Transportation, Sacramento.

_____. 2010. Effects of Pile Driving Sound on Juvenile Steelhead: Mad River Bridges Replacement Project. Technical report prepared by the California Department of Transportation, Sacramento, and U.S. Department of Transportation.

- Carstensen, J., O.D. Henriksen, and J. Teilmann. 2006. Impacts of offshore windfarm construction on harbour porpoises: acoustic monitoring of echolocation activity using porpoise detectors (T-PODs). Marine Ecology Progress Series 321:295-308.
- Conn, P.B., G.K. Silber. 2013. Vessel speed restrictions reduce risk of collision-related mortality for North Atlantic right whales. Ecosphere 4(43):1–15. doi:10.1890/ES13-00004.1.
- Cox, T.M., T.J. Ragen, A.J. Read, E. Vos, R.W. Baird, K. Balcomb, J. Barlow, J. Caldwell, T. Cranford, L. Crum, A. D'amico, G. D'spain, A. Fernández, J. Finneran, R. Gentry, W. Gerth, F. Gulland, J. Hildebrand, D. Houserp, T. Hullar, P.D. Jepson, D. Ketten, C.D. Macleod, P. Miller, S. Moore, D.C. Mountain, D. Palka, P. Ponganis, S. Rommel, T. Rowles, B. Taylor, P. Tyack, D. Wartzok, R. Gisiner, J. Meads, and L. Benner. 2006. Understanding the Impacts of Anthropogenic Sound on Beaked Whales. Journal of Cetacean Research and Management 7:177-187.
- Croll, D.A., C.W. Clark, A. Acevedo, B. Tershy, S. Flores, J. Gedamke, and J. Urban. 2002. Only male fin whales sing loud songs. Nature 417(809).
- Dahl, P.H., D.R. Dall'Osto, D.M. Farrell. 2015. The underwater sound field from vibratory pile driving. Journal of the Acoustical Society of America. 137(6):3544-3554.
- Dähne, M., A. Gilles, K. Lucke, V. Peschko, S. Adler, K. Krugel, J. Sundermeyer, and U. Siebert. 2013. Effects of pile-driving on harbour porposes (Phocoena phocoena) at the first offshore windfarm in Germany. Environmental Research Letters 8(2013):16.
- David, J.A. 2006. Likely sensitivity of bottlenose dolphins to pile-driving noise. Water and Environment Journal 20:48-54.
- Díaz López, B. 2011. Whistle characteristics in free-ranging bottlenose dolphins (Tursiops truncatur) in the Mediterranean Sea: Influence of behavior. Mammalian Biology 76(2011):180-189.
- DOI MMS (U.S. Department of the Interior, Minerals Management Service). 2009. Cape Wind Energy Project Final Environmental Impact Statement.
- Douglas, A.B., J. Calambokidis, S. Raverty, S.J. Jeffries, D.M. Lambourn, S.A. Norman. 2008. Incidence of ship strikes of large whales in Washington State. Journal of Marine Biology of the Association of the United Kingdom. 88:1121–1132.
- Dow Piniak, W.E., S.A. Eckert, C.A. Harms, and E.M. Stringer. 2012. Underwater hearing sensitivity of the leatherback sea turtle (Dermochelys coriacea): Assessing the potential effect of anthropogenic noise. U.S. Department of the Interior, Bureau of Ocean Energy Management, Headquarters, Herndon, VA. OCS Study BOEM, 1156.
- Dow Piniak, W.E., D.A. Mann, C.A. Harms, T.T. Jones, and S.A. Eckert. 2016. Hearing in the Juvenile Green Sea Turtle (Chelonia mydas): A Comparison of Underwater and Aerial Hearing Using Auditory Evoked Potentials. PLoS ONE 11(10):e0159711
- Dudzinski, K.M. 1996. Communication and Behaviour in the Atlantic Spotted Dolphins (Stenella frontalis): Relationships Between Vocal and Behavioural Activities (Ph.D. Thesis, 133) p. 215.
- Eckert, S.A., K.L. Eckert, P. Ponganis, and G.L. Kooyman. 1988. Diving and foraging behavior of leatherback sea turtles (Dermochelys coriacea). Canadian Journal of Zoology 67(11):2834-2840.
- Ellison, W.T., B. L. Southall, C. W. Clark, A. S. Frankel. 2012. A new context based approach to assess marine mammal behavioral responses to anthropogenic sounds. Conservation Biology, 26(1), pp.21-28.
- Energinet.dk. 2015. Technical Project Description for Offshore Windfarms (200 MW), Offshore Windfarms at Vesterhav Nord, Vesterhav Syd, Sæby, Sejerø Bugt, Smålandsfarvandet and Bornholm. Energinet Denmark.
- Erbe, C. 2009. Underwater noise from pile driving in Moreton Bay. Australian Acoustical Society Queensland 37(3):87-92.
- ESS Group. 2016. The identification of port modifications and the environmental and socioeconomic consequences. U.S. Department of the Interior, Bureau of Ocean Energy Management (BOEM).
- Finneran, J.J. 2016. Auditory weighting functions and TTS/PTS exposure functions for marine mammals exposed to underwater noise. In Technical guidance for assessing the effects of anthropogenic sound on marine mammal hearing. Underwater Acoustic Thresholds for Onset of Permanent and Temporary Threshold Shift. NOAA Technical Memorandum NMFS-OPR-55. July 2016.

- Forney, K.A., Southall, B.L., Slooten, E., Dawson, S., Read, A.J., Baird, R.W. and Brownell Jr, R.L., 2017. Nowhere to go: noise impact assessments for marine mammal populations with high site fidelity. Endangered Species Research, 32, pp.391-413.
- Grybowski J., J. Gordon, W.L. Davis, S. Kraus, R. Middleton, M. Alt, F. Beinecke, J. Kassel, L. Schweiger, A. Sharpless, A. Downes, M. Brune. 2012. Email to Maureen Bornholdt, Office of Renewable Energy, Bureau of Ocean Energy Management. Subject re: Proposed Mitigation Measures to Protect North American Right Whales from Site Assessment and Characterization Activities of Offshore Wind Energy Development in the Mid-Atlantic Wind Energy Areas. Dated December 12, 2012.
- Grybowski J., J. Kassel, F. Beinecke, J. Lyon. 2014. Email to Maureen Bornholdt, Office of Renewable Energy, Bureau of Ocean Energy Management. Subject re: Proposed Mitigation Measures to Protect North American Right Whales from Site Assessment and Characterization Activities of Offshore Wind Energy Development in the Rhode Island and Massachusetts Wind Energy Area. Dated May 7, 2014.
- Hall, J. and C.S. Johnson. 1971. Auditory thresholds of a killer whale Orcinus orca Linnaeus. Journal of the Acoustical Society of America. 51(2B):515-517.
- Harwood, J. 2001. Marine mammals and their environment in the twenty-first century. Journal of Mammalogy 82(3):630-640.
- Hayes, S.A., E. Josephson, K. Maze-Foley, and P.E. Rosel (eds.). 2017. U.S. Atlantic and Gulf of Mexico marine mammal stock assessments 2016. NOAA Technical Memorandum NMFS-NE-241.
- Hazel, J., I.R. Lawler, H. Marsh, and S. Robson. 2007. Vessel speed increases collision risk for the green turtle Chelonia mydas. Endangered Species Research 3:105-113.
- Helvey, M. 2002. Are southern California oil and gas platforms essential fish habitat? ICES Journal of Marine Science, 59: S266 S271.
- Herzing, D.L. 1996. Vocalizations and associated underwater behaviour of free-ranging Atlantic spotted dolphins, Stenella frontalis and bottlenose dolphins, Tursiops truncatus. Aquatic Mammals 22(2)61-79.
- Illingworth and Rodkin, Inc. 2007. Compendium of Pile Driving Sound Data. Report for the California Department of Transportation. Petaluma, CA.
- Inger, Richard, Martin J. Attrill, Stuart Bearhop, Annette C. Broderick, W. James Grecian, David J. Hodgson, Cheryl Mills, Emma Sheehan, Stephen C. Votier, Matthew J. Witt, and Brendan J. Godley. 2009. Marine renewable energy: potential benefits to biodiversity? An urgent call for research. Journal of Applies Ecology 46: 1145-1153.
- Inter-American Convention for the Protection and Conservation of Sea Turtles (IAC). 2001. Text of the Convention. Accessed June 20, 2017, at: http://www.iacseaturtle.org/texto-eng.htm.
 - _. 2015. About IAC. Accessed June 20, 2017, at: http://www.iacseaturtle.org/acerca-eng.htm.
- James, M.C., R.A. Myers, and C.A. Ottensmeyer. 2005. Behaviour of leatherback sea turtles, Dermochelys coriacea, during the migratory cycle. Proceedings of the Royal Society of London B: Biological Sciences, 272(1572):1547-1555.
- Jensen, A.S. and G.K. Silber. 2004. Large whale ship strike database. U.S. Department of Commerce, NOAA Technical Memorandum. NMFS-F/OPR:37.
- Jepson, P.D., M. Arbelo, R. Deaville, I.A.P. Patterson, P. Castro, J.R. Baker, E. Degollada, H.M. Ross, P. Herráez, A.M. Pocknell, F. Rodríguez, F.E. Howie, A. Espinosa, R.J. Reid, J.R. Jaber, V. Martin, A.A. Cunningham, and A. Fernández. 2003. Gas bubble lesions in stranded cetaceans. Nature (425):575-576.
- Johnson, H.D., K.M. Stafford, J.C. George, W.G.J. Ambrose, and C.W. Clark. 2015. Song sharing and diversity in the Bering–Chukchi– Beaufort population of bowhead whales (Balaena mysticetus). Marine Mammal Science 2011(Spring): 12196. http://dx.doi. org/10.1111/.
- Joint Nature Conservation Committee (JNCC). 2010. Statutory nature conservation agency protocol for minimizing the risk of injury to marine mammals from piling noise.
- Kastak, D., and, R.J. Schusterman. 1999. In-air and underwater hearing sensitivity of a northern elephant seal (Mirounga angustirostris). Canadian Journal of Zoology, 77:1751-1758.
- Kastelein, R.A., M. Hagedoorn, W.W. Au, and D. de Haan. 2003. Audiogram of a striped dolphin (Stenella coeruleoalba). Journal of the Acoustical Society of America, 113(2):1130-1137.
- Kastelein, R.A., R. Gransier, L. Hoek, and J. Olthuis. 2012. Temporary threshold shifts and recovery in a harbor porpoise (Phocoena phocoena) after octave-band noise at 4 kHz. The Journal of the Acoustical Society of America, 132:3525-3537.

- Kastelein, R.A., L. Hoek, R. Gransier, and de C.A. Jong. 2013. Hearing thresholds of a harbor porpoise (Phocoena phocoena) for playbacks of multiple pile driving strike sounds. The Journal of the Acoustical Society of America, 134:2302-2306.
- Kastelein, R.A., D. van Heerden, R. Gransier, and L. Hoek, L. 2013. Behavioral responses of a harbor porpoise (Phocoena phocoena) to playbacks of broadband pile driving sounds. Marine Environmental Research, 92:206-214.
- Kastelein, R.A., R. Gransier, and N. Jennings. 2013. Hearing thresholds of two harbour seals (Phoca vitulina) for playbacks of multiple pile driving strike sounds. The Journal of the Acoustical Society of America, 134 (3):2307-2312.
- Kenney, R.D., and H.E. Winn. 1986. Cetacean high-use habitats of the northeast United States continental shelf. Fisheries Bulletin (United States) 84(2):345-357.
- Ketten, D.R., and S.M. Bartol. 2005. Functional measures of sea turtle hearing, ONR Award No. N00014-02-1-0510, Organization Award No. 13051000, Final Report. Retrieved on August 6, 2017, from http://www.dtic.mil/dtic/tr/fulltext/u2/a446809.pdf.
- King, S.L., R. S. Schick, C. Donovan, C. G. Booth, M. Burgman, L. Thomas, J. Hardwood. 2015. An interim framework for assessing the population consequences of disturbance. Methods in Ecology and Evolution, 6(10), pp.1150-1158.
- Kite-Powell, H.K., A. Knowlton and M. Brown. 2007. Modeling the effect of vessel speed on right whale ship strike risk. Project report for NOAA/NMFS Project NA04NMF47202394, April 2007.
- Klishin, V.O., V.V. Popov and A.Y. Supin. 2000. Hearing capabilities of a beluga whale, Delphinapterus leucas. Aquatic Mammals. 26:212-228.
- Knowlton, A.R., and S.D. Kraus. 2001. Mortality and serious injury of northern right whales (Eubalaena glacialis) in the western North Atlantic Ocean. Journal of Cetacean Research and Management. (Special Issue) 2:193-208.
- Kraus, S.D., M.W. Brown, H. Caswell, C.W. Clark, M. Fujiwara, P.K. Hamilton, R.D. Kenney, A.R. Knowlton, S. Landry, C.A. Mayo, and W.A. McLellan. 2005. North Atlantic right whales in crisis. Science 309(5734):561-562.
- Kraus, S., C. Mayo, P. Kenney, and C. Clark. 2016. Northeast Large Pelagic Survey Collaborative Aerial and Acoustic Surveys for Large Whales and Sea Turtles, Final Report. OCS Study BOEM 2016-054.
- Laist, D.W., A.R. Knowlton, J.G. Mead, A.S. Collet and M. Podesta. 2001. Collisions between ships and whales. Marine Mammal Science 17:35-75.
- Lavender, A.L., S.M. Bartol, and I.K. Bartol. 2014. Ontogenetic investigation of underwater hearing capabilities in loggerhead sea turtles (Caretta caretta) using a dual testing approach. Journal of Experimental Biology 217(14):2580-2589.
- Leatherwood, S., D.K. Caldwell, and H.E. Winn. 1976. Whales, dolphins, and porpoises of the western North Atlantic, a guide to their identification. NOAA Technical Report NMFS CIRC-396.
- Lenhardt, M.L. 1994. Seismic and very low frequency sound induced behaviors in captive loggerhead marine turtles (Caretta caretta). From Proceedings of the fourteenth annual symposium on sea turtle biology and conservation (K.A. Bjorndal, A.B. Bolten, D.A. Johnson, and P.J. Eliazar [eds.]) NOAA Technical Memorandum, NMFS SEFSC-351, National Technical Information Service, Springfield, Virginia (pp. 238-241).
- Leonhard, S. B., C. Stenberg, and J. Støttrup. 2011. Effect of the Horns Rev 1 offshore windfarm on fish communities: Follow-up seven years after construction. DTU Aqua Report No 246-2011.
- Lesage, V., M.O. Hammill, and K.M. Kovacs. 1999. Functional classification of harbor seal (Phoca vitulina) dives using depth profiles, swimming velocity, and an index of foraging success. Canadian Journal of Zoology 77(1):74-87.
- Lindeboom, H.J., H. J. Kouwenhoven, M. J. N. Bergman, S. Bouma, S. Brasseur, R. Daan, R. C. Fijn, D. de Haan, S. Dirksen, R. van Hal, R. Hille Ris Lambers, R. ter Hofstede, K. L. Krijgsveld, M. Leopold and M. Scheidat. 2011. Short-term ecological effects of an offshore windfarm in the Dutch coastal zone: a compilation. Environ. Res. Lett. 6 035101.
- Love, M.S., J.E. Caselle, and L. Snook. 1999. Fish assemblages on mussel mounds surrounding seven oil platforms in the Santa Barbara Channel and Santa Maria Basin. Bulletin of Marine Science, 65, 497–513.
- Lucke, K., U. Siebert, P.A. Lepper, and M.A. Blanchet. 2009. Temporary shift in masked hearing thresholds in a harbor porpoise (Phocoena phocoena) after exposure to seismic airgun stimuli. The Journal of the Acoustical Society of America, 125:4060-4070.

_____. 2011. The use of an air bubble curtain to reduce the received sound levels for harbor porpoises (Phocoena phocoena). J. Acoust. Soc. Am. 130(5): 3406-3412.

Lurton, X., and S. DeRuiter. 2011. Sound radiation of seafloor-mapping echosounders in the water column, in relation to the risks posed to marine mammals. International Hydrographic Review November 2011:11.

- Madsen, P.T., M. Whalberg, J. Tougaard, K. Lucke, and P. Tyack. 2006. Wind turbine underwater noise and marine mammals: implications of current knowledge and data needs. Marine Ecology Progress Series 309:279-295.
- Mann, J., and J. Teilmann. 2013. Environmental impact of wind energy. Environmental Research Letters. 8:035001.
- Martin, K.J., S.C. Alessi, J.C. Gaspard, A.D. Tucker, G.B. Bauer, and D.A. Mann. 2012. Underwater hearing in the loggerhead turtle (Caretta caretta): a comparison of behavioral and auditory evoked potential audiograms. Journal of Experimental Biology 215(17):3001-3009.
- Mikkelsen, L., K. N. Mouritsen, K. Dahl, J. Teilmann, and J. Tougaard. 2013. Re-established stony reef attracts harbour porpoises Phocoena phocoena. Marine Ecology Progress Series 481:239–48.
- Morreale, S.J., A. Meylan, S.S. Sadove and E.A. Standora. 1992. Annual occurrence and winter mortality of marine turtles in New York waters. Journal of Herpetology. 26:301-308.
- Moore, M.J., J. Van Der Hoop, S.G. Barco, A.M. Costidis, F.M. Gulland, P.D. Jepson, K.M. Moore, S.A. Raverty, and W.A. McLellan. 2013. Criteria and case definitions for serious injury and death of pinnipeds and cetaceans caused by anthropogenic trauma. Diseases of Aquatic Organisms 103:229-264.
- Morton, A.B., and H.K. Symonds. 2002. Displacement of Orcinus orca (L.) by high amplitude sound in British Columbia, Canada. ICES Journal of Marine Science 59:71-80.
- National Marine Fisheries Service (NMFS) and U.S. Fish and Wildlife Service (USFWS). 1991. Recovery Plan for U.S. population of Atlantic Green Turtle (Chelonia mydas). National Marine Fisheries Service, Washington, D.C.

_____. 1992. Recovery Plan for Leatherback Turtles in the U.S. Caribbean, Atlantic and Gulf of Mexico. National Marine Fisheries Service, Washington, D.C.

______. 2008. Recovery Plan for the Northwest Atlantic Population of the Loggerhead Sea Turtle (Caretta caretta), Second Revision. National Marine Fisheries Service, Silver Spring, MD.

- National Marine Fisheries Service (NMFS), U.S. Fish and Wildlife Service (USFWS), and Secretariat of Environment and Natural Resources (SEMARNAT) Mexico. 2011. Bi-National Recovery Plan for the Kemp's Ridley Sea Turtle (Lepidochelys kempii), Second Revision. National Marine Fisheries Service. Silver Spring, MD 156 pp. + appendices.
- National Oceanic and Atmospheric Administration (NOAA). 2017a. FAQs on the 2016-2017 humpback Atlantic coast UME. Accessed July 16, 2017, at: http://www.nmfs.noaa.gov/pr/health/mmume/faqs2017humpbackatlanticume.html.

______. 2017b. 2017 North Atlantic right whale unusual mortality event. Accessed August 28, 2017, at: http://www.nmfs.noaa. gov/pr/health/mmume/2017northatlanticrightwhaleume.html.

National Oceanic and Atmospheric Administration (NOAA) National Marine Fisheries Service (NMFS). 2008. Southeast Region Vessel Strike Avoidance Measures and Reporting for Mariners.

. 2016a. Technical Guidance for Assessing the Effects of Anthropogenic Sound on Marine Mammal Hearing: Underwater Acoustic Thresholds for Onset of Permanent and Temporary Threshold Shifts. U.S. Department of Commerce, NOAA. NOAA Technical Memorandum NMFS-OPR-55, 178 p.

______. 2016b. Apply for an incidental take authorization. Accessed August 6, 2017, at: http://www.nmfs.noaa.gov/pr/permits/ incidental/instructions.htm.

- National Oceanic and Atmospheric Administration (NOAA) Fisheries Greater Atlantic Regional Fisheries Office (GARFO). n.d. Types of consultations. Accessed July 11, 2017, at: https://www.greateratlantic.fisheries.noaa.gov/protected/section7/types_of_ consultations.html.
- National Oceanic and Atmospheric Administration (NOAA) Northeast Fisheries Science Center (NEFSC). 2014. Request for Rulemaking and Letters of Authorization Under Section 101(A)(5)(A) of the Marine Mammal Protection Act for the Take of Marine Mammals Incidental to Fisheries Research Activities conducted by NOAA Fisheries Northeast Fisheries Science Center within the Northeast and Southeast U.S. Continental Shelf Large Marine Ecosystems and Offshore Regions. Accessed June 19, 2017, at: http://www.nmfs.noaa.gov/pr/permits/incidental/research/nefsc_loaapplication_dec2014.pdf.
- National Oceanic and Atmospheric Administration (NOAA) Northeast Fisheries Science Center (NEFSC) and Southeast Fisheries Science Center (SEFSC). 2010. 2010 annual report to the inter-agency agreement M10PG00075/0001: A comprehensive assessment of marine mammal, marine turtle, and seabird abundance and spatial distribution in U.S. waters of the western North Atlantic Ocean.

______. 2011a. 2011 annual report to the inter-agency agreement M10PG00075/0001: A comprehensive assessment of marine mammal, marine turtle, and seabird abundance and spatial distribution in U.S. waters of the western North Atlantic Ocean.

2011b. Preliminary summer 2010 regional abundance estimate of loggerhead turtles (Caretta caretta). U.S. Department of Commerce, Northeast Fisheries Science Center. 2011. Northwestern Atlantic Ocean Continental Shelf Waters. 11-03; 33 p. Available from: National Marine Fisheries Service, 166 Water Street, Woods Hole, MA 02543-1026, or online at: http://www.nefsc. noaa.gov/nefsc/publications/.

_____. 2012. 2012 annual report of a comprehensive assessment of marine mammal, marine turtle, and seabird abundance and spatial distribution in US waters of the western North Atlantic Ocean.

_____. 2013. 2013 annual report of a comprehensive assessment of marine mammal, marine turtle, and seabird abundance and spatial distribution in US waters of the western North Atlantic Ocean.

______. 2014. 2014 annual report of a comprehensive assessment of marine mammal, marine turtle, and seabird abundance and spatial distribution in US waters of the western North Atlantic Ocean.

_____. 2015. 2015 annual report of a comprehensive assessment of marine mammal, marine turtle, and seabird abundance and spatial distribution in US waters of the western North Atlantic Ocean.

- Navigant Consulting, Inc. 2013. U.S. Offshore Wind Manufacturing and Supply Chain Development. U.S. Department of Energy, Burlington, MA.
- Navy (U.S. Department of the Navy). 2007. Navy OPAREA Density Estimate (NODE) for the Northeast OPAREAs. Prepared for the Department of the Navy, U.S. Fleet Forces Command, Norfolk, Virginia. Contract No. N62470-02-D-9997, CTO 0030. Prepared by Geo-Marine, Inc., Hampton, Virginia.

______. 2012. Commander Task Force 20, 4th and 6th Fleet, Navy Marine Species Density Database. (Technical Report). Naval Facilities Engineering Command Atlantic, Norfolk, Virginia. March 30, 2012.

- New Jersey Department of Environmental Protection (NJDEP). 1978. State of New Jersey Coastal Management Program Bay and ocean shore segment and Final Environmental Impact Statement.
- New Jersey Department of Environmental Protection (NJDEP) Division of Fish and Wildlife (DFW). 2016. New Jersey's Endangered and Threatened Wildlife. Accessed July 17, 2017, at: http://www.njfishandwildlife.com/tandespp.htm.
- New York State Department of Environmental Conservation (NYSDEC). n.d.(a). List of Endangered, Threatened and Special Concern Fish and Wildlife Species of New York State. Accessed July 17, 2017, at: http://www.dec.ny.gov/animals/7494.html.

______. n.d.(b). Marine Mammals of New York: New York Bight Whale Monitoring Program. Accessed July 11, 2017, at: http://www.dec.ny.gov/animals/108573.html.

- New York State Department of State (NYSDOS). 1982. New York state coastal management program and final environmental impact statement.
- New York State Energy Research and Development Authority (NYSERDA). 2015. Advancing the Environmentally Responsible Development of Offshore Wind Energy in New York State: A Regulatory Review and Stakeholder Perceptions.
- Normandeau Associates, Inc. and APEM, Inc. 2016. Digital aerial baseline survey of marine wildlife in support of offshore wind energy summer 2016 taxonomic analysis summary report. Prepared for New York State Energy Research and Development Authority.

_____. 2017. Digital aerial baseline survey of marine wildlife in support of offshore wind energy fall 2016 taxonomic analysis summary report. Prepared for New York State Energy Research and Development Authority.

- Norro, A., B. Rumes, and S. Degraer. 2013. Differentiating between Underwater Construction Noise of Monopile and Jacket Foundations for Offshore Windmills: A Case Study from the Belgian Part of the North Sea. The Scientific World Journal 2013.
- Nowacek, D.P., L.H. Thorne, D.W. Johnston, and P.L. Tyack. 2007. Responses of cetaceans to anthropogenic noise. Mammal Review 2007(37.2):81-115.
- O'Hara, J., and J.R. Wilcox. 1990. Avoidance responses of loggerhead turtles, Caretta caretta, to low frequency sound. Copeia 1990(2):564-567.
- Palka, D. 2012. Cetacean abundance estimates in US Northwestern Atlantic Ocean waters from summer 2011 line transect survey. U.S. Department of Commerce, Northeast Fisheries Science Center Reference Document 12-29.
- Payne, R.S. and S. McVay. 1971. Songs of humpback whales. Science (173):587-597.
- Popper, A.N., A.D. Hawkins, R.R. Fay, D.A. Mann, S. Bartol, T.J. Carlson, S. Coombs, W.T. Ellison, R.L. Gentry, M.B. Halvorsen, S. Løkkeborg, P.H. Rogers, B.L. Southall, D.G. Zeddies, W.N. Tavolga. 2014. Sound exposure guidelines for fishes and sea turtles: A technical report prepared by ANSI-Accredited Standards Committee S3/SC1 and registered with ANSI. Springer and ASA Press, Cham, Switzerland.

- Quick, N., L. Scott-Hayward, D. Sadykova, D. Nowacek, and A. Read. 2016. Effects of a scientific echo sounder on the behavior of short-finned pilot whales (Globicephala macrorhynchus). Canadian Journal of Fisheries and Aquatic Sciences 74(5):716-726.
- Qvarfort, S., H. Kautsky, and T. Malm. 2006. Development of fouling communities on vertical structures in the Baltic Sea. Estuarine, Coastal and Shelf Science 67: 618-628.
- Redfern, J.V., L.T. Hatch, C. Caldow, M.L. DeAngelis, J. Gedamke, S. Hastings, L. Henderson, M.F. McKenna, T.J. Moore, and M.B. Porter. 2017. Assessing the risk of chronic shipping noise to baleen whales off Southern California. Endangered Species Research 32: 153-167.
- Reubens J. T., S. Degraer, and M. Vincx. 2011. Aggregation and feeding behaviour of pouting (Trisopterus luscus) at wind turbines in the Belgian part of the North Sea. Fisheries Ressearch 108: 223–227.
- Reubens, J. T., U. Braeckman, J. Vanaverbeke, C. Van Colen, S. Degraer and M. Vincx. 2013. Aggregation at windmill artificial reefs: CPUE of Atlantic cod (Gadus morhua) and pouting (Trisopterus luscus) at different habitats in the Belgian part of the North Sea. Fisheries Research 139:28–34.
- Ridgway, S.H., E.G. Wever, J.G. McCormick, J. Palin, and J.H. Anderson. 1969. Hearing in the giant sea turtle, Chelonia mydas. Proceedings of the National Academy of Sciences 64(3):884-890.
- Rhode Island University. 1982. Characterization of marine mammals and turtles in the Mid- and North Atlantic areas of the U.S. outer continental shelf. Final report of the cetacean and turtle assessment program sponsored by the Bureau of Land Management under contract AA551-CT8-48.
- Richardson, W.J., C.R. Greene, Jr., C.I. Malme, D.H. Thomson. 1995. Marine Mammals and Noise. Academic Press, San Diego, California
- Rieser, A., D.R. Christie, J.J. Kalo, and R.G. Hildreth. 2013. Ocean and coastal law: cases and materials. St. Paul, MN: West.
- Roberts, J. 2017. Email from Jason Roberts, Duke University, to Sarah Courbis, Ecology and Environment, Inc. Subject re: Habitatbased density analyses. Dated Monday, May 15, 2017.
- Roberts, J.J, B.D. Best, L. Mannocci, P.N. Halpin, D.L. Palka, L.P. Garrison, K.D. Mullin, T.V.N. Cole, and W.M. McLellan. 2015. Density Model for Seals (Phocidae) Along the U.S. East Coast, Preliminary Results, Version 3.2, 2015-05-14. Marine Geospatial Ecology Lab, Duke University, Durham, North Carolina.
- Roberts, J.J., B.D. Best, L. Mannocci, E. Fujioka, P.N. Halpin, D.L. Palka, L.P. Garrison, K.D. Mullin, T.V. Cole, C.B. Khan, and W.A. McLellan. 2016. Habitat-based cetacean density models for the U.S. Atlantic and Gulf of Mexico. Scientific Reports 6, 22615; doi: 10.1038/srep22615.
- Scheidat, M., J. Tougaard, S. Brasseur, J. Carstensen, T. van Polanen Petel, J. Teilmann, and P. Reijnders. 2011. Harbour porpoises (Phocoena phocoena) and windfarms: a case study in the Dutch North Sea. Environmental Research Letters 6:025102.
- Schlesinger, M.D., and L.A. Bonacci. 2014. Baseline monitoring of large whales in the New York Bight. New York Natural Heritage Program and New York State Department of Environmental Conservation, Albany and East Setauket, New York.
- Scientific Committee on Antarctic Research (SCAR) Ad Hoc Group on Marine Acoustic Technology and the Environment. 2002. Impacts of marine acoustic technology on the Antarctic environment, Version 1.2. http://www.geoscience.scar.org/geophysics/ acoustics_1_2.pdf.
- Sea Mammal Research Unit, Ltd. (SMRU). 2012. Supporting documentation for predicted density data. Obtained from SMRU Ltd., Edinburgh, Scotland.
- Silber, G.K. and S. Bettridge. 2010. Vessel operations in right whale protection areas in 2009. U.S. Department of Commerce. NOAA Tech. Memo. NMFS-OPR-44. 44 p.
- Smith, J.N., A.W. Goldizan, R.A. Dunlop, and M.J. Noad. 2008. Songs of male humpback whales, Megaptera novaengliae, are involved in intersexual interactions. Animal Behavior (76):467-477.
- Southall, B. L., R. Braun, F. Gulland, A. D. Heard, R. W. Baird, S. M. Wilkin, T. K. Rowles. 2006. Hawaiian Melon-headed Whale (Peponacephala electra) Mass Stranding Even of July 3-4, 2004. NOAA Technical Memorandum NMFS-OPR-31. 73 pp.
- Southall, B.L., A.E. Bowles, W.T. Ellison, J.J. Finneran, R.L. Gentry, C.R. Greene, Jr., D. Kastak, D.R. Ketten, J.H. Miller, P.E. Nachtigall, W.J. Richardson, J.A. Thomas, and P.L. Tyack. 2007. Marine Mammal Noise Exposure Criteria: Initial Scientific Recommendations. Aquatic Mammals 33(4):411-509.
- Teilmann, J., and J. Carstensen. 2012. Negative long-term effects on harbour porpoises from a large-scale offshore windfarm in the Baltic—evidence of slow recovery. Environmental Research Letters 7:045101.

- Thompson, P.M., G.D. Hastie, J. Nedwell, R. Barham, K.L. Brookes, L.S. Cordes, H. Bailey, and N. McLean. 2013. Framework for assessing impacts of pile-driving noise from offshore wind farm construction on a harbour seal population. Environmental Impact Assessment Review 43:73-85.
- Tougaard, J., J. Carstensesn, J. Teilmann, H. Skov, and P. Rasmussen. 2009. Pile driving zone of responsiveness extends beyond 20 km for harbor porpoises (Phocoena phocoena). Journal of the Acoustical Society of America 126:11-14.
- Tougaard, J. O.D. Henriksen, and L.A. Miller. 2009. Underwater noise from three types of offshore wind turbines: Estimation of impact zones for harbor porpoises and harbor seals. Journal of the Acoustical Society of America 125:3766-3773.
- U.S. Army Corps of Engineers (USACE). 2014. Deepwater Wind Block Island environmental assessment and statement of findings for application NAE-2009-789 and NAE-2012-2724. Accessed on August 17, 2017, at: http://www.nae.usace.army.mil/Portals/74/docs/ Topics/DeepwaterWind/EA17Sep2014.pdf.
- U.S. Fish & Wildlife Service (USFWS). 2017. General sea turtle information. Accessed July 11, 2017, at: https://www.fws.gov/northflorida/ seaturtles/seaturtle-info.htm.
- Vanderlaan, A.S.M., and C.T. Taggart. 2007. Vessel collisions with whales: the probability of lethal injury based on vessel speed. Marine Mammal Science 23:144-156
- Vanderlaan, A.S.M., J.J. Corbett, S.L. Green, J.A. Calahhan, C. Wang, R.D. Kenney, C.T. Taggart and J. Firestone. 2009. Probability and mitigation of vessel encounters with North Atlantic right whales. Endangered Species Research 6:273-285
- Van Parijs, S. 2017. Large-scale monitoring of acoustic soundscapes and species distribution patterns across the western Atlantic Ocean. Presented at the BOEM Workshop on Best Management Practices for Atlantic Offshore Wind Facilities March 7-9, 2017.
- Verboom, W.C., and R.A. Kastelein. 2005. Some examples of marine mammal 'discomfort thresholds' in relation to man-made noise. Proceedings of UDT Europe 2005, Amsterdam.
- Wilhelmsson, D. and O. Langhamer. 2014. The influence of fisheries exclusion and addition of hard substrata on fish and crustaceans. Marine Renewable Energy Technology and Environmental Interactions. M. A. Shields and A. I. L. Payne (eds). Berlin: Springer. pp 49–60.
- Wilhelmsson, Dan, Torleif Malm, Marcus C. Öhman. 2006. The influence of offshore windpower on demersal fish. ICES J Mar Sci 2006; 63 (5): 775-784. doi: 10.1016/j.icesjms.2006.02.001.
- Wilhelmsson, D., T. Malm. 2008. Fouling assemblages on offshore wind power plants and adjacent substrata. Estuarine, Coastal and Shelf Science 79 (3): 459-466.
- Williams, R. and P. O'Hara. 2010. Modelling ship strike risk to fin, humpback and killer whales in British Columbia, Canada. Journal of Cetacean Research and Management 11:1-8.
- Williams, R., C. Erbe, E. Ashe, A. Beerman, and J. Smith. 2014. Severity of killer whale behavioral responses to ship noise: a doseresponse study. Marine Pollution Bulletin 79(2014):254-260.
- Williams, R., A. J. Wright, E. Ashe, L. K. Blight, R. Bruintjes, R. Canessa, C. W. Clark, S. Cullis-Suzuki, D. T. Dakin, C. Erbe, P. S. Hammond. 2015. Impacts of anthropogenic noise on marine life: publication patterns, new discoveries, and future directions in research and management. Ocean & Coastal Management, 115, pp.17-24.Work, P.A., A.L. Sapp, D.W. Scott, and M.G. Dodd. 2010. Influence of small vessel operation and propulsion system on loggerhead sea turtle injuries. Journal of Experimental Marine Biology and Ecology 393(2010):168-175.

PIPELINES, CABLES, AND THIRD-PARTY INFRASTRUCTURE

- BOEM. 2011. Offshore Electrical Cable Burial for Wind Farms: State of the Art, Standards and Guidance & Acceptable Burial Depths, Separation Distances and Sand Wave Effect. Rv1.
- Carbon Trust. 2015.Cable Burial Risk Assessment Methodology: Guidance for the Preparation of Cable Burial Depth of Lowering Specification. https://www.carbontrust.com/media/622265/cable-burial-risk-assessment-guidance.pdf. Accessed July 15, 2017.
- ESCA. 2016. Guideline No.6 The Proximity of Offshore Renewables Energy installations & Submarine Cable Infrastructure in UK Waters. http://www.escaeu.org/guidelines/. Accessed July 12, 2017.
- International Cable Protection Committee. 2013. ICPC Recommendation #13, The Proximity of Offshore Renewable Wind Energy Installations and Submarine Cable Infrastructure in National Waters, Issue 2A.
- International Cable Protection Committee. 2014. ICPC Recommendation #3, Criteria to be Applied to Proposed Crossings of Submarine Cables and/or Pipelines, Issue 10A.

- International Cable Protection Committee. 2016. ICPC Recommendation #1, Management of Redundant and Out-of-Service Cables, Issue 13.
- International Maritime Organization. 1972. Convention on the International Regulations For Preventing Collisions at Sea. http://www. imo.org/en/About/conventions/listofconventions/pages/colreg.aspx. Accessed July 15, 2017.
- Neptune Regional Transmission System. http://neptunerts.com/the-project/. Accessed August 8, 2017.
- NOAA. Office of National Marine Sanctuaries. 2011. Final Policy and Permit Guidance for Submarine Cable Projects. Final Policy and Permit Guidance for Submarine Cable Projects. Accessed July 12, 2017.
- Red Penguin Associates Ltd. 2012. 'Export transmission cables for offshore renewable installations Principles for cable routing and spacing'. The Crown Estate. https://www.thecrownestate.co.uk/energy-minerals-and-infrastructure/cables-and-pipelines/. Accessed July 10, 2017.
- Renewables sub-group of Subsea Cables UK. 2012. Subsea Cables UK Guideline No 6. The Proximity of Offshore Renewable Energy Installations & Submarine Cable Infrastructure in UK Waters. Revision 4. http://subseacablesuk.org.uk/files/Guideline%2014%20 -%20Power%20Cable%20Installation.pdf. Accessed July 10, 2017.
- Sane Energy. https://saneenergyproject.org/infrastructure-invasion/operational-projects/rockaway-pipeline/. Accessed August 9, 2017.
- Tetra Tech Inc. 2013. Request for the Taking of Marine Mammals Incidental to the Construction of the Block Island Wind Farm. Prepared For: Deepwater Wind Block islands LLC. http://www.nmfs.noaa.gov/pr/pdfs/permits/biwf_iha_application2014.pdf. Accessed August 19, 2017.The Crown Estate, 2012, 'Export transmission cables for offshore renewable installations – Guideline for leasing of export cable routes/corridors'. https://www.thecrownestate.co.uk/energy-minerals-and-infrastructure/cables-andpipelines/. Accessed July 10, 2017.
- The Crown Estate. 2012. Guidance on the decommissioning of submarine telecommunications cables. https://www.thecrownestate. co.uk/energy-minerals-and-infrastructure/cables-and-pipelines/. Accessed July 12, 2017.
- UNCLOS. 1982. United Nations Convention on the Law of the Sea. http://www.un.org/depts/los/convention_agreements/texts/unclos/ unclos_e.pdf. Accessed July 15, 2017.
- Williams Transcontinental Gas Pipeline Company Ltd. 2013. Request for an Incidental Harassment Authorization Under the Marine Mammal Protection Act Rockaway Delivery Lateral Offshore Pipeline Route. http://www.nmfs.noaa.gov/pr/pdfs/permits/rockaway_ iha_application2014.pdf. Accessed August 9, 2017.
- United States Department of the Interior, Office of Renewable Energy Programs, Bureau of Ocean Energy Management, 2016. Guidelines for Information Requirements for a Renewable Energy Construction and Operations Plan (COP), version 3. https:// www.boem.gov/COP-Guidelines/. Accessed August 9, 2017.
- United States Department of the Interior, Office of Renewable Energy Programs, Bureau of Ocean Energy Management. 2017. Socio-Economic Impact of Outer Continental Shelf Wind Energy Development on Fisheries in the U.S. Atlantic. https://www.boem.gov/ ESPIS/5/5580.pdf. Accessed August 9, 2017.
- United States Department of Interior Bureau of Safety and Environmental Enforcement, Bureau of Ocean Energy Management. 2014. Offshore Wind Submarine Cable Spacing Guidance. https://www.boem.gov/722AA/. Accessed August 29, 2017.
- Williams Transco. Northeast Supply Enhancement. http://northeastsupplyenhancement.com/the-projects/facilities-maps/. Accessed July 10, 2017.
- Woods Hole Oceanographic Institute. Autonomous Real-time Marine Mammal Detections. http://dcs.whoi.edu/nyb0616/nyb0616.shtml. Accessed August 29, 2017.

RECREATIONAL USES

- Annapolis to Newport. 2017. Annapolis to Newport Race 2017 Overview. http://www.annapolisnewportrace.com/whatisa2n.html. Accessed June 21, 2017.
- Bureau of Ocean Energy Management (BOEM). 2007. Record of Decision, Establishment of an OCS Alternative Energy and Alternate Use Program. December 2007. U.S. Department of the Interior, Bureau of Ocean Energy Management, Regulation and Enforcement, Washington, D.C. https://www.boem.gov/uploadedFiles/BOEM/Renewable_Energy_Program/Regulatory_ Information/OCS_PEIS_ROD.pdf. Accessed June 7, 2017.
 - _____. 2016a. Guidelines for Information Requirements for a Renewable Energy Site Assessment Plan (SAP). Office of Renewable Energy Programs. February 24, 2016. https://www.boem.gov/National-and-Regional-Guidelines-for-Renewable-Energy-Activities. Accessed June 7, 2017.

_____. 2016b. Guidelines for Information Requirements for a Renewable Energy Construction and Operations Plan (COP). Office of Renewable Energy Programs. April 7, 2016.

_____. 2017a. National Ocean Policy. https://www.boem.gov/NOP. Accessed June 22, 2017.

_____. 2017b. Environmental Studies Program: Ongoing Studies – Atlantic Offshore Wind Energy Development: Public Attitudes, Values, and Implications for Recreation and Tourism. https://www.boem.gov/AT-12-04.

. 2017c. Environmental Studies Program: Ongoing Studies – Analysis of the Effects of the Block Island Wind Farm on Rhode Island Recreation and Tourism Activities. https://www.boem.gov/AT-16-x23/

- Bureau of Ocean Energy Management (BOEM) and NOAA (National Ocean and Atmospheric Administration). 2017. Marine Cadastre National Viewer v3.0. http://marinecadastre.gov/viewers/ [click on "National Viewer v3.0"]. Accessed June 5, 2017.
- Cape Liberty Cruise Port. 2017. Schedule Calendar. http://www.cruiseliberty.com/cruise_info.html. Accessed June 5, 2017.
- Coastal Research and Education Society of Long Island, Inc. (CRESLI). 2017. Phone call regarding data on Pelagic Bird Watching Trips with J. Balisteri, Ecology and Environment, Inc. on August 25, 2017.
- Degraer, S., Brabant, R., Rumes, B., Vigin, L. 2016. Environmental impacts of offshore wind farms in the Belgian part of the North Sea: Environmental impact monitoring reloaded. Royal Belgian Institute of Natural Sciences, OD Natural Environment, Marine Ecology and Management Section.
- Hattam, C., Hooper, T. and Papathanasopoulou, E. 2015. Understanding the Impacts of Offshore Wind Farms on Well-Being. The Crown Estate.
- ICF Incorporated, L.L.C. 2012. Atlantic Region Wind Energy Development: Recreation and Tourism Economic Baseline Development. U.S. Dept. of the Interior, Bureau of Ocean Energy Management, Office of Renewable Energy Programs, Herndon, VA. OCS Study. BOEM 2012-085.
- Lin, Jonathan. 2017. "Record number of passengers visited Bayonne cruise port in 2016, P.A. says." The Jersey Journal. Published January 12, 2017. http://www.nj.com/hudson/index.ssf/2017/01/record_number_of_passengers_visited_bayonne_cruise.html. Accessed June 18, 2017.
- Mid-Atlantic Regional Council on the Ocean (MARCO) n.d. http://portal.midatlanticocean.org/visualize/#x=-116.87&y=17.03&z=9&logo=tr ue&controls=true&basemap=Ocean&tab=data&legends=false&layers=true. Accessed June 18, 2017.
- Minerals Management Service (MMS). 2007. Programmatic Environmental Impact Statement for Alternative Energy Development and Production and Alternate Use of Facilities on the Outer Continental Shelf. Final Environmental Impact Statement. October 2007.

. 2009. Cape Wind Energy Project. Final Environmental Impact Statement. OCS Publication No. 2008-040.

- Monmouth University (Urban Coast Institute), University of Massachusetts Boston Center for Survey Research, The Nature Conservancy, and Point 97. 2014. Mid-Atlantic Boater Survey–Intensity of Boating Routes. http://portal.midatlanticocean.org/static/ data_manager/metadata/html/RecBoaterSurvey_Routes_Intensity_metadata.html. Accessed June 9, 2017.
- Monmouth University. 2016. The Mid-Atlantic Recreational Boater Survey. Urban Coast Institute. https://www.monmouth.edu/ uploadedFiles/Content/University/about-monmouth/centers-of-distinction/urban-coast-institute/activities-and-reports/ recreational_boaters.pdf.
- National Oceanic and Atmospheric Administration (NOAA). 2015. 2013 Pleasure Craft and Sailing Vessel Density. Metadata. Prepared by Office for Coastal Management. Published December 9, 2015. https://coast.noaa.gov/dataservices/ Metadata/TransformMetadata?u=https://coast.noaa.gov/data/Documents/Metadata/harvest/MarineCadastre/ VesselDensityPleasureCraftSailing2013.xml&f=html. Accessed June 15, 2017.
- New York State Department of State (NYSDOS). 2017. State Coastal Policies. June 2017. https://www.dos.ny.gov/opd/programs/pdfs/ CoastalPolicies.pdf.

____. 2013. Offshore Atlantic Ocean Study. July 2013. https://docs.dos.ny.gov/communitieswaterfronts/ocean_docs/NYSDOS_ Offshore_Atlantic_Ocean_Study.pdf.

_____. 2014. Wildlife Viewing Areas – NY, Atlantic Ocean (Recreational_WildlifeView_NYSDOS) [metadata]. Prepared by Jeffrey Herter, Office of Planning and Development. Published March 7, 2014. http://opdgig.dos.ny.gov/geoportal/catalog/search/ resource/detailsnoheader.page?uuid={7F8DCFCD-9B46-4358-A95C-31B2F21FEAC8}. Accessed June 18, 2017.

NYCruise. 2017. NYCruise 2017 Schedule. https://www.nycruise.com/schedule. Accessed June 5, 2017.

Point97, Surfrider Foundation, and SeaPlan. 2015. Characterization of Coastal and Marine Recreational Activity in the U.S. Northeast. Developed for the Northeast Regional Planning Body. October 2015.

- Port Authority of New York and New Jersey (PANYNJ). 2017. Cruise Terminals. https://www.panynj.gov/port/cruise-terminals.html. Accessed June 18, 2017.
- Project Management Support Services (PMSS). 2005. Greater Gabbard Offshore Wind Farm Environmental Statement. Developed by AirTricity and Fluor. October 2005.
- Rhode Island Coastal Resources Management Council (RI CRMC). 2010. Rhode Island Ocean Special Area Management Plan. Prepared by the University of Rhode Island Coastal Resources Center/Rhode Island Sea Grant College Program. Adopted October 19, 2010. http://seagrant.gso.uri.edu/oceansamp/documents.html. Accessed June 14, 2017.
- Rhode Island Sea Grant. 2017. New URI Study to Look at Impacts of Block Island Wind Farm on Recreation & Tourism. University of Rhode Island. Accessed on September 18, 2017. Accessed at http://seagrant.gso.uri.edu/new-uri-study-look-impacts-block-island-wind-farm-recreation-tourism/
- RWE Innogy. 2014. Triton Offshore Wind Farm Electrical System Environmental Impact Assessment Scoping Report. https:// infrastructure.planninginspectorate.gov.uk/wp-content/ipc/uploads/projects/EN020019/EN020019-000186-The%20 Applicants%20Scoping%20Report_Triton%20Knoll%20Electrical%20Connection.pdf.
- SeaPlan. 2013a. 2012 Northeast Recreational Boater Survey: A Socioeconomic and Spatial Characterization of Recreational Boating in Coastal and Ocean Waters of the Northeast United States. Technical Report. December 2013. Boston, Mass. Document 121.13.10, p.105. https://www.openchannels.org/sites/default/files/literature/2012%20Northeast%20Recreational%20Boater%20Survey.pdf. Accessed June 13, 2017.

. 2013b. Northeast Recreational Boater Route Density [metadata]. Northeast United States. March 20, 2013. http://www. northeastoceandata.org/files/metadata/Themes/Recreation/RecreationalBoaterRouteDensity.pdf. Accessed on June 5, 2017.

See Life Paulagics. 2017. "Trips" available at: http://paulagics.com/trips. Accessed on September 13, 2017.

- Shmookler, R. 2015. North Atlantic Passenger AIS Vessel Density 2013 Northeastern U.S. Prepared by Rachel Shmookler, RPS Applied Science Associates (RPS ASA) for Northeast Regional Ocean Council (NROC), Northeast Ocean Data.
- Surfrider Foundation, Point 97, The Nature Conservancy, and Monmouth University Urban Coast Institute. 2014. U.S. Mid-Atlantic Coastal and Ocean Recreation Study. Prepared July 2014 in collaboration with the Mid-Atlantic Regional Council on the Ocean (MARCO).
- Tetra Tech, Inc. (Tetra Tech). 2012. Block Island Wind Farm and Block Island Transmission System Environmental Report/Construction and Operations Plan. September 2012. http://dwwind.com/wp-content/uploads/2014/07/Environmental-Report.pdf.
- U.S. Army Corps of Engineers (USACE). 2014. Deepwater Wind Block Island Environmental Assessment and XXX. September 17, 2014. http://www.nae.usace.army.mil/Portals/74/docs/Topics/DeepwaterWind/EA17Sep2014.pdf. Accessed June 7, 2017.
- USCG Navigation Center. 2017. AIS Requirements. Accessed June 5, 2017from: http://www.navcen.uscg. gov/?pageName=AISRequirementsRev. Last updated April 27, 2017.

SHIPPING AND NAVIGATION

- Abercrombie, B. and K. Chytalo. 2016. New York Ocean Action Plan 2017-2027. New York State Department of Environmental Conservation. http://www.wcny.org/wp-content/uploads/nyoceanactionplan.pdf.
- AlS Data: AlS data made available from MarineCadastre.gov, Bureau of Ocean Energy Management, and National Oceanic and Atmospheric Administration. 2013. marinecadastre.gov
- Athanasia, A. & A. B. Genachte. 2013. Deep Offshore and New Foundation Concepts. Energy Procedia 35:198-209.
- Department of Energy and Climate Change (DECC). 2011. UK Offshore Energy: Strategic Environmental Assessment.
- BMT Cordah. 2003. Offshore Wind Energy Generation: Phase 1 Proposals and Environmental Report. Cordah/ DTI.009.04.01.06/2003.
- BOEM. 2015. Tutorial: How to Build Vessel Density Maps with AIS https://marinecadastre.gov/ais/AIS%20Documents/Tutorial_How_ to_Build_Vessel_Density_Maps_with_AIS_OCM508.pdf
 - . 2016a. Tutorial: How to Build Vessel Density Maps with AIS. MarineCadastre.gov https://marinecadastre.gov/ais/AIS%20 Documents/Tutorial_How_to_Build_Vessel_Density_Maps_with_AIS_OCM508.pdf
 - _____. 2016b. Commercial Wind Lease Issuance and Site Assessment Activities on the Atlantic Outer Continental Shelf Offshore New York. Environmental Assessment. OCS EIS/EA. BOEM 2016-042.

- Copping, A., S. Breithaupt, S. Whiting, M. Grear, J. Tagestad and G. Shelton. 2013. "Risk Assessment for Marine Vessel Traffic and Wind Energy Development in the Atlantic." PNNL 23453.
 - _____. 2015. Likelihood of a marine vessel accident from wind energy development in the Atlantic. Wind Energy Research article. John Wiley & Sons.
- DNV-GL. 2015. Summary report on North Sea regulation and standards: Review of maritime and offshore regulations and standards for offshore wind. ISMV3FB-12.
- Field, P. 2015. Northeast Regional Ocean Planning White Paper Update: Overview of the Maritime Commerce Sector in the Northeastern United States: Summary of 2015 Engagement of the Ports and Shipping Community.
- Hu, B., X. Jiang, E. Souza, R. Pelot and S. Matwin. 2016. "Identifying Fishing Activities from AIS Data with Conditional Random Fields." 8: 47-52.
- IMO. 2015. Ships' routing. http://www.imo.org/en/OurWork/safety/navigation/pages/shipsrouteing.aspx
- Kirkpatrick, A.J., S. Benjamin, G.S. DePiper, T. Murphy, S. Steinback, and C. Demarest. 2017. SocioEconomic Impact of Outer Continental Shelf Wind Energy Development on Fisheries in the U.S. Atlantic. Volume I—Report Narrative. U.S Dept. of the Interior, Bureau of Ocean Energy Management, Atlantic OCS Region, Washington, D.C. OCS Study BOEM 2017-012. 150 pp.
- Kite-Powell, H. 2013. NROC White Paper: Overview of the Maritime Commerce Sector in the Northeastern United States.
- Marico Marine. 2007. Investigation of Technical and Operational Effects on Marine Radar Close to Kentish Flats Offshore Wind Farm. British Wind Energy Association.
- Marine Traffic. (2017). What is the significance of the AIS Shiptype number? https://help.marinetraffic.com/hc/en-us/ articles/205579997-What-is-the-significance-of-the-AIS-Shiptype-number-. Accessed July 2017.
- Maritime and Coast Guard Agency (MCA) & QinetiQ. 2004. Results of the electromagnetic investigations and assessments of marine radar, communications and positioning systems undertaken at the North Hoyle wind farm y QinetiQ and the Maritime and Coast Guard Agency: MNA 53/10/336.
- MCA. 2013. Methodology for Assessing the Marine Navigational Safety & Emergency Response Risks of Offshore Renewable Energy Installations (OREI). Guidance notes for industry.
- MCA MGN 543. 2016. Safety of Navigation: Offshore Renewable Energy Installations (OREIs) Guidance on UK Navigational Practice, Safety and Emergency Response.
- Nautical Institute. 2013. The Shipping Industry and Marine Spatial Planning A professional approach.
- Natale, F., M. Gibin, A. Alessandrini, M. Vespe and A. Paulrud. 2015. "Mapping Fishing Effort through AIS Data." PLoS One 10(6): e0130746. New jersey (access July 2016). Largest container ship to ever call on Port of N.Y. and N.J. arrives in Bayonne http:// www.nj.com/hudson/index.ssf/2016/07/largest_container_ship_to_ever_call_on_port_of_ny.ht.
- New York State Area for Consideration of Locating Potential New Zones: Derived from Offshore Wind Energy Planning map produced by New York State Department of State (Feb 2017).
- New York State Energy Research and Development Authority. 2017. "Marine Mammals and Sea Turtle Study," NYSERDA Report Number xx-yy. Prepared by Ecology & Environment, Inc. [Insert link to NYSERDA website when final].
- NOAA. National Geophysical Data Center. Bathymetry.
 - _____. Shipping Lanes: NOAA Office of Coast Survey.
- Port Authority of New York and New Jersey. 2016. Trade Statistics. https://www.panynj.gov/port/trade-stats.html
- Rawson, A. and Rogers., E. 2015. Assessing the impacts to vessel traffic from offshore wind farms in the Thames Estuary. Scientific Journals of the Maritime University of Szczecin.
- SteamShip Mutual. 2015. Navigation In The Vicinity of Offshore Renewable Energy Installations: RA 02. www.steamshipmutual.com/ Risk-Alerts/RA02NavigationOREI.pdf
- The Crown Estate. 2012. Strategic assessment of impacts on navigation of shipping and related effects on other marine activities arising from the development of Offshore Wind Farms in the UK REZ.
- The Federal Republic of Germany. n.d. Spatial Plan for the German Exclusive Economic Zone in the Baltic Sea.
- Toke, D. 2010. The UK offshore wind power programme: A sea-change in UK energy policy? Energy Policy. 39(2). pp. 526–534.
- USCG. 2017. AIS requirements: https://www.navcen.uscg.gov/?pageName=AISRequirementsRev

_____. 2016. Atlantic Coast Port Access Route Study (ACPARS) https://www.federalregister.gov/documents/2017/04/05/2017-06738/ port-access-route-study-the-atlantic-coast-from-maine-to-florida#p-14.

U.S. National Transport Safety Board. 2017. Accident Reports. https://www.ntsb.gov/investigations/AccidentReports/Pages/ AccidentReports.aspx. Accessed July 2017.

Waters, J. K., R. H. Mayer and D. L. Kriebel (2000). Shipping Trends Analysis. U.S. Army Corps of Engineers.

Wikipedia. 2017. List of longest ships. Accessed from July 2017. https://en.wikipedia.org/wiki/List_of_longest_ships

NYSERDA, a public benefit corporation, offers objective information and analysis, innovative programs, technical expertise, and support to help New Yorkers increase energy efficiency, save money, use renewable energy, and reduce reliance on fossil fuels. NYSERDA professionals work to protect the environment and create clean-energy jobs. NYSERDA has been developing partnerships to advance innovative energy solutions in New York State since 1975.

To learn more about NYSERDA's programs and funding opportunities, visit nyserda.ny.gov or follow us on Twitter, Facebook, YouTube, or Instagram.

New York State Energy Research and Development Authority

17 Columbia Circle Albany, NY 12203-6399 toll free: 866-NYSERDA local: 518-862-1090 fax: 518-862-1091

info@nyserda.ny.gov nyserda.ny.gov



State of New York Andrew M. Cuomo, Governor